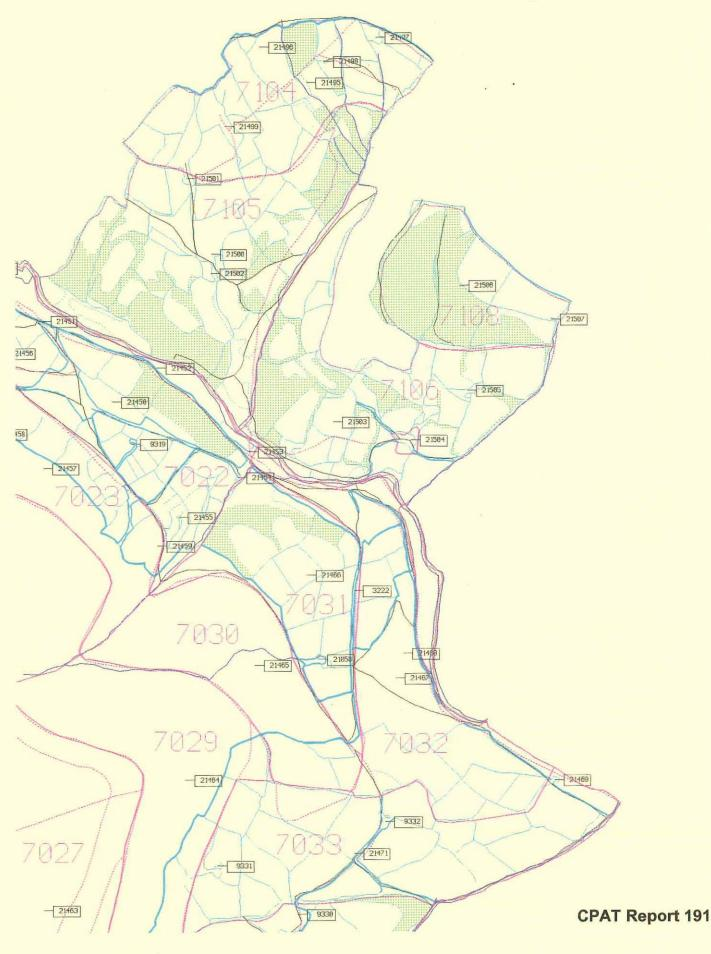
The Clwyd-Powys Archaeological Trust

Forest Enterprise Archaeological Survey 1996



Forest Enterprise Archaeological Survey 1996

David Thomas and Caroline Earwood July 1996

Report prepared for Forest Enterprise (Wales)

CPAT Report 191

Clwyd-Powys Archaeological Trust 7a Church Street, Welshpool, Powys, SY21 7DL Tel: 01938 553670 Fax: 01938 552179 © CPAT 1996

CPAT Report Record

Report and status

	PRISE ARCHA			1996
CPAT Project Name Full	CST GNICKPRUSE	PILOT ARCHAD	-dourn !	URLY
CPAT Project No	654	CPAT Report No	191	
Confidential (yes/no)		draft/final		

Internal control

	name	signature	date
prepared by	DAVIDTITIONAS	David Mong	30/7/96
	CAROLING EARLOOD	· Carolini Jas	10/2/20/2/
checked by	CATESLINE GARLOO	Produis Par	UNE 347/96
approved by	R. J SILVESTER.	R. 6. 5125	30-07-96

Revisions

no	date	made by	checked by	approved by

Internal memo

	20	and the state of t	IN SWEET STREET
~		22	

The Clwyd-Powys Archaeological Trust 7a Church Street Welshpool Powys SY21 7DL tel (01938) 553670, fax 552179 © CPAT

Contents

Section 1	Introduction
Section 2	Sources and methods
Section 3	The archaeology in the forest - its general condition and conservation problems
Section 4	Archaeological Site Categories
Section 5	Management Guidelines for Archaeological Site Types
Section 6	Recommendations for further work
Section 7	Explanatory notes on the gazetteer and maps
Section 8	Forest descriptions, gazetteer and maps

Section 1

Introduction

The archaeological survey covers land managed by Forest Enterprise within the northern part of the South-East District and the southern part of Newtown District ie. the southern half of the county of Powys (map 1). It was commissioned by Forest Enterprise Regional Office (Wales) in 1996 in response to a proposal submitted by the Clwyd-Powys Archaeological Trust (CPAT) in 1995. The survey was envisaged as a pilot project to test the most appropriate methods for the collection of archaeological data on Forest Enterprise land in Wales and the provision of management advice.

Analysis of the sites and monuments record for Clwyd and Powys indicated that there was a serious deficiency in archaeological knowedge within the forest areas. This is a legacy of extensive tree planting in the post-war period before the creation of the sites and monuments records whilst there was little systematic archaeological survey. A similar situation exists throughout Wales. Large scale, mechanised harvesting of such forests is making the provision of adequate archaeological management advice essential. Lack of sound archaeological data considerably hampers the ability of CPAT, and other archaeological curators within Wales, to offer this advice.

The survey, which commenced in March 1996 and was completed by the end July 1996, was carried out by the curatorial section of CPAT.

The principal objectives of the project were as follows:-

- 1. To establish what archaeological sites lie on land managed by Forest Enterprise.
- To map the distribution of archaeological sites, to make an initial record of their nature, condition, landscape context and date.
- 3. To advise on the management of archaeological sites.
- To make recommendations for further in-depth archaeological investigations.
- 5. To make recommendations for measured survey of selected sites.
- 6. To advise on the presentation of archaeological sites to the public.

The following sources have been used:-

- 1. The regional sites and monuments record for Powys.
- 2. Aerial photographs from the collections of CPAT and Forest Enterprise.
- 3. 1st and 2nd edition OS 6" maps.
- 4. Tithe maps.
- 5. Forest Enterprise constraints maps.
- 6. Verbal and written information from Forest Enterprise staff.
- 7. Information derived from site visits by CPAT.

Section 1: Introduction

Introduction

The archaeological survey was commissioned by Forest Enterprise Regional Office (Wales) in 1996 in response to a proposal submitted by the Clwyd-Powys Archaeological Trust (CPAT) in 1995. The survey was envisaged as a pilot project to test the most appropriate methods for the collection of archaeological data on Forest Enterprise land in Wales and the provision of management advice.

Analysis of CPAT's regional Sites and Monuments Record (SMR) for Clwyd and Powys indicated that there was a serious deficiency in archaeological knowledge within the forest areas. This is a legacy of extensive tree planting in the post-war period before the creation of regional sites and monuments records and before systematic archaeological survey. A similar situation exists throughout Wales. Large-scale mechanised forestry methods are making the provision of archaeological advice essential for good management. Lack of sound archaeological data considerably hampers the ability of CPAT and other archaeological curators within Wales, to offer this advice.

The project, which commenced in March 1995 and was completed by the end of July 1996, covered six forest areas, namely Coed Sarnau and Radnor in the Newtown forest district and Taf Fechan, Talybont, Mynydd Du, and Hay in the South East forest district, an area of approximately 7500 hectares. It did not examine those areas which have recently been sold off, or which are about to be sold. The work, which was undertaken by the Curatorial Section of CPAT, was entirely funded by Forest Enterprise.

The principal objectives of the project were as follows:-

- To identify and map, primarily by desk-top survey, sites and areas of archaeological interest which lie on land managed by Forest Enterprise.
- To make an initial record of their nature, condition, landscape context and date.
- · To advise on the management of archaeological sites.
- To make recommendations for archaeological survey and other appropriate investigations.
- · To advise on the presentation of archaeological sites to the public.

The project has added some 615 'new' archaeological sites to 152 already known to exist in the survey areas at its outset. The sites newly identified include some of national importance as well as around 200 house or structure sites, including industrial sites, and a large number of field boundaries and trackways, many of which form extensive landscapes. The project has also identified aspects of the historic environment such as areas of former ancient woodland, wetlands, rough pasture and agricultural land. The features have important implications not only for archaeology but also for other aspects of conservation. 256 records were created to record the 'archaeological characteristics' of each forestry compartment studied, and while these are not strictly archaeological sites they are an important element of the overall record and form part of statistics quoted above.

Survival of archaeology in the forest has generally been good as the initial forest planting has caused less damage than expected. It has effectively fossilised some aspects of the landscape. Modern forestry practice, however, has the potential to cause greater damage and for this reason detailed management advice has been suggested to ensure the continued survival of archaeology in the forest.

Forest Enterprise Archaeological Survey 1996 Clwyd-Powys Archaeological Trust

In summary, the pilot project has achieved:-

- the creation of a digitally stored map base, for use by Forest Enterprise, depicting elements
 of the historic landscape existing before afforestation, and consequentially surviving, at least
 in part within the present forest.
- the creation of a database, of archaeological data, recording sites known to lie within those forests, to be used, by Forest Enterprise, in conjunction with the digital mapbase
- the formulation of general management prescriptions for archaeological sites recorded in the survey area
- the evaluation of the recorded sites and their allocation to a specific management category
- the formulation of broad management guidelines for types of site commonly found in forestry
- the production of a series of written reports discussing the archaeology of each forest studied, together with a set of maps showing the Forest Enterprise stock data, the preafforestation landscape (derived from the digital map base) and the overlain archaeological data (shown as data active points on a digital map), and a full gazetteer of those archaeological sites recorded during the survey (derived from the database)
- the production of recommendations for the further investigation, survey and promotion of archaeological sites in line with the project's initial objectives
- the production of recommendations for certain sites to be scheduled as ancient monuments under the Ancient Monuments and Archaeological Areas Act of 1979

Section 2: Sources and methods

Sources

The regional Sites and Monuments Record for Powys.

The starting point for the survey was a review of the known sites in the SMR maintained by CPAT. This identified 152 sites which lay within or close to the boundary of Forest Enterprise managed land. They fell into a number of broad categories. Firstly those identified in the early part of this century, before the advent of widespread forestry planting, which include substantial monuments such as Iron Age hillforts, prehistoric burial mounds, and Dark Age and medieval earthworks, some of which are now scheduled ancient monuments. Secondly a number of findspots, generally of prehistoric flintwork and metalwork which are often poorly located. Thirdly a number of sites which were located using recent editions of Ordnance Survey (OS) maps, such as quarries and abandoned house sites. Fourthly sites described as 'enclosures' and 'circles' identified by the Ordnance Survey from RAF vertical aerial photographs.

Verbal and written accounts by Forest Enterprise staff.

Since initial planting very little archaeological fieldwork has been carried out in Welsh forestry. However, most forests are well known to Forest Enterprise staff and a great deal of information was provided by those who knew the ground the best. As a consequence several meetings were held with the tariffing and marking gangs as well as Forest Officers and Rangers, to discuss potential archaeological sites, which proved invaluable for determining site location and condition. In addition all field visits were made in the company of one or more members of Forest Enterprise.

Early editions of the OS maps.

A large proportion of the sites identified, many by Forest Enterprise staff, were abandoned houses, field boundaries, and abandoned routeways which were likely to be shown and accurately located on the early editions of the OS maps and it was decided to use these maps as the basis for locating sites within the forest. The 2nd edition of the OS 6" series, dating to between 1903 and 1905 in the study area, was used as the main source, as it records the location of late nineteenth-century sites such as conifer shelter belts and plantations enclosed by substantial earthworks which were common in the study area. It was felt that the 1st edition OS series of the 1870s was too early to capture significant late nineteenth-century landuse change within the study area, while at the same time depicting no more 'archaeological' detail than the 2nd edition. Cross checks were made on the digitised map base (see below) to test the accuracy of recording from both 6" and 25" maps which determined that, for the purposes of this survey, a significant loss of accuracy or site recognition was not incurred by using the 6" maps.

The chosen maps were digitised and corrected to modern OS co-ordinates, which enabled accurate site location. Data relating to the historic environment, as it was between 1903 and 1905, include areas of deciduous woodland, wetlands, rough and improved grazing in addition to archaeological sites.

Tithe Maps

The tithe maps, dating to the late 1830s and 1840s, were compared to the digitised versions of the 2nd edition OS maps. A number of house sites not shown on the later maps were recorded in this way, and others which were not named on the later maps were named on the tithe. Where the tithe map was digitised and rectified to modern OS grid co-ordinates, for the tithe map of Llanwenarth Citra parish showing the Graig settlement in Mynydd Du for example, this showed a high level of relative accuracy.

Forest Enterprise constraints maps and forest design plans.

These were consulted to highlight sites known within Forest Enterprise, but not recorded in the regional SMR. Important archaeological sites such as the Bryn-oer tramway in Talybont and several former house sites were identified in this way.

Aerial photographs.

Three collections of aerial photographs were consulted, namely the Royal Commission on Ancient and Historical Monuments in Wales (RCAHMW) collection of early post-war RAF vertical photographs which shows many areas before forestry planting, the CPAT oblique collection which generally shows specific previously known sites, and Forest Enterprise's own collection of recent verticals. The photographs showed less than expected, partly because much of the land in the studied areas was hillslope land, where the gradient makes it difficult to see all but larger linear features, and partly because the scale of the verticals was too small to be able to confidently identify sites. In other Forest Enterprise managed areas there may be a greater return from aerial photographic sources.

Field visits

The maps produced from the digitising were used as the basis for the field visits. About twenty percent of the sites were visited. Systematic coverage of areas of forestry using established field walking techniques was not carried out as it is not suitable for planted areas where visibility and movement is restricted. All site visits were made in the company of Forest Enterprise staff.

Methodology

The map base

All the archaeological data from the above sources was mapped using the second edition of the OS 6" map as a base and rectified to the correct OS grid co-ordinates. Forest Enterprise stock map data were also digitised so that the two could be viewed together. The maps were digitised and rectified using Autocad 12 and then imported in to FastCAD for editing and overlaying. The maps were also read into FastMAP 2.3, a GIS system, to facilitate the creation of a database of archaeological records using Foxpro 2.6.

Data handling and storage

Discussions are in progress with Forest Enterprise to establish the best method of integrating this data into the computerised system currently being put in place in Wales. In the interim it is envisaged that the archaeological data will be used from the printed gazetteers and maps which form part of this report. Additional loose-leaf maps have been supplied to facilitate photocopying during this period. Once a full mapping and database system is in place Forest Enterprise should be able to print extracts from the maps as and when required. An agreed system of updating of the data by Forest Enterprise and CPAT must be put in place.

Data derived from the survey has been incorporated within CPAT's SMR for Powys and will thereafter be managed as a part of that database system. The use of data in that system is governed by The Welsh Archaeological Trusts' Access and Charging Policy and the Extended National Database (END) agreement signed with RCAHMW, and will normally therefore be accessible to the public. Any conditions to control its release to third parties must be agreed between Forest Enterprise and CPAT.

Effectiveness of the methodology

The majority of the maps, printed from the digitised map base, used in the field proved to be accurate to within 5m generally, and nowhere was there a discrepancy of more than 15m. These maps (comprising Forest Enterprise stock map data, early OS maps data, and archaeological data points) were very effective for finding sites, even in heavily forested areas and therefore solved one of the greatest problems for archaeologists working in the forest environment, namely site location.

The methodology was best at identifying structural and landscape features such as former houses, farmhouses and field systems from the maps. Where these were visited many survived in good condition. Few new earthwork or small prehistoric structures such as cairns were identified during the

survey as these were not shown on the maps and were difficult to locate from aerial photography. Such sites will only be recognised by detailed field walking which was outside the scope of this study. Areas where particular types of sites may potentially be located can however be identified. Prehistoric cairns and standing stones for example may survive on ridge tops while charcoal burning mounds are likely to be located in areas of deciduous or mixed woodland. It is necessary that a reporting and management system is put in place so that any such sites identified by Forest Enterprise staff or contractors during the course of normal working can be incorporated into the SMR and management advice provided. The archaeological record for Forest Enterprise must be dynamic: the data captured during this survey does not represent the full archaeological record.

The methodology also enabled the pre-forestry historic environment to be recorded. This has important implications not only for archaeological study but also for other aspects of conservation work as areas of ancient woodland, wetlands and rough and improved pasture have been identified.

Section 3: The archaeology in the forest - its general condition and conservation problems

A sample of sites (c.34%, excluding compartments) has been visited during the survey to establish the general level of survival of sites within the forest. From the collected survey data, the general condition of the sites is described below according to their type, along with any conservation problem affecting that type of site. The sites have been broadly grouped by site type for convenience.

Structures and buildings

This group includes cairns, standing stones, house sites, agricultural buildings and industrial structures, and miscellaneous structures such as bridges and roads.

Substantial structures such as former houses, agricultural buildings and limekilns generally survive in good condition in the forest, although the level of survival varies. Some house sites are still occupied, but most survive as ruins, some substantial and some low. Very few of the sites which were visited left no indication whatsoever of their position, and therefore most can be assumed to require some form of management. However, many such sites lie close to streams might easily be incorporated into riparian zones which would provide a stable and managed environment. The retention of broad-leaved trees and hedgerows would also enhance the ecological diversity of the zone.

Many of the former house sites already form important conservation areas. The walls themselves provide excellent nesting sites for small birds and habitats for lichens, mosses and other plants. They often lie near streams and are associated with large broad-leaved trees, commonly sycamore and ash. The house site at Jack's Green Farm (PRN 21307) in Radnor has approximately 17 different types of tree associated with it, including sweet chestnut, laurel, yew, sycamore, holly, lime, sallow, beech, hawthorn, ash, rowan and crab apple. Smaller cultivated shrubs such as gooseberry and domestic apple are also found at sites.

In general, structures appear to be better preserved in unfelled areas of the first planting. The more substantial sites were not planted because they were easily recognisable, and perhaps unsuitable for tree growth, or simply because they were more difficult to plough or plant over. Some were retained as wet weather shelters. Smaller structures such as sheepfolds which are less readily recognisable have fared less well, mainly because they were more vulnerable to ploughing during preparation of the ground for planting.

Some damage to larger structures has inevitably occurred during clear fell operation and replanting because of the heavy harvesting and scarifying machinery now used. Sites may, however, appear less well preserved because they are more difficult to see under brash, or in thick new growth. Other sites, particularly smaller sites, have been destroyed by Forest Enterprise roads.

Substantial damage has been caused by the deliberate demolition of houses which occurred largely on sites abandoned shortly before acquisition for forestry. This is not now a common practice, unless for safety reasons, but may still occur and should be avoided if possible. Another cause of damage is the deliberate removal of stone. Some has been sold during the life of the forest, while some has been stolen, as at Blaen Callen (PRN 21229) in Taf Fechan, and while neither is considered a widespread practice it should be actively discouraged. Damage is also caused by the roots of trees growing on or through the walls which disturbs the fabric of the wall. Greater damage is caused if the tree falls. Where trees have been planted too close to the structures they are vulnerable to damage from windthrown trees or during felling.

Structures such as cairns and standing stones are more vulnerable to root damage and impact from falling trees. This has generally been recognised and the known sites are marked.

A number of sites, particularly boundary markers and cairns, lie on the legal boundary of Forest Enterprise land. These marked ancient boundaries which have also defined the Forest Enterprise boundary. Often the Forest Enterprise fence lies inside the legal boundary, leaving these sites in a 'no-mans land' and vulnerable to animal disturbance in overgrazed areas, and to erosion by walker, mountain bike and, increasingly, four-wheel drive vehicles. In certain cases, such as the cairn (PRN 5721) at Disgwilfa on the edge of Radnor Forest, this erosion (here caused by the overuse of an established trackway by vehicles) has reached crisis point.

Earthworks

This group comprises sites which survive as discrete earthworks, including sites such as pillow mounds, house platforms, charcoal burning platforms and earthwork enclosures. Larger landscape features such as ditches, dykes, banks or leats are discussed separately.

Such sites are undoubtedly the most under-represented in the survey. This is because they are not normally shown on maps and many are only recognisable on aerial photographs in favourable conditions. Some house platform sites have been recognised because they are shown as structures on the 1905 OS map but as many have not been visited it is difficult to say what proportion survive as purely earthwork sites.

Some of the sites known prior to the survey have survived in good condition, even where their location or significance was not known. An example is the pillow mounds in Dyffryn Crawnon (PRN 2380), where the mounds had been planted over in the 1960s, but most of the trees on top of the mounds had failed, presumably because the mounds were less favourable for tree growth. They were first identified by the RCAHMW in the 1950s, but were described by the OS in 1976 as being destroyed by afforestation. Their location was known to Forest Enterprise workers who knew the site as the Giant's Graves.

A single charcoal burning platform (PRN 21784) was located in Talybont but there are undoubtedly many more surviving. They are flat platforms approximately 6-8m across, often cut into a steep hillside and surrounded by charcoal spreads. They are found in or close to former areas of woodland, often in association with old coppice stools.

Earthwork sites, particularly smaller ones, are the most vulnerable to damage because they are often not easily recognisable and can be destroyed by ploughing, scarifying or road construction. They can also be obscured by dense planting.

Landscape features

Landscape features of archaeological interest include linear sites like field banks, boundary dykes, trackways, leats etc.

There is an extremely large number of boundary banks, field walls, ditches, hedgerows, and lanes surviving in the forest. Many of the banks and ditches remain as earthworks, while field walls often survive intact. The former lanes and trackways can be deeply sunken and survive well, and many are still in occasional use.

Landscape features often have important conservation associations. A large number survive as hedgerows with surviving broad-leaved trees and other species which can provide important habitats within the conifer crop. Many sunken lanes are lined with broad-leaves and may also be open areas of grass which can be used by animals as routeways through the forest.

Some features were destroyed by ploughing during ground preparation before the first planting, and others have been damaged further during subsequent felling and replanting. Hedgerow species have often suffered from excessive shading. Where large broad-leaved trees remain on the features they have often been avoided during harvesting, but they have then been vulnerable to windblow after the removal of the surrounding conifer crop. Where trees have been blown over they can lift large root plates which causes considerable damage to the site. Where former trackways have been used as Forest Enterprise routeways, particularly as main roads, they can suffer damage. Sometimes the adoption of a trackway as a forest ride has beneficial effects as the routes are kept open and maintained, although these rides are often abandoned after felling.

However, former trackways or green lanes can be damaged by uncontrolled use by vehicles such as mountain bikes, motorcycles, and more particularly four-wheel drive vehicles. Overuse can cause

deep rutting and the disturbance of the defining earthworks or hedgerows and potential wildlife corridors.

As with other categories of site noted above those features which lie on or close to the Forest Enterprise legal boundary, but lie outside the fenced area of forestry, cause concern. Many important landscape features, for example those which mark the former boundary between common and enclosed land, or a former parish boundary often also define the Forest Enterprise legal boundary and therefore the problem is particularly acute.

The patterns created by these features give the landscape its particular character and can be particularly important from a conservation point of view because of the habitats they provide. Elements of the landscape such as hedged or banked trackways or the former boundaries between rough and common land are of greater archaeological importance because they form the basic structure of the landscape and these should be given a greater level of protection.

Features of the historic environment

This group comprises less definable features of the historic landscape which have archaeological implications, and includes wetland sites, areas of ancient woodland and early conifer plantations. Such features have important implications for all aspects of conservation, and their management needs to take account of many different conservation interests.

Less obviously definable features of the historic landscape have often been unrecognised as being of archaeological importance, and consequently have fared less well, unless they have been protected for some other environmental reason, such as ancient woodland or wetland management.

Many boggy areas or former ponds have been planted over. This has had the effect of drying out the features, which has a detrimental effect on deposits that may have important potential for environmental research into preserved organic remains such as pollen and plant macrofossils.

Areas of former woodland have seldom been recognised as sites of archaeological potential. Coppice stools and pollarded trees were in many cases uprooted during ground preparation before initial planting, and those which do survive, as in Talybont compartment 6038 suffer from neglect and excessive shade.

Large areas of former deciduous woodland, much of which was ancient or semi-ancient woodland has been replanted with conifers. In many of the woods this was a process which had begun by 1905.

Findspots

This group comprises the sites of both isolated finds and those of larger finds scatters.

Findspots leave no trace on the ground, although more artefacts may be found at the same spots in the future. The presence of finds, particularly where there are significant concentrations, indicates the former presence of human activity and could mark the location of buried features. For example concentrations of worked flint tools may well indicate a proximity to prehistoric settlement.

Because such sites seldom leave a visible trace above ground (indeed some finds may quite literally be lying on the modern ground surface), it is difficult to identify either conservation problems or management solutions.

Poorly located and 'dubious' sites

This type includes poorly recorded sites such as those often taken from antiquarian references, and sites which although once identified as of archaeological significance are now seen to be illusory.

Many of these sites are not located and therefore cannot be visited and assessed. Those whose antiquity has been discounted in modern times, can probably be safely ignored for management purposes, and therefore present no conservation problems. However, those sites that are 'lost' may

be highly archaeologically significant and may in due course 're-emerge' to require appropriate management.

Section 4: Archaeological Site Categories

For the purposes of management, the sites recorded in this survey have been divided into a number of categories (A to E). The broad divisions between these categories have been drawn on archaeological grounds, but each is tailored towards specific management aims. Each category is described archaeologically, lists management objectives and gives a management prescription.

Using these categories, an evaluation of each site recorded during the survey has been attempted and sites labelled accordingly. This evaluation process has only been fully successful where, (a) existing records gave full and up to date details of the site's form and present state of preservation, such as those already in the SMR or those with detailed records made by third parties such as the RCAHMW, or (b) where a visit has been possible as part of this survey. Of the 767 sites recorded by the survey, 300 have been fully evaluated (128 from existing data and 172 from field visits during the survey). Discounting the 256 records used to described the archaeological characteristics of each stock compartment this leaves 211 that have not yet been evaluated, and these sites are marked '**Not evaluated**' in the accompanying database and gazetteer. The categorisation of sites should be an ongoing process requiring site identification and recording by Forest Enterprise in conjunction with the appropriate archaeological body. Categories are not immutable and where new information becomes available review may be considered, this may be most common for sites in category E.

Where sites require immediate remedial conservation work, the management category is marked with an asterisk in the database and gazetteer.

The management objectives and prescriptions outlined below are intended to achieve either the preservation of archaeological remains *in-situ* (i.e. to retain and maintain the site in a stable condition and to actively protect it from further disturbance), or the preservation of archaeological remains *by record* (i.e. to preserve a record of the sites present state and form, but not necessarily to actively conserve it or protect it from further disturbance). This terminology is derived from government advice on the handling of archaeology in the planning process (Planning Policy Guidance Note 16 'Archaeology and Planning' - PPG16) and is that in common use in archaeology

The terms regional importance and local importance are used below as in PPG16.

The term *national importance* is used below as defined by the *non-statutory criteria for scheduling ancient monuments*. A site, or less commonly a landscape, may meet any one of, or combination of, these seven published criteria (period, rarity, documentation, group value, survival/condition, fragility/vulnerability, diversity, potential) and be deemed of national importance and therefore merit scheduling as an ancient monument under the 1979 *Ancient Monuments and Archaeological Areas Act*. Once designated, Ancient Monuments are protected by law and special permission (Scheduled Monument Consent) is required, from the Secretary of State, for any works effecting them. Cadw, who administer Scheduled Ancient Monuments (SAMs) in Wales, and English Heritage who perform a similar function in England, may enter into management agreements with owners of such sites, and Forest Enterprise already has a number of agreements in place for SAMs on its holdings. These agreements are specific to each monument and take precedence over the general management prescriptions given below. Management plans for non-scheduled sites, where needed, should be drawn up with reference to CPAT.

The initial locating of known sites within forestry will usually fall to Forest Enterprise using the mapbase and/or the printed maps that form parts of this report. Once located any recording needed should be done by appropriate archaeologists. A copy of any such new recording should be passed to the SMR. Where marking out is required for future identification in forestry works this should also be done with archaeological advice.

Category A

Archaeological landscapes, or significant clusters of archaeological monuments.

These will be diverse and may include redundant field and settlement systems (comprising walls, banks, hedges, trackways, buildings or sites of buildings etc.), prehistoric ritual landscapes (such as barrow cemeteries, stone rows and settings), prehistoric settlement landscapes (such as hillforts with field systems), industrial complexes (such as areas of mining or quarrying) or relatively modern agricultural landscapes among others. The main criteria for selection is that the various elements should form a significant and coherent archaeological or historic whole. Survival and condition are not necessarily important when defining a landscape, for example the medieval Forest of Radnor exhibits little or no surviving physical remains but it is a closely defined area where the long term exercising of Forest Law has shaped the current landuse pattern.

Defined landscapes may in due course be included in the non-statutory *Register of Historic Landscapes, Parks and Gardens of Special Interest In Wales* administered by Cadw, or perhaps scheduled as being nationally important (although this is more commonly used to protect individual elements). Individual elements of each landscape may fall into any management category from B to E (below).

Management Objective

To maintain and enhance as a landscape of national, regional or local importance.

Management Prescription

Identify, record and categorise all possible elements of the archaeological or historic landscape with a view to their evaluation. Various systems for landscape analysis exist, and once components have been identified, these might be attempted.

Landscapes should be identified in Forest Design Plans, Conservation Management Plans and other strategies, and appropriate management detailed.

Category B

Discrete archaeological monuments of national importance

This category may include any site, whatever its form, which might meet the criteria for scheduling. It will by definition include all Scheduled Ancient Monuments (SAMs). Many sites in this category may be recommended for scheduling, and an initial list of such recommendations is to be found in Section 6.

The main criteria for selection will usually be the rarity, condition and potential of the site. Typically, sites such as barrows, hillforts, linear earthworks or significant (ruined) buildings might fall in this category, although significant find scatters might equally well qualify on potential or relatively modern farmsteads on group value.

Management Objective

To maintain and enhance as a monument of national importance.

Management Prescription

Identify and record with a view to preservation in-situ.

A detailed management plan should be written for SAMs and for other significant monuments in this category.

Halt any damaging processes such as root damage, movement of heavy machinery or erosion. Maintain site in stable condition, if necessary carrying out remedial work (sites will need to be properly recorded before any work starts and work to be supervised and recorded throughout). This may include the removal of trees or scrub from the site.

Sites will usually be best maintained in riparian zones especially where they can be incorporated into open areas which are being maintained in this state for other forest management reasons e.g. watercourses. Active clearance may not be necessary in all cases, but cleared sites must be kept clear of scrub and tree regeneration.

Sites should be identified in Forest Design Plans, Conservation Management Plans and other strategies, and appropriate management detailed.

Certain sites in this category may be suitable for interpretation and display.

Category C

Discrete archaeological monuments and landscape features of regional or local importance.

This category may include any site, whatever its form, which while not meeting the criteria for scheduling may still be seen as of regional or local importance. For example, a type of site unique to a particular locality but common elsewhere, or severely degraded examples of commonly occurring types.

Management Objective

To maintain and enhance as a monument of regional or local importance.

Management Prescription

Identify and record with a view to preserving better examples in-situ.

Halt any damaging processes such as root damage, movement of heavy machinery or erosion and maintain site in stable condition.

Sites to be preserved *in situ* will usually be best maintained in riparian zones especially where they can be incorporated into open areas which are being maintained in this state for other forest management reasons e.g. watercourses. Ideally, such sites should be kept clear of scrub and tree regeneration. In cases where it is not practical to include a site within a riparian zone, restocking should be kept back from the edge of the site to prevent root damage but allow shading, though is only practical where sites are small.

Certain sites such as field walls and banks may be incorporated within replanted areas so long as care is taken to leave a corridor wide enough to minimise root damage but sufficiently narrow to allow shading from trees to suppress regeneration. Former hedgerows and trackways should not be restocked but should be maintained as corridors within the forest.

Sites should be identified in Forest Design Plans, Conservation Management Plans and other strategies, and appropriate management detailed.

Certain sites in this category may be suitable for interpretation and display.

Category D

Discrete archaeological monuments of lesser significance.

This category comprises sites which while being of archaeological or historical interest are not worthy of conservation or active protection.

Management Objective Identify and record as appropriate

Management Prescription

Identify and record sites during the course of normal forest management, with a view to preservation by record. No other archaeological management may be necessary, but conservation and protection might be offered, as appropriate, as a part of other schemes.

Sites should be identified in Forest Design Plans, Conservation Management Plans and other strategies, and management detailed if appropriate.

Category E

Sites with no defined physical presence

This category comprises findspots, sites noted but not accurately located in antiquarian references, sites known only from placename evidence and other reported sites whose authenticity is in doubt (e.g. certain sites which have not been verified by recent archaeological fieldwork).

Where poorly located sites initially placed in this category are subsequently identified and recorded it may be appropriate to revise their categorisation.

Management Objective

Identify and record sites as opportunities arise. Assess their nature and condition.

Management Prescription

Identify and record site as appropriate during the course of normal forest management. Sites that cannot be located cannot be managed.

Sites should be noted in Forest Design Plans, Conservation Management Plans and other strategies, to alert forestry workers to their potential presence, and to the fact that they may not be precisely located.

Acknowledgement

CPAT wish to acknowledge the use made, in the preparation of this section, of the forestry management categories first defined by the Gwynedd Archaeological Trust.

Section 5: Management Guidelines for Archaeological Site Types

The intention of this section is to provide general management guidance for particular types of archaeological site. They should not be seen as alternatives to the Management Categories discussed in section 4 and ascribed to the sites in the database and gazetteer, but rather as illustrations of best practice for particular types of monument. They may prove particularly useful when considering new management plans, in day-to-day management on the ground, or when assessing management options of unevaluated or other newly discovered sites.

The management guidelines are written from an archaeological perspective. Many of the sites have conservation implications other than archaeological. This should be realised during any management work. Many of the recommendations may be carried out during the course of other Forest Enterprise work.

Before acting on any of the following management advice Forest Enterprise should check the legal status of the site. Any work on a Scheduled Ancient Monument will require Scheduled Monument Consent from Cadw: Welsh Historic Monuments or English Heritage, as appropriate. Work on Listed Buildings will require the granting of Listed Building Consent by the local planning authority (although such buildings are uncommon in forestry). Failure to obtain the appropriate consent may render Forest Enterprise liable to prosecution.

Structures and Buildings

These include small prehistoric structures such as cairns and standing stones, ruined houses, agricultural buildings and industrial structures.

Management Guidance

Identify and record the location, nature and condition of the site.

Halt any damaging processes such as root damage or erosion by the removal of trees or scrub growing on walls or within the building/structure and the re-routing of forestry tracks/roads or water runoff. Do not remove low vegetation (e.g. grass, mosses, lichen, ferns, etc.) which are binding the structure and preventing erosion: vegetation may be of significant wildlife interest. It is not necessary to remove healthy deciduous trees or mature conifers in the vicinity of the site provided that they are not causing root damage: they enhance the ecological value of the site.

Avoid the use of any machinery on or across the site. Fell any standing timber during harvesting and remove scrub with care to avoid damage to building/structure. Do not allow timber or brash to fall or be placed on the site. Do not allow the site to be used for storage of equipment, fuel, etc. Do not scarify.

Do not restock in the immediate vicinity of the site. Trees should be planted no closer to the site than the anticipated maximum spread of the root plate, so that the mature root systems will not interfere with its stability. In the case of particularly fragile sites this planting distance might need to be equal to the anticipated maximum height of the mature tree, to avoid damage from windblow.

Maintain the site in a stable condition. Prevent regeneration on walls and within buildings. Fence any dangerous structures e.g. old mine shafts, deep holes/wells, etc. and, if appropriate, erect warning signs. If necessary seek archaeological advice on the desirability of consolidating the building/structure. No remedial work of this kind should be carried out without consultation and archaeological recording. Any such work should be supervised by an archaeologist. An assessment of any wildlife constraints should be made.

Do not allow the removal of stone or any material from the site. Do not allow the tipping of any rubbish, spoil or other debris on the site.

It is strongly advised that wherever possible such sites should be included within a riparian zone created for its wildlife/water interest as well as its value for the conservation of archaeological monuments/landscapes. This will not only add to the value of the riparian zone but make for more cost effective management.

Public access to vulnerable sites should not be improved as this may lead to erosion or deliberate damage. Where sites lie close to public roads and/or are publicly accessible e.g. near car parks or picnic places, consideration should be given to the provision of interpretation boards.

Where damage is unavoidable, for example if the structure has to be partially destroyed to make it safe, a full archaeological survey consisting of photography and measured drawing should be carried out.

Earthworks

This will include earthworks such as house platforms, charcoal burning mounds, pillow mounds, barrows etc. It also includes larger enclosures and hillforts, many of which are Scheduled Ancient Monuments and are therefore subject to separate management plans agreed with Cadw:Welsh Historic Monuments or English Heritage.

Management Guidance

Identify and record the location, nature and condition of the site.

Halt any damaging processes such as root damage or erosion by the removal of trees or scrub growing on earthworks and the re-routing of forestry tracks/roads or water runoff. Do not remove low vegetation (e.g. grass, mosses, lichen, ferns, etc.) which are preventing erosion: vegetation may be of significant wildlife interest. It is not necessary to remove healthy deciduous trees in the vicinity of the site provided that they are not causing root damage: they enhance the ecological value of the site. Do not remove remains of hedgerows or other vegetation directly associated with the site and its surroundings.

Avoid the use of any machinery on or across the site. Fell any standing timber during harvesting and remove scrub with care to avoid damage to the earthworks. Do not allow timber or brash to fall or be placed on the site. Do not allow the site to be used for storage of equipment, fuel, etc. Do not scarify.

Do not restock in the immediate vicinity of the site or in the interior of enclosures. Trees should be planted at a minimum distance so that the mature root system will not interfere with the stability of the site. However in certain cases where the earthwork is small (e.g. less than 3-4 metres long, such as a small house platform) and it will be difficult to include it within a riparian zone it will be possible to restock closer to the site so that the mature trees will shade and prevent regeneration. In such cases great care must be taken to prevent damage by roots and during harvesting. However, the creation of medium sized clearings in forestry may also cause eddying and therefore invite damage from windblow, and this should also be considered. Restocking around barrows should be no closer to the edge of the visible earthwork than a distance equal to the diameter of the mound, to allow for buried features e.g. silted ditches or sites of former standing stones.

Maintain the site in a stable condition. Prevent regeneration on earthworks. Do not allow the tipping of any rubbish, spoil or other debris on the site.

It is strongly advised that wherever possible such sites should be included within a riparian zone created for its wildlife/water interest as well as its value for the conservation of archaeological monuments/landscapes. This will not only add to the value of the riparian zone but make for more cost effective management.

Public access to vulnerable sites should not be improved as this may lead to erosion or deliberate damage. Where sites lie close to public roads and/or are publicly accessible e.g. near car parks or

picnic places, consideration should be given to the provision of interpretation boards. Avoid locating these on banks or in entrances which may be vulnerable to wear. As the approach to such sites is often on steep slopes consideration should be given to improvement to footpaths to prevent erosion.

If the site is a Scheduled Ancient Monument any work, outside a management plan agreed with Cadw or English Heritage, will require Scheduled Monument Consent. Failure to obtain consent when needed may make Forest Enterprise liable to prosecution.

Landscape features

This will include topographical features such as boundary banks, field walls, trackways and leats.

Management Guidance

Identify and record the location, nature and condition of the site. If necessary seek archaeological advice on the desirability of preservation. Some landscape features, such as the former division between enclosed and common land, embanked trackways and features used to identify parish boundaries are more important from an archaeological perspective, and require a stricter management to ensure their preservation.

Where appropriate the features should be included in riparian zones to ensure their survival and enhance the ecological worth of the zone.

Where preservation is required, halt any damaging processes such as root damage or erosion by the removal of trees or scrub growing on walls. Ensure minimum damage is caused by the construction of roads, by ensuring that a feature is avoided if possible or only crossed once. Avoid areas where features join each other. Do not remove low vegetation (e.g. grass, mosses, lichen, ferns, etc.) which are binding the structure and preventing erosion: vegetation may be of significant wildlife interest. It is not necessary to remove healthy deciduous trees adjacent to the walls provided that they are not causing root damage: they enhance the ecological value of the site.

Trees should not be planted immediately adjacent to landscape features. A sufficient gap should be left so that the feature will not be undermined by roots but will be shaded by semi-mature trees thus preventing regeneration and the necessity for periodic clearance of scrub. Maintain the site in a stable condition.

Avoid the use of any machinery close to or across the features. Where this is unavoidable try to utilise existing gaps and crossing points in the feature. Fell any standing timber during harvesting and remove scrub with care to avoid damage. Do not allow timber or brash to fall or be placed on the walls. Do not store equipment, fuel, etc. close to the walls. Do not scarify close to walls. Do not allow the removal of any stone or any material from the site. Do not allow the tipping of any rubbish, spoil or other debris on the site.

Whilst public access along trackways is acceptable the use of motor vehicles should in general be prevented. Vulnerable sites such as grassed trackways should be protected from erosion by fourwheel drive vehicles, motorcycles, mountain bikes and horses. Discourage the excessive use of any fragile site by walkers. Neither banks nor ditches should be used as routeways and care should be taken to prevent paths and tracks needlessly crossing them as erosion will inevitably occur.

Features of the historic environment

This type will include wetlands, former woodland, etc.

Boggy areas may be important deposits of environmental remains such as pollen, the analysis of which makes it possible to understand the former environment. They may also preserve organic remains including wooden structures.

Ancient woodland may include former coppice sometimes associated with charcoal burning mounds; pollarded trees; remains of former hardwood forests (often with old wood banks - see earthworks above); early plantations.

Management Guidance

Identify and record the location, nature and condition of the site.

As soon as is practical remove trees and scrub from waterlogged deposits as such vegetation will dry out the organic material in which organic remains may be preserved. Avoid the use of any heavy machinery on or around such deposits; take care not to damage the edges of ponds. Do not damage the deposit by drainage works or any form of pollution. Do not divert existing or new drainage channels into waterlogged deposits as this may alter their chemical and physical composition. Waterlogged deposits should not be excavated to construct conservation ponds.

Where it is considered desirable to clean out silted ponds take environmental and archaeological advice. Any such work should be monitored by an archaeologist. Any archaeological finds should be notified immediately and work should cease until advice has been received. Any organic finds e.g. wood, leather, etc. should be immediately immersed in clean water to prevent deterioration.

Waterlogged deposits and the margins of ponds should not be restocked. Deciduous trees in the vicinity of ponds or waterlogged deposits may be left if they are not damaging the banks or causing drying of the deposits. Depending upon an assessment of the site for its wildlife value it may be appropriate to include the waterlogged deposit/pond within a riparian zone.

Do not allow the tipping of any rubbish, spoil or any other debris on the site.

Evaluate the wildlife and archaeological value of ancient woodland and other plantation sites in liaison with the appropriate wildlife and archaeological bodies. If appropriate consider the viability of recommencing management or a modified form of the present landuse to enhance the wildlife and archaeological value of the site. It is appreciated that this may only be possible in a minority of cases.

Findspots

There are seldom any surface remains associated with sites of casual finds. Such artefacts are often found on the ground surface, or disturbed from topsoil, and therefore present little or no opportunity for management. Significant scatters of finds may however indicate the presence of buried features.

Management Guidance

The sites of significant finds scatters should be avoided by substantial ground disturbing machinery, particularly if a new road is being cut.

If disturbance is unavoidable then an archaeological watching brief should be carried out to identify buried features.

Section 6: Recommendations for further work

The results of the pilot survey will be of benefit to Forest Enterprise not only for the improved management of archaeology within its landholding but for the identification of sites with other conservation interests. The desk-top assessment methods developed for the archaeological survey have proved to be successful in identifying and mapping sites in a manner which is compatible both with CPAT's existing SMR and with the GIS and database system currently being developed by Forest Enterprise. It should therefore be an effective management tool. It would be highly desirable to extend the survey to the remainder of the land held by Forest Enterprise in Wales.

Improved management of archaeology

To ensure the proper management of archaeology on Forest Enterprise land it will be necessary to develop an ongoing programme of site identification and recording. This is particularly necessary for prehistoric and early medieval sites which may not have been mapped by the Ordnance Survey. CPAT has been commissioned by Forest Enterprise to evaluate the feasibility of identifying sites within the harvesting process. Without pre-empting the results of that evaluation the following recommendations are made:-

- A reporting system should be established to ensure the ongoing reporting to the SMR of archaeological sites identified during the course of Forest Enterprise management.
- Sites identified prior to felling or during other forestry work should be visited by an archaeologist who should record and categorise the site and if necessary provide management recommendations.
- Once the results of this survey are added to the SMR, the data will be managed as part of that record. A system that allows CPAT to update Forest Enterprise with new or amended information, on a regular basis and in the most appropriate format, needs to be developed. The archaeological record for Forest Enterprise land must be dynamic, and must not become fossilised.
- Further work might also be anticipated on adapting the CPAT digital and database data to the final version of Forest Enterprise's GIS system.
- A standard format should be agreed for archaeological management plans (across Wales)
- Management plans should be drawn up for sites in Category B which remain unscheduled (see below). From an archaeological point of view this would be better achieved as a single project than piecemeal. However, as the number of sites requiring plans will never be finite this approach may be difficult.
- The results of this survey should be incorporated into Forest Design Plans, Conservation Management Plans and other such strategies, and its recommendations implemented as appropriate.

Recommendations for scheduling

Consideration should be given to scheduling the following sites in Category B identified during the course of the project. These are:

PRN 242	Creigiau Hynod Cairn	(Coed Sarnau)
PRN 992	Sheperds Well dyke	(Radnor)

Forest Enterprise Archaeological Survey 1996 Clwyd-Powys Archaeological Trust

PRN 925 & PRN 4007	Nant Tarthwyni hillforts	(Talybont)
PRN 1153 & PRN 1154	Llyn Dwr cairn & standing stone	(Coed Sarnau)
PRN 1716	Lower Neuadd standing stone	(Taf Fechan)
PRN 2380	Pen Bwich Glascwm Pillow Mounds	(Talybont)
PRN 3199	Tyle Clydach Hillfort	(Talybont)
PRN 3221 & PRN 5720	Disgwilfa cairns	(Mynydd Du)
PRN 21239 & PRN 21240	Llwyn-on house site and enclosures	(Taf Fechan)
PRN 21326	Radnor Forest aqueduct observatory	(Radnor)
PRN 21363	Fishpools Boundary Bank	(Radnor)
PRN 21536	Cwm Graig farmstead	(Coed Sarnau)
PRN 21585	Abbey Cwm-hir Great Park Shed	(Coed Sarnau)
PRN 21739	The Graig settlement	(Mynydd Du)
PRN 23060	Abercynafon Neolithic waterlogged site	(Talybont)

Detailed survey of the sites listed above should be a preliminary to any recommendation for scheduling. Once scheduled Forest Enterprise should encourage Cadw to agree management plans for each site.

This list may be revised on further fieldwork, and further sites may be recommended for scheduling in due course.

Recommendations for further archaeological work

- Rapid field survey of those sites in category B where the present survey has not identified the extent of the surviving remains.
- A particular problem of erosion damage to sites on or near Forest Enterprise boundaries has been identified. A program of work to check the location and condition (and ownership) of such sites should be implemented and appropriate management provided for those on Forest Enterprise land. A similar problem may exist on ridge ways within cleared forestry, and this should also be quantified
- It is assumed that tree root growth is damaging to archaeology. While this must be true the
 nature and extent of damage is quite unquantified. It is suggested that a small-scale
 excavation on a site which has both planted and unplanted areas might provide invaluable
 information. The northern most hillfort at Nant Tarthwyni would seem ideal for this as its
 interior and defences are crossed by a planting boundary. Small-scale trial trenches could
 be excavated either side of this boundary and the relative survival of features examined.
- Detailed survey of landscape features such as field boundaries and trackways in Mynydd Du to compare their survival in unfelled areas to their survival in clear fell and restocked areas,

is recommended. This work would serve as a test for other areas where there are extensive field systems surviving in the forest.

- A rapid survey of those landscape features shown as of greater archaeological interest on the mapbase should be undertaken to check their survival and condition.
- Survey and historical research in the former parkland in Coed Sarnau around Abbey Cwmhir to establish the nature and survival of medieval parkland associated with the abbey. This parkland has important historical associations and the study could recommend management procedures to ensure that it is preserved.

Recommendations for interpretation and display

Sites identified as suitable for interpretation and display are noted in the database and gazetteer.

Section 7: Explanatory notes on the gazetteer and maps.

Sites are arranged according to their compartment number. Sites which lie outside Forest Enterprise land or on the boundary of Forest Enterprise land are given the number of the nearest compartment.

Records described in the type fields as "compartment" are landscape records describing what is shown on the map in a particular compartment. They therefore do not represent sites.

Linear sites such as tramways or railways are not given compartment numbers where they cross more than one compartment or form the boundary of compartments. Their PRN number is referred to in the compartment descriptions. The same is true of extensive landscapes where they are in multiple compartments. The records which lie in multiple compartments are at the end of each forest gazateer.

The maps

The landscape details shown on the maps are taken solely from the second edition of the OS map, dated to between 1903 and 1905 in the survey area. Landscape features marked do not necessarily still survive on the ground.

A number of tones are used to describe the woodland areas. This is because the nature of the woodland was changing in 1905. Many of the areas of ancient and semi-ancient woodland were being replaced with conifers. This is reflected in the areas of mixed woodland and conifer planted former deciduous woodland.

The maps can be used to identify areas where particular sites are more likely to survive. Charcoal burning mounds for example may be found in areas of former deciduous woodland, while cairns and standing stones may be located on parish boundaries.

The data points are generated directly from the database. Their location is in the centre of the feature. These features will often be larger than the area covered by the datapoint.

The areas marked as Scheduled Ancient Monuments are not bordered. Reference must be made to the scheduling documents from Cadw for definition of the boundary.

Section 8: Forest Descriptions

Newton Forest District

Coed Sarnau

Coed Sarnau is located in an area of western Radnorshire which was historically sparsely populated. This meant that apart from small areas of early enclosure the landscape was to a large extent common land, unenclosed until the parliamentary enclosure movement of the eighteenth and nineteenth century. The isolation of the area attracted the Cistercian order of monks who founded Cwmhir Abbey in 1143 A.D. Parkland was created around the abbey and maintained by the estate based at Abbey Cwmhir Hall after the dissolution.

Prehistory

The first evidence of human occupation is dated to the Bronze Age and is represented by the barrows, cairns and standing stones which lie on the higher ground and on ridges. No settlement evidence has been found in the valleys, perhaps because of the continued agriculture on the better farmland.

Early Enclosure

The earliest surviving field systems in the area are impossible to date accurately, but they may date to the medieval period. They consist of small and irregular fields and trackways, generally located in stream valleys and can be seen for example around Cwm Bedw (compartment 5061), Pabyll'wyd-ganol (compartment 5001 and 5003), and Coed-tew-uchaf in Treflyn (compartment 5083). Many of these features survive in good condition. The field boundaries are often banks or ditches with hedges, and the trackways may be sunken. The 1905 OS map suggests that areas of early enclosure had become redundant. Around Cwm-bedw for example there has been secondary woodland growth within the fields. Small conifer plantations had also been planted.

Encroachment and Enclosure of the Common land.

The greater part of Coed Sarnau was common land in the medieval period, used for the rough grazing of stock. It was crossed by a number of routeways, some ancient. The first encroachment appears to have been the establishment by the rural poor of smallholdings in the early post-medieval period. The houses were usually constructed from locally gathered stone and roofed with turf or heather and set within small irregular fields. Examples may survive at Cwm Graig (PRN 21536), and perhaps Ty-Nicholas (PRN 21555).

Berries (PRN 2060) may be encroachment of another sort because on the first edition of the OS map and on the tithe map it is called 'Burrows'. This could mean that it was originally established as a site for rabbit farming, a common upland industry in the late medieval and early post-medieval periods. No artificial warrens or pillow mounds were identified during the survey, but the site is unlike other smallholdings because it is not enclosed in its own fields.

The large scale enclosure of the common land may not have been the result of a single act, but the large and regular fields of Coed Sarnau all appear to date from the eighteenth and nineteenth century. The enclosure affected all of the former common land in Coed Sarnau and smallholding sites such as Cwm Graig were incorporated into the enclosure fields. The field boundaries are often small banks or drystone walls often hedged, particularly with hawthorn.

The main landscape development in the former common land areas in the late nineteenth century was the establishment of small conifer plantations and shelter belts. These are common throughout Coed Sarnau, and many still survive as the location of species such as European Larch which have reached maturity.

Parkland.

The parkland in Coed Sarnau lies around Abbey Cwmhir and consists of the Great Park and the Little Park. The distinctive parkland landscape of large stands of unenclosed deciduous woodlands with large clearings also characterises the adjoining Sugar Loaf, Glog, Wenallt and Cwm-cynydd bank. Although the precise location and nature of the holdings of the medieval abbey are unclear it

is likely that the parkland was directly associated with it. If this is the case then it is of considerable historical interest. The Great Park Shed (PRN 21585) is likely to have been a medieval lodge and is a site of national importance.

Later development within the parkland associated with the post-dissolution estate includes the establishment of small plantations. Some of the areas of deciduous woodland had been replanted by conifers by 1905. A number of rides with a gentle gradient had also been established, partly for the use of the park for recreation.

Newton Forest District

Radnor

The greater part of the Radnor forest area lies in eastern Radnorshire, with some areas running into England. The character of the main block was influenced by the presence of the medieval Radnor Forest while the smaller blocks to the east are largely former deciduous woodland.

Prehistoric and Dark Age

The eastern part of Radnorshire was relatively well populated in prehistory. The focus of activity seems to have been in the Walton basin, particularly in the Neolithic and Bronze Age, but there is also evidence of man's presence in the forest areas. Bronze Age activity is represented by two burial mounds in Worsell Wood (PRN 23102 and PRN 23103) and a bronze flat axe found at Jack's Green Dingle (PRN 2183). Flint work, which may date from either the Neolithic or Bronze Age has been found on Evenjobb hill (PRN 19040) and below Burfa Bank (PRN 26307). Iron Age activity is represented by two hillforts, at Gloss Hill Camp (PRN 279) and Burfa Bank (PRN 312).

The major monument of the Dark Age is Offa's Dyke (PRN 26722) which runs along the bottom of Burfa Bank. Other monuments which may date from the Dark Age are the cross dykes at Fishpools (PRN 21363), first recognised during this survey, and Shepherds Well (PRN 992).

The Medieval Radnor Forest

The area of the main block in Radnor was part of the medieval Radnor Forest. It was not a forest in the modern sense, rather an area of waste held directly, after the accession of Edward IV, by the crown. Its prime purpose was as a Royal hunting reserve.

Early encroachment in the forest was suppressed as there are none of the small irregular fields with sunken lanes which characterise parts of Coed Sarnau and the forest areas in the Southeast district.

There is some evidence of encroachment in the post-medieval period in the form of smallholdings, where small farms were established and enclosed in their own fields. Examples are Glydre (PRN 21322) and perhaps Jack's Green (PRN 21307). Such encroachment are documented in government records of the mid-sixteenth century. The Warren in Water-break-its-neck was a rabbit farming venture, and evidence of the pillow mounds or artificial rabbit warrens can be still be seen (PRN 21382). This activity was common in the late medieval and early post-medieval periods.

A large amount of quarrying was also carried out, particularly around Jack's Green where the stone was used for the building of the medieval castle and town of New Radnor. Evidence of the quarries themselves can be seen as well as the routeways used for the transport of stone.

There are a number of ancient routes across the forest, and these were probably later used by the drovers. Stanlo pool (PRN 21376) lies at the crossing of two such tracks, and may have been deliberately excavated or deepened for the watering of stock.

The enclosure of the Radnor Forest was carried out during the eighteenth and nineteenth century parliamentary enclosures. The fields are characteristically large and regular, and generally unimproved. The boundaries are small and often hedged with broadleaves.

Conifer shelter belts and small circular plantations were established in the later part of the nineteenth century. Some larger plantations were also planted, as at Water-break-its-neck. The Elan valley to Birmingham aqueduct lies underground close to Fishpools and there is a fine example of an observatory for viewing the pipeline surviving (PRN 21326).

Former woodland

The forest areas in the eastern part of the Radnor area are largely replanted ancient woodland. Prehistoric remains in Worsell Wood and Burfa Bank suggest that some of it has not had continuous woodland cover, but this is likely to be true in most cases. Parish boundaries often follow the boundary of the wood, suggesting their existence as distinct blocks from at least the Norman period.

Forest Enterprise Archaeological Survey 1996 Clwyd-Powys Archaeological Trust

The woodland is likely to have had a long history of management. Forest Wood has deeply sunken rides, as does Nash Wood. There may also be woodland banks. Pollarded trees survive in Bradnor Coppice (PRN 21404), and there are undoubtedly surviving coppice stools and charcoal burning platforms throughout the former woodland, although none were identified during the survey. The structure at Ross's Green in Nash wood (PRN 21394) may have been a woodman's cottage.

The coniferisation of the deciduous woodland had started before 1905. Large areas of Nash Wood for example were mixed wood. Quarrying on a small and large scale had also been carried out on the margins of the woods.

Taf Fechan

The main part of Taf Fechan lies on the southern side of the Brecon Beacons, at the top of the valley that runs towards Merthyr Tydfil. The landscape and archaeology reflects the fact that the area was relatively well populated and on the edge of the industrial region of South Wales. The outlying areas of Glyn Tarell, Blaen Brynich and Yr Allt are marginal areas of former woodland or rough pasture.

Prehistoric and Roman Periods

The earliest evidence of human activity are the flints of Mesolithic date found at Blaen Car (PRN 50547). Neolithic flints (PRN 50548) were recovered from the same general location, while Bronze Age activity is represented by the Lower Neuadd standing stone (PRN 2367). Yr Gaer hillfort above Blaen-y-cwm is the only substantial evidence of Iron Age activity.

Two routeways are marked in the main block on the 1905 OS map as Roman roads. Whether these are genuine is not known, but it is likely that the Romans used the valley and the passes over the mountains. The line of an alleged Roman road also runs through the northern corner of Blaen Brynich.

Early Enclosure

Small and irregular fields divided by sinuous lanes cover much of the main block which, although undated, are likely to have their origin in the medieval period. Many of the house and farm sites within this landscape probably have a similar origin, although most had been demolished and rebuilt over the course of the past 200 years.

Unlike Talybont many of the fields are shown as improved on the 1905 OS map and there is less woodland regeneration, which probably reflects the fact that on this side of the mountains there was less depopulation as a result of the industrialisation of the south. On the valley sides there are larger fields which reflect early enclosure of marginal areas. The boundary between the enclosed and common land is likely to be a feature of some age.

Areas of ancient woodland were located in Glyn Tarrell and Yr Allt, but these areas had been replanted with conifers or mixed woodland by 1905.

Encroachment onto common land.

The common land was first encroached upon by the establishment of smallholdings in the postmedieval period. These smallholdings, of which Llwyn-on (PRN 21239) is a fine example, were generally built of locally gathered stone, stuffed with moss, probably roofed with turf or heather and set within their own fields.

An earlier example of encroachment may be the small settlement on the western side of Blaen Brynich (PRN 21289), which survives as a low earthwork. The associated fields on the eastern side run into the forest, while the western side is formed by a boundary bank which follows the stream and lies on the parish boundary.

Industrial development

Six limekilns survive in Taf Fechan reflecting the proximity of the limestone quarries to the north. These are generally large and probably date from the late eighteenth or nineteenth centuries.

Much of the woodland in the valley was being felled around 1905, as areas are marked on the map as underwood or brushwood rather than as mature deciduous woodland. Small conifer plantations had also been established by this period. No charcoal burning platforms or coppice stools were identified during the survey, although they are likely to exist.

Later developments in the valley include the construction of the Brecon-Merthyr railway, opened in 1863, and the construction of three large reservoirs.

Talybont

Apart from the outlying Carno block the Talybont forest lies on the northern side of the Brecon Beacons along the Usk and its tributaries. The area was relatively well populated historically, but depopulation may have occurred with the development of the industrial regions of South Wales.

Prehistory

The ealiest evidence of man's activity in the Talybont forest comes from the recently excavated Neolithic site at Abercynafon (PRN 23060), where a timber platform was found. The Bronze Age is represented by the cairn located in the fort at Allt yr Esgair (PRN 5090), while the importance of the Usk valley as a strategic route in the Iron Age is reflected by the hillforts at Allt yr Esgair (PRN 657), Tyle Clydach (PRN 3199) and Nant Tarthwyni (PRN 925 and 4007) where two lie next to each other.

Early enclosure

The small and irregular fields of early enclosure can be found throughout the Talybont valley and in Dyffryn Crawnon. This type of landscape is thought to date from the medieval period if not earlier. The most complete example is in Coity where the small fields near the farmsteads with larger fields towards the boundary with the common land survive in good condition. The lanes through the landscape were used to funnel stock from the lowlands onto the common land.

The 1905 OS map suggests that many of the fields were redundant by the turn of the century. A good proportion are shown as unimproved rough pasture, and there had been considerable woodland regeneration. This probably reflects the movement of population into the industrial regions of South Wales.

The pillow mounds in Dyffryn Crawnon (PRN 2380) are a remnant of the rabbit farming which was a common activity in the uplands in the late medieval and early post-medieval periods.

Parkland

Buckland hill was a former parkland attached to Buckland House. It had large stands of deciduous woodland, but by 1905 much of this had been replanted with conifers. There were also small conifer plantations. The entrance of the icehouse (PRN 21669) associated with the house lies outside Forest Enterprise land, but the interior, which supports a colony of Lesser Horseshoe bats lies within, as does the reservoir.

Industrial development

The construction of the Abergavenny to Brecon canal provided the impetus for industrial development in the second half of the eighteenth century. The Bryn-oer tramway (PRN 21804) was constructed to transport limestone from the quarries above Dyffryn Crawnon to the canal, and a number of limekilns were constructed along its route (PRN 21720). A large limekiln also survives at Ysgubor in Dyffryn Crawnon (PRN 21725). The Brecon-Merthyr railway (PRN 21814) was opened in 1863. It runs up the Talybont valley into a tunnel (PRN 21831) and is now used as a Forest Enterprise road.

Much of the woodland in Talybont was being felled around 1905 because there are large areas of underwood and brushwood shown on the OS map rather than mature deciduous woodland. In places it had been replaced with conifers and mixed woodland. Near Talybont there is a surviving charcoal platform associated with coppice stools. There are likely to be many more unrecorded examples in the forest.

Mynydd Du

Mynydd Du lies on the southern side of the Black Mountains. The early enclosure of the valleys shows there was a significant population, but by 1905 much of it had been abandoned, suggesting population movement to the industrial region of South Wales. The forest is unusual in terms of the forests studied during this project as Forest Enterprise land stretches into the bottom of the valley and consequently there is a greater number of former house sites. The Graig, west of Abergavenny, contains a small settlement established in the late eighteenth century.

Prehistory

A large number of prehistoric finds have been recovered from Mynydd Du, including flintwork and a polished stone axe-head (PRN 3208). These date from the Neolithic and Bronze ages. Bronze age cairns lie on the ridges on either side of the Gwryne Fawr valley.

Early enclosure and woodland

Most of the lower part of the Gwyrne Fawr valley is enclosed in small and irregular fields with sinuous trackways thought to be typical of enclosure in the medieval period or earlier. The boundary between the common land and the enclosed land is likely to be a feature of considerable age. The farms in the valley could originally be of the medieval date, although most were rebuilt in the eighteenth or nineteenth centuries.

The 1905 map shows that large areas of the landscape had become redundant. Many of the fields are shown as rough pasture and there had been considerable woodland regeneration. Many of the small houses close to the stream had been abandoned.

Large areas of the forest blocks to the east, along the Llanthony valley, was formerly woodland. Much of it had been replaced by mixed woodland by 1905.

Common Land.

The common land was owned by a number of estates for much of the nineteenth century, who used it for grouse shooting. The inscribed boundary stones which mark the extents of the estate survive along the ridges, often on the boundary of Forest Enterprise land.

Industrial development

The main development which affected the forest areas was the building of the Grwyne Fawr reservoir in the early part of this century. The village used for the accommodation of the workers still survives in ruins (PRN 23056), and includes the old school and shops. A railway was constructed, with the help of Canadian soldiers, to help movement of timber. The railway lies under the present road.

The Graig

The Graig (PRN 21739) is a unique site where a number of houses were constructed on a steeply sloping bank, which was terraced to facilitate agriculture, including orchards and perhaps vines as it is Southwest facing. There are 25 separate houses, one of which (PRN 21759) has a date stone of 1746. One house (PRN 21740) must have served as a bakery as it is the only one with a bread oven, while another (PRN 21741) probably served as a dairy and butchers because the interior of the ground floor is plastered and there are shelves and ovens set into the walls.

The stone used for the houses was either collected from the areas of scree on the slope, or quarried from the two large quarries at the site. One of these (PRN 21774) has a limekiln (PRN 21775) set in its interior, perhaps to provide mortar for the settlement, and is approached by an embanked trackway.

Hay

Hay forest is the smallest of the areas studied during the survey. It lies to the Southeast of Hay, and much of it was common land until the parliamentary enclosures.

Early Enclosure and Woodland.

The early enclosure was around the former farmstead called Maerdy in New House Wood. This is characterised by small and irregular fields which probably originated in the medieval period if not earlier. The rest of the forest was common land, apart from the eastern side of Tack Wood which was former deciduous woodland, partly called Forest Wood and partly called Tack Wood.

Enclosure of the Common Land

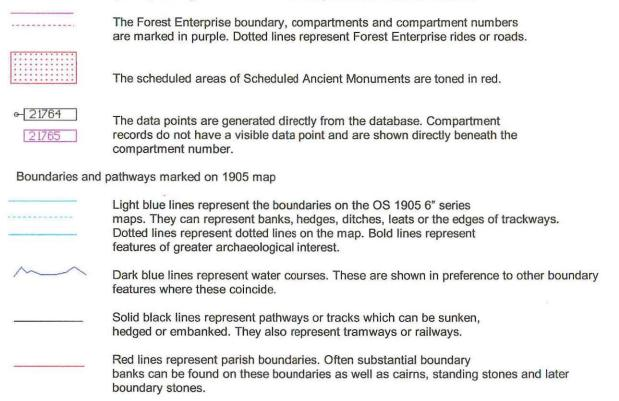
The enclosure of the common land was probably carried out in the eighteenth of nineteenth century as the fields are large and regular. The boundary on the western side of Tack Wood was a substantial wall, which suggests that it may have been an estate boundary.

Industrial development.

A large limekiln survives in compartment 5111 (PRN 21637), and a building in New House Wood (PRN 21620) may be associated with the quarry which lies on the edge of the forest. Other quarries can be found in compartment 5114 (PRN 21634 and PRN 21635).

Key to the maps

The maps are created from the second edition of the OS 6" map. The landscape information on the maps therefore records a snapshot of the landscape before acquisition by the Forestry Commission. The features marked on the maps may or may not still survive. All maps are at a scale of 1:10000.



Woodland areas are marked in green. The different fills used represent different types of woodland. The woodland was undergoing a great deal of change in 1905. Parts of the deciduous woodland were being felled and replanted with mixed woodland or conifer plantations. The different symbols try to reflect this. Apart from the conifer plantations and the secondary woodland the areas probably represent areas which were ancient or semi-ancient woodland before stocking with conifers. Charcoal burning mounds, and woodland banks may be associated with the areas of former woodland. Conifers which have reached maturity may be found in the former plantations and conifer belts.

Are		
		Ar
	 	0.27

as of managed deciduous woodland in 1905.

is of secondary woodland in 1905.



Areas of mixed woodland in 1905.



Conifer plantations in 1905.

Replanted ancient woodland in 1905.

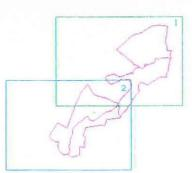
Wetlands, which potentially contain preserved organic remains.



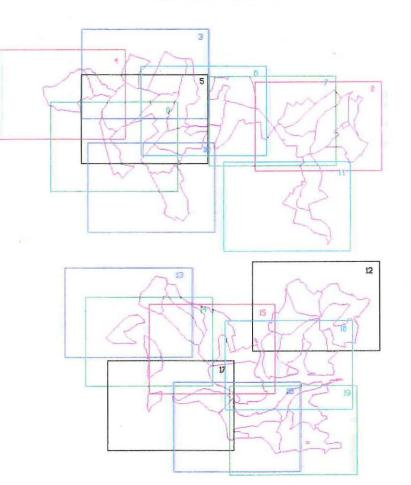
Pond in 1905

Boggy area in 1905

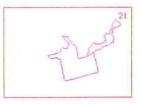
Forest Enterprise Archaeological Survey 1996 Clwyd-Powys Archaeological Trust



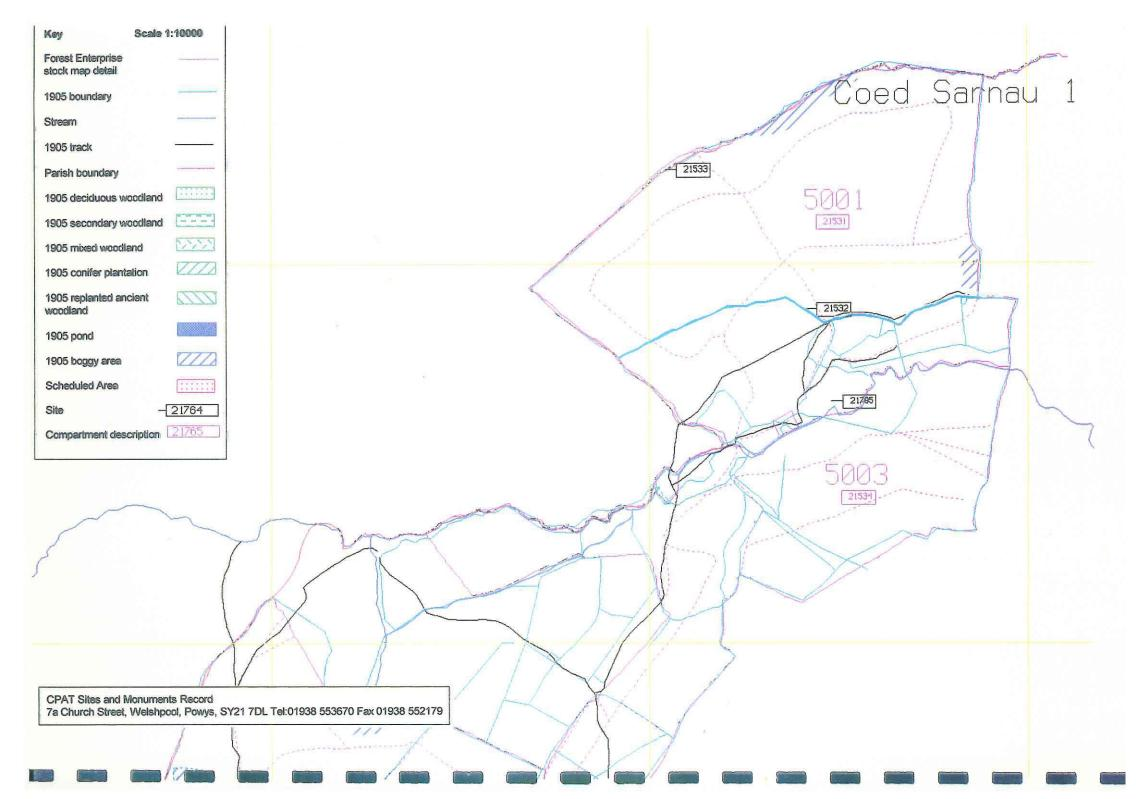
Coed Sarnau

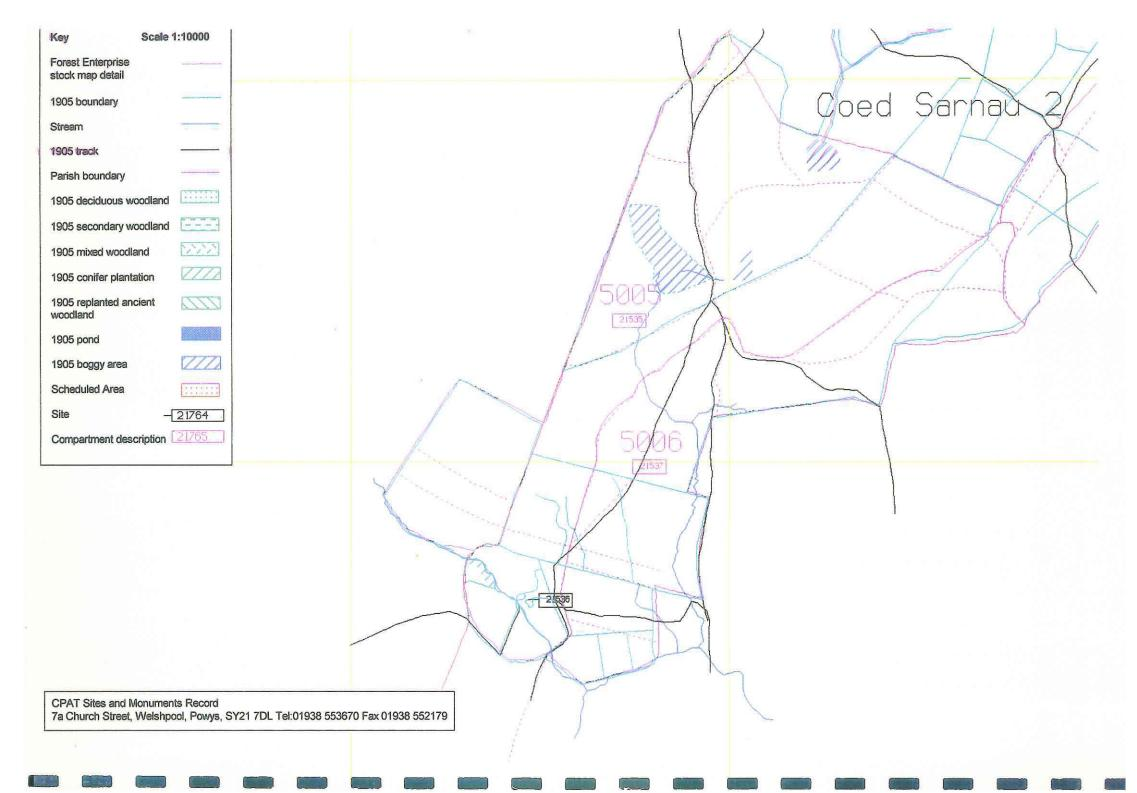


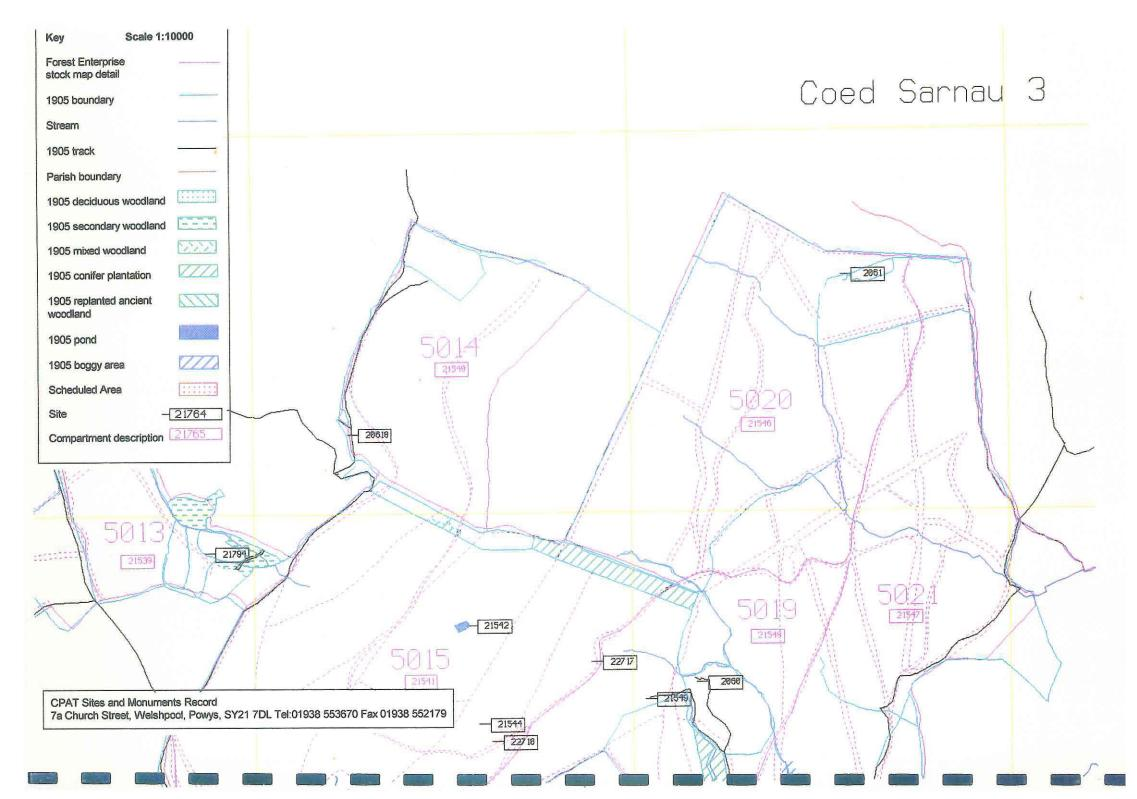


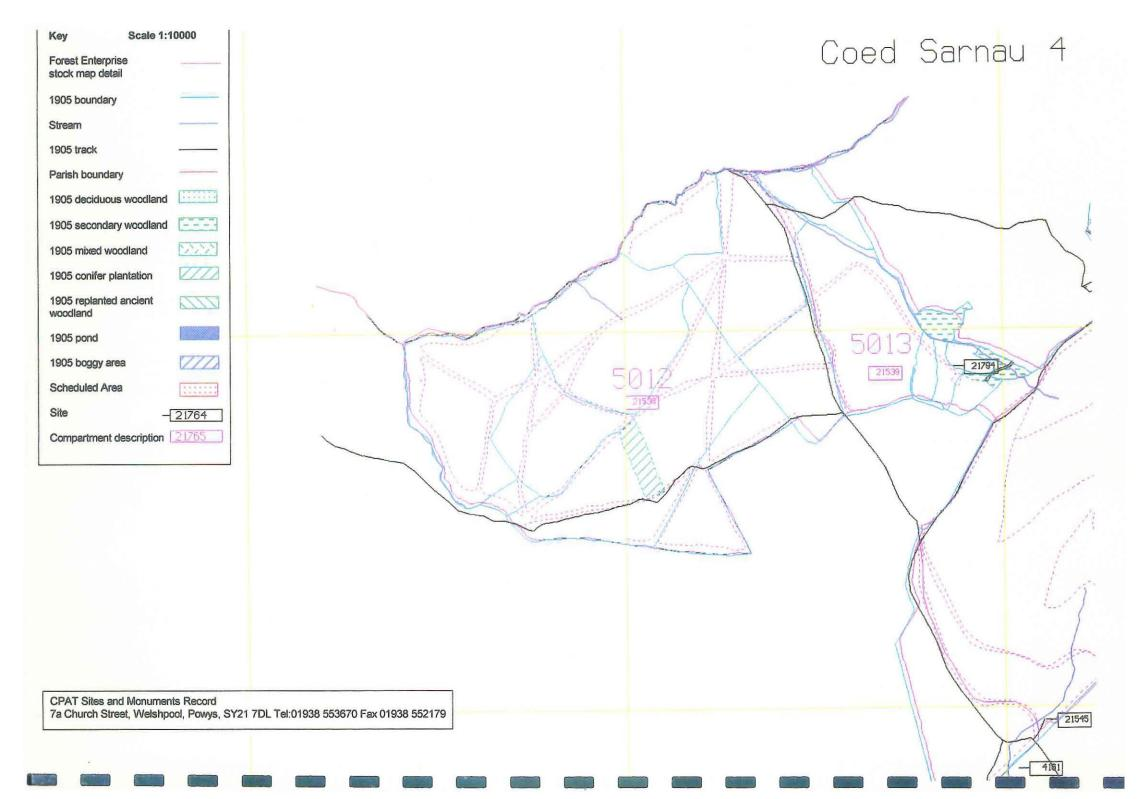


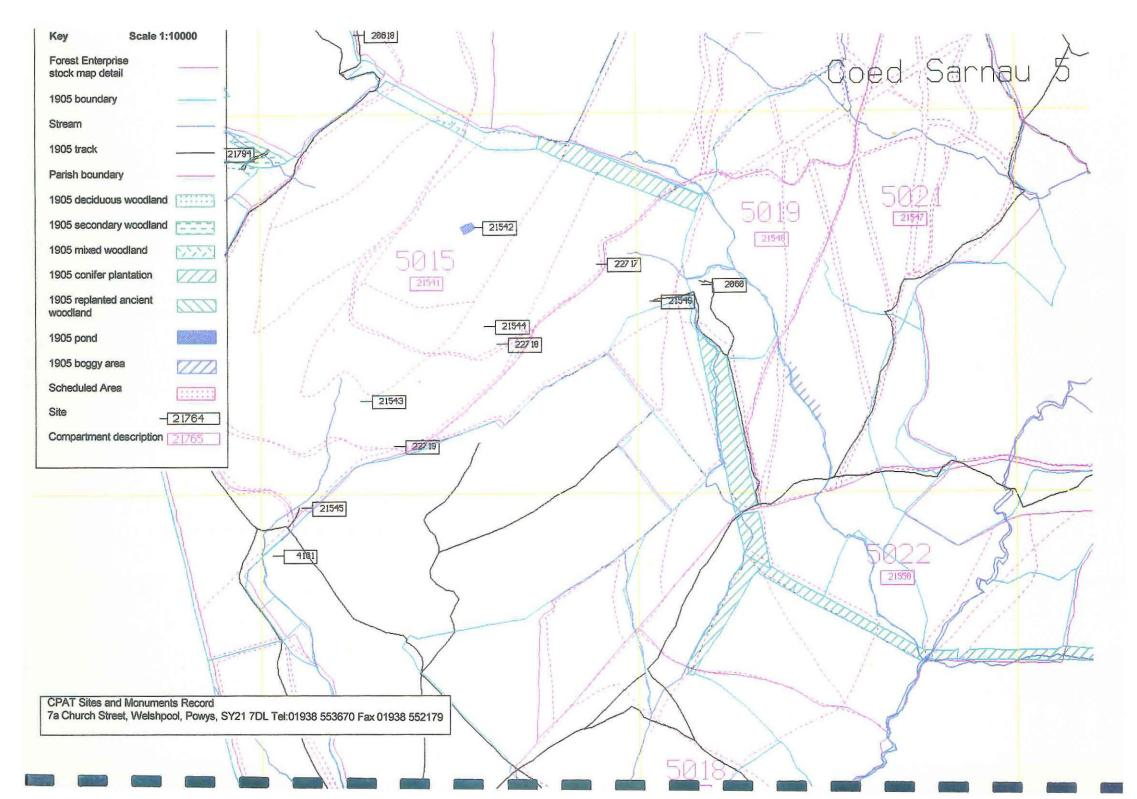
30/07/96 - Report 191, CPAT Sites and Monuments Record 7a Church Street, Welshpool, Powys, SY21 7DL Tel: 01938 553670 Fax: 01938 552179

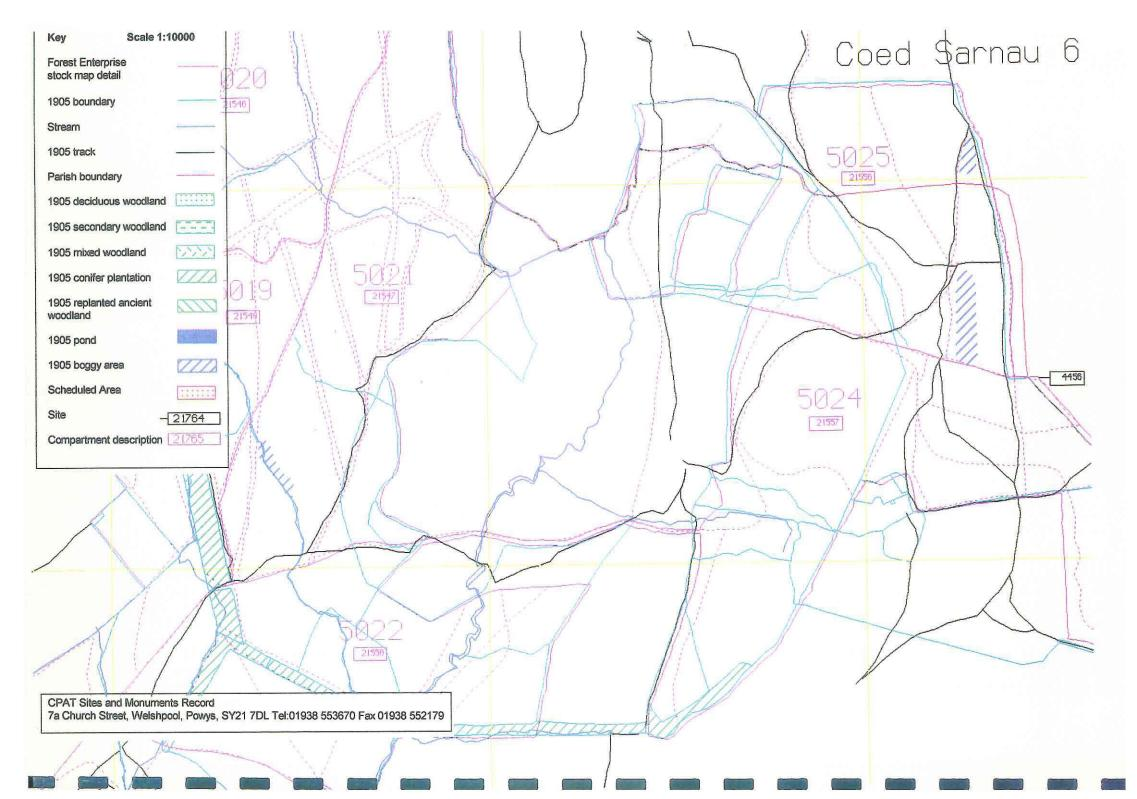


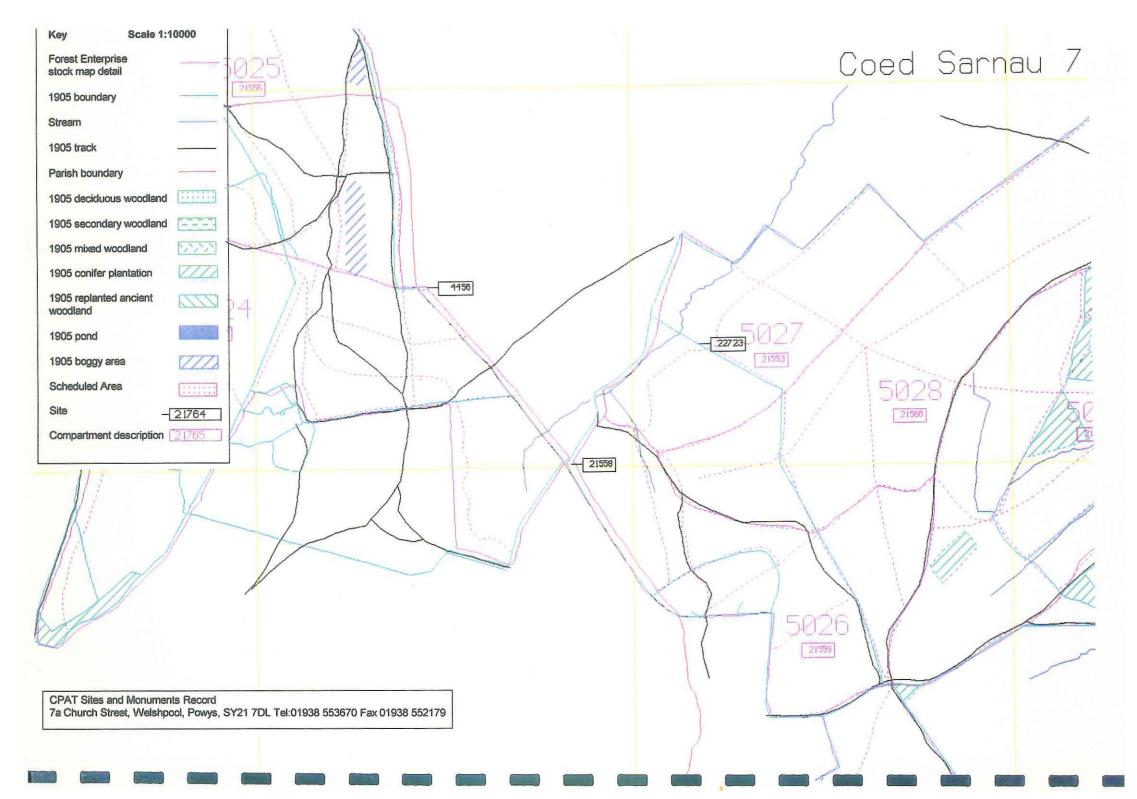


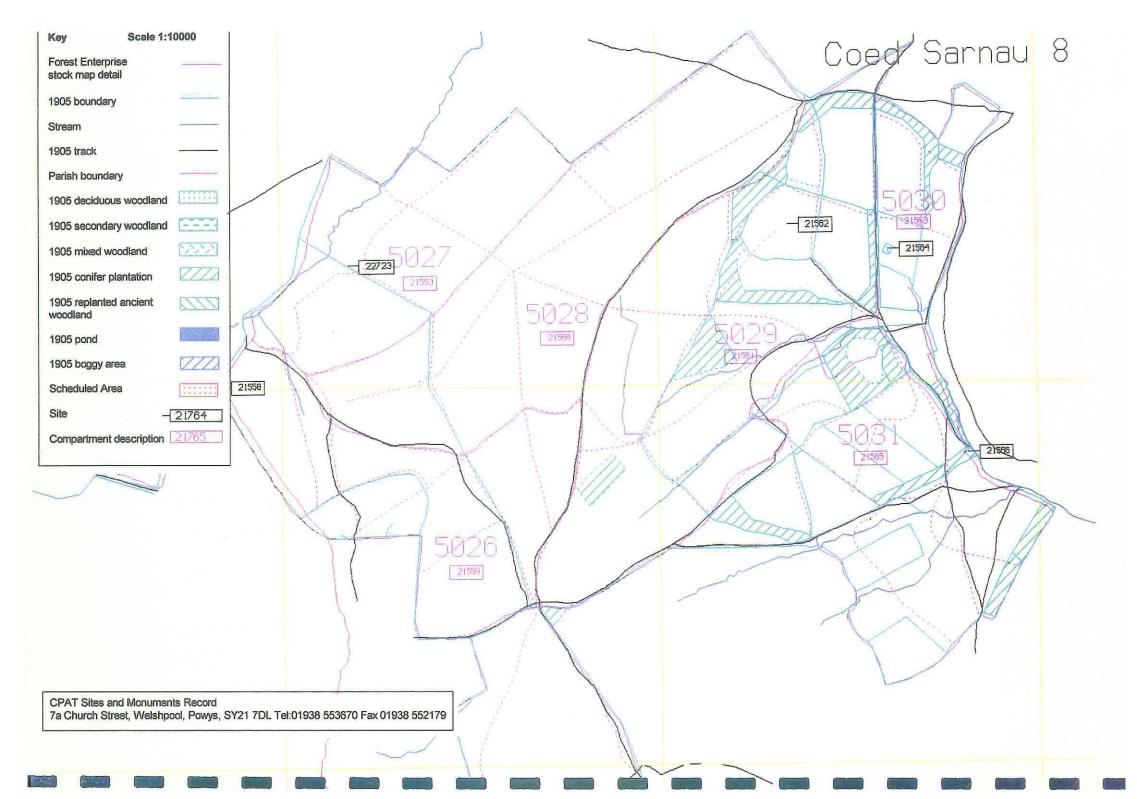


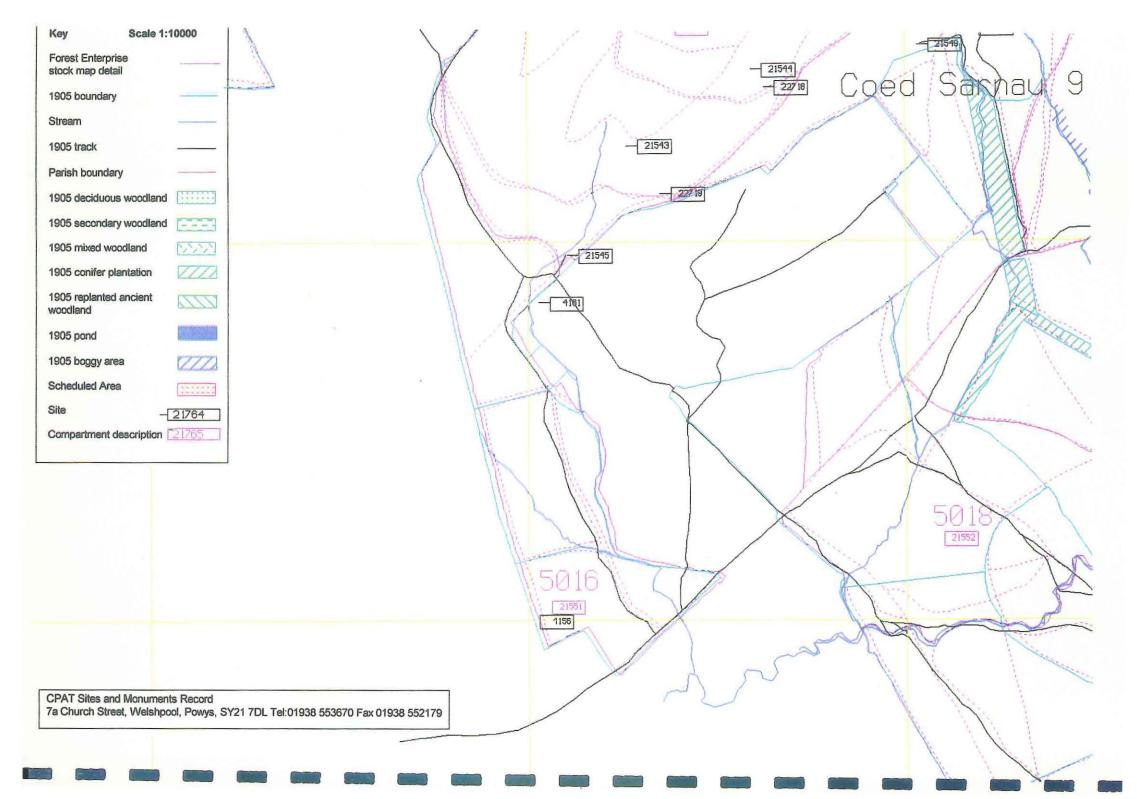


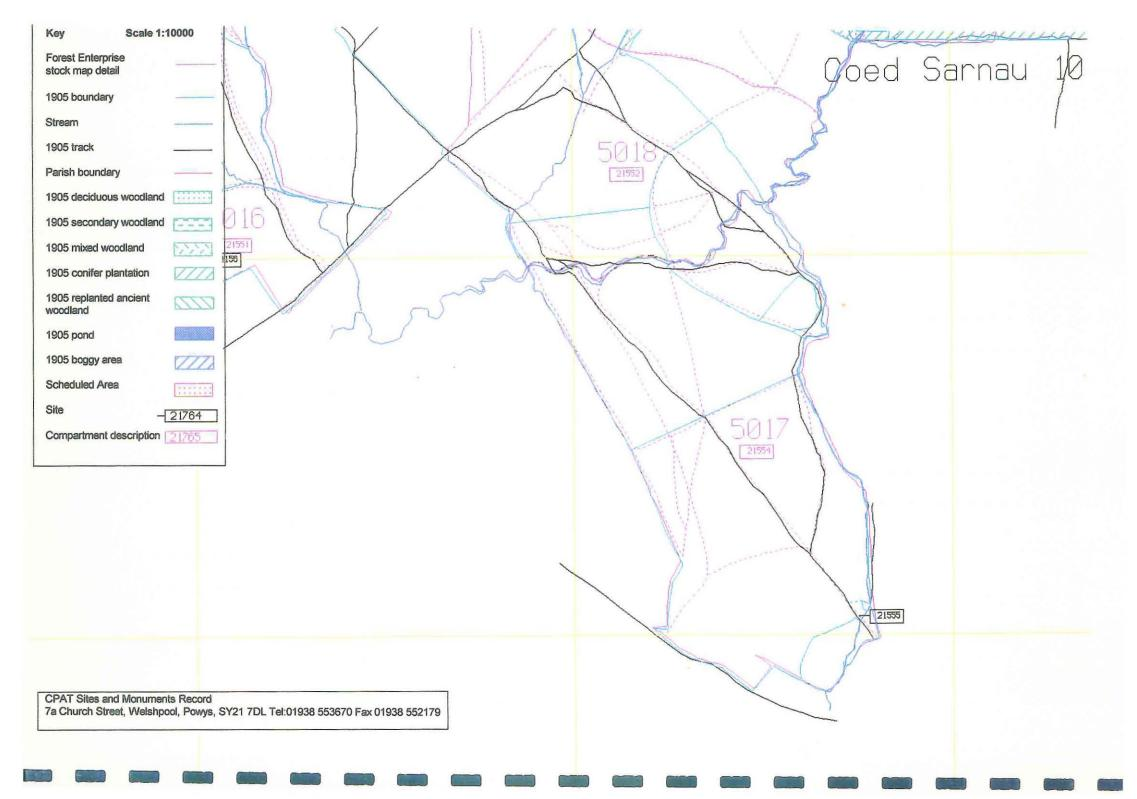


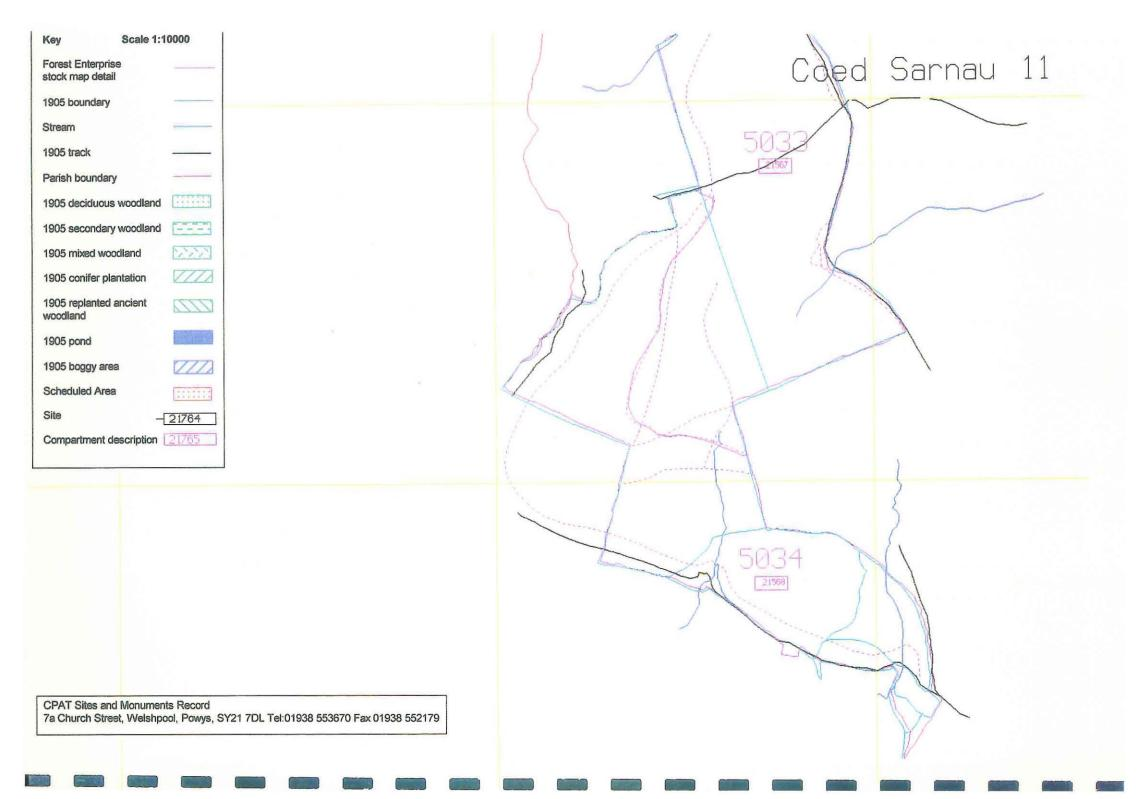


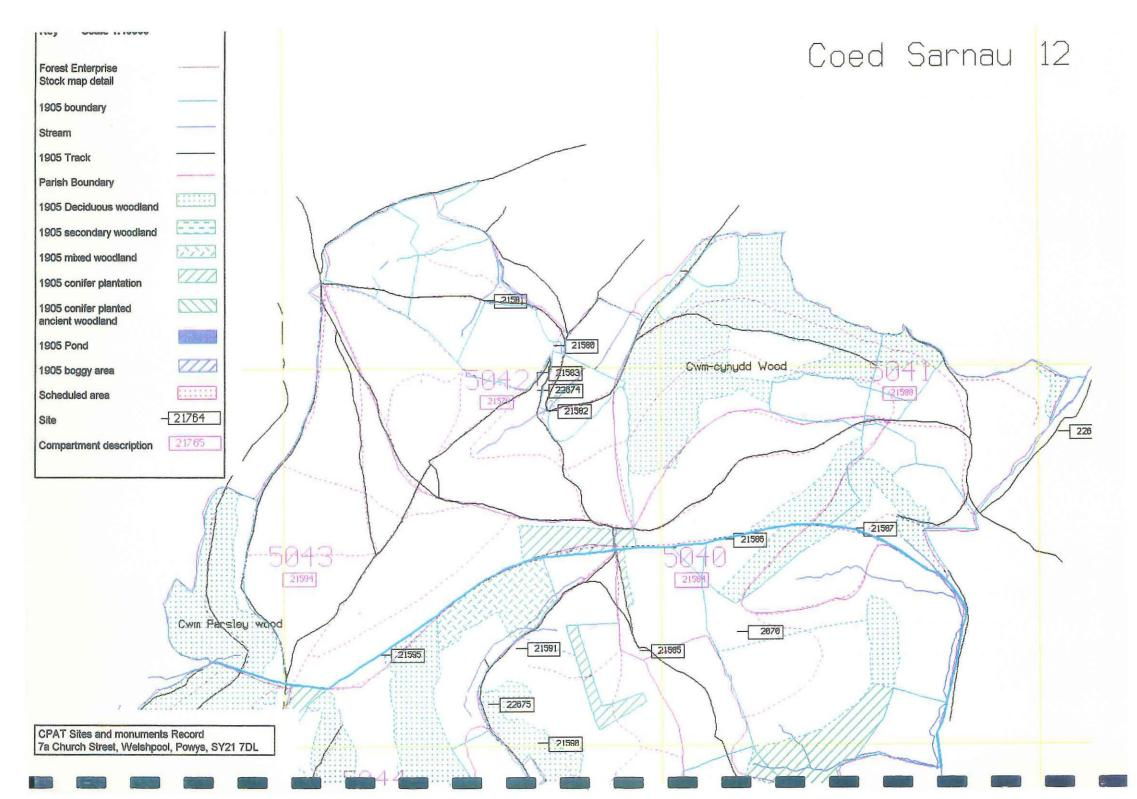


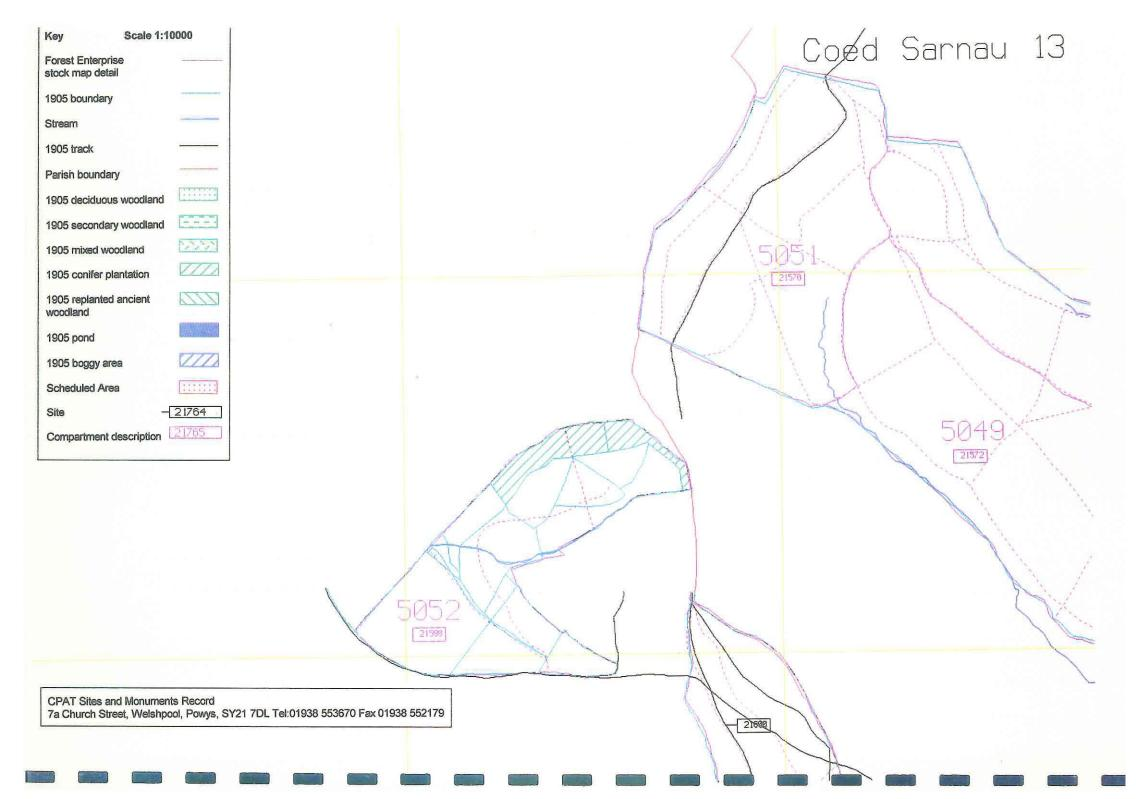


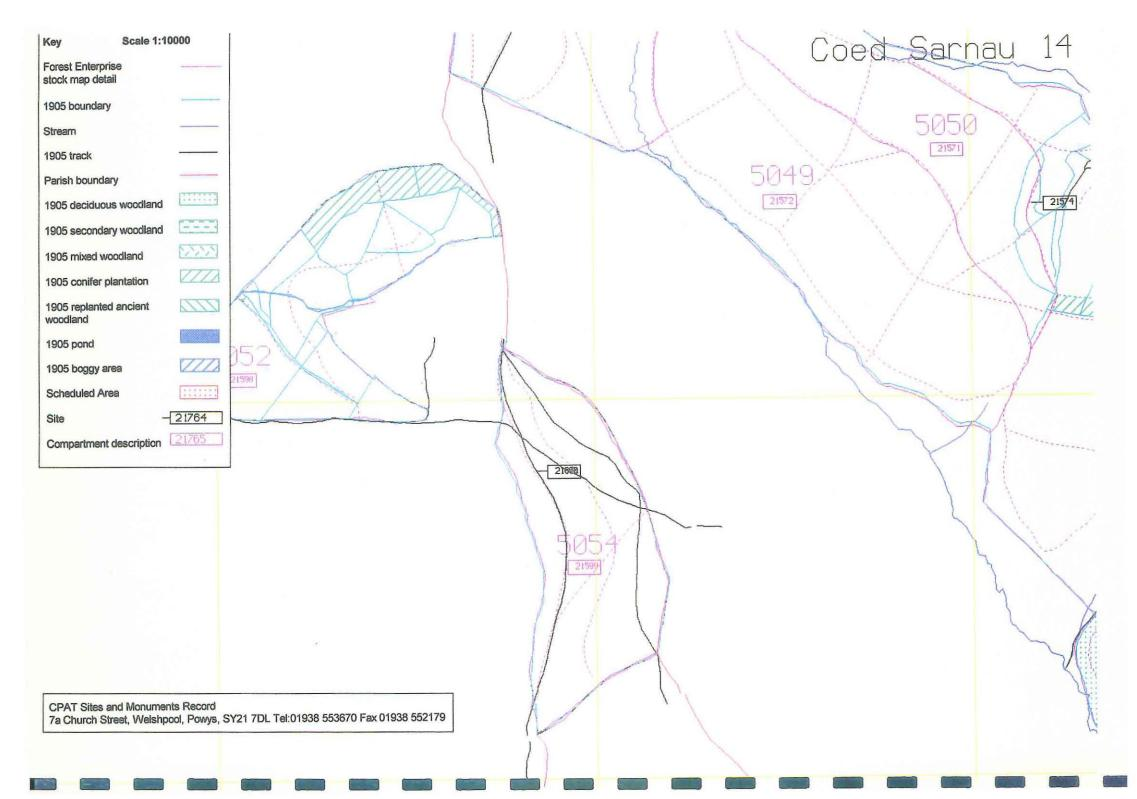


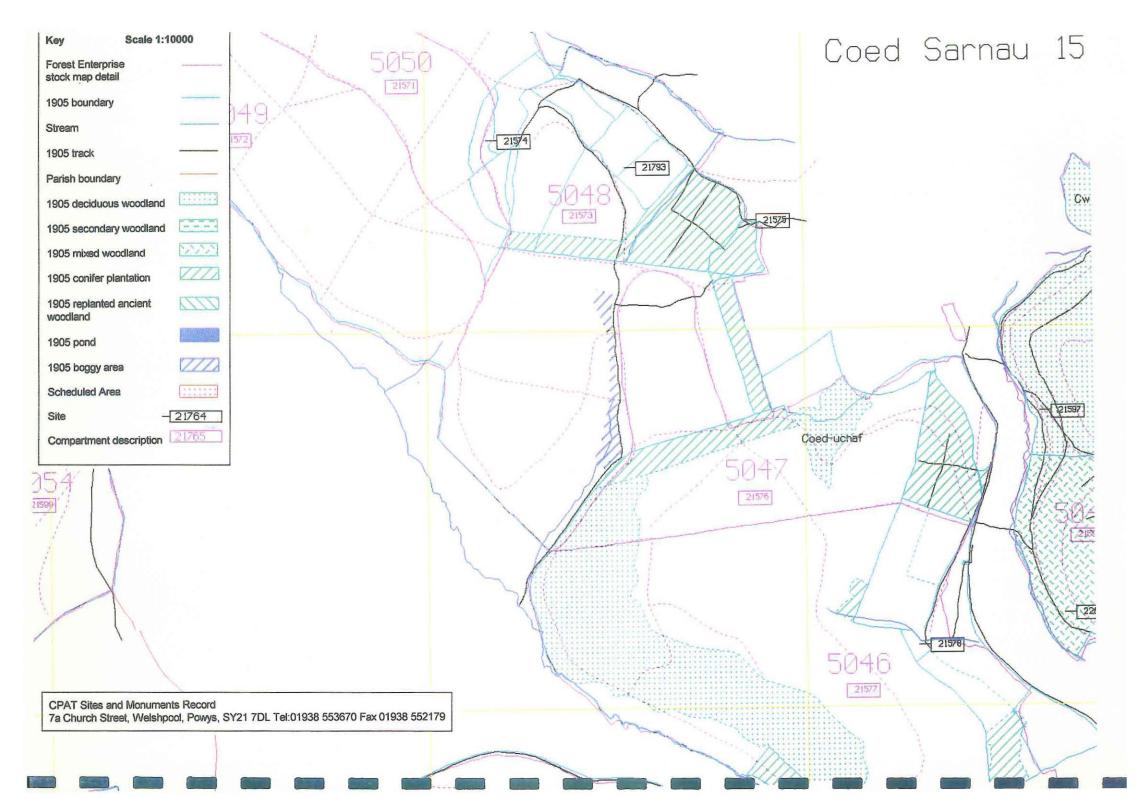


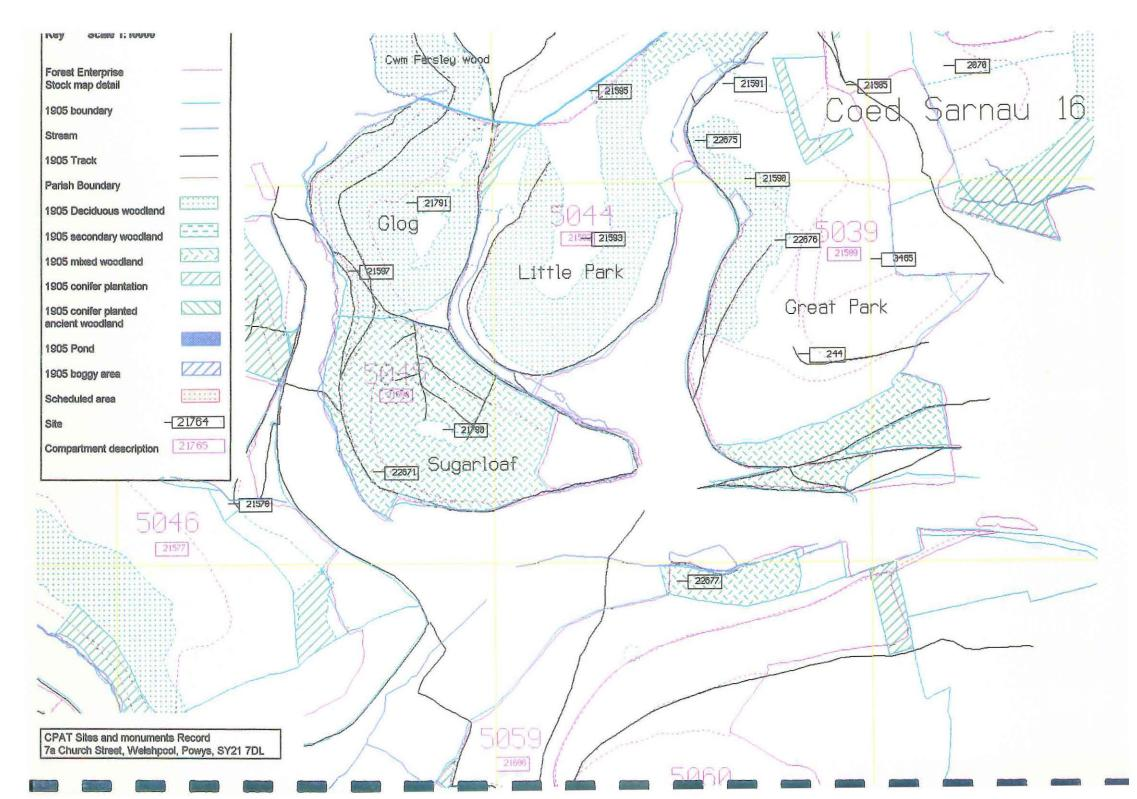


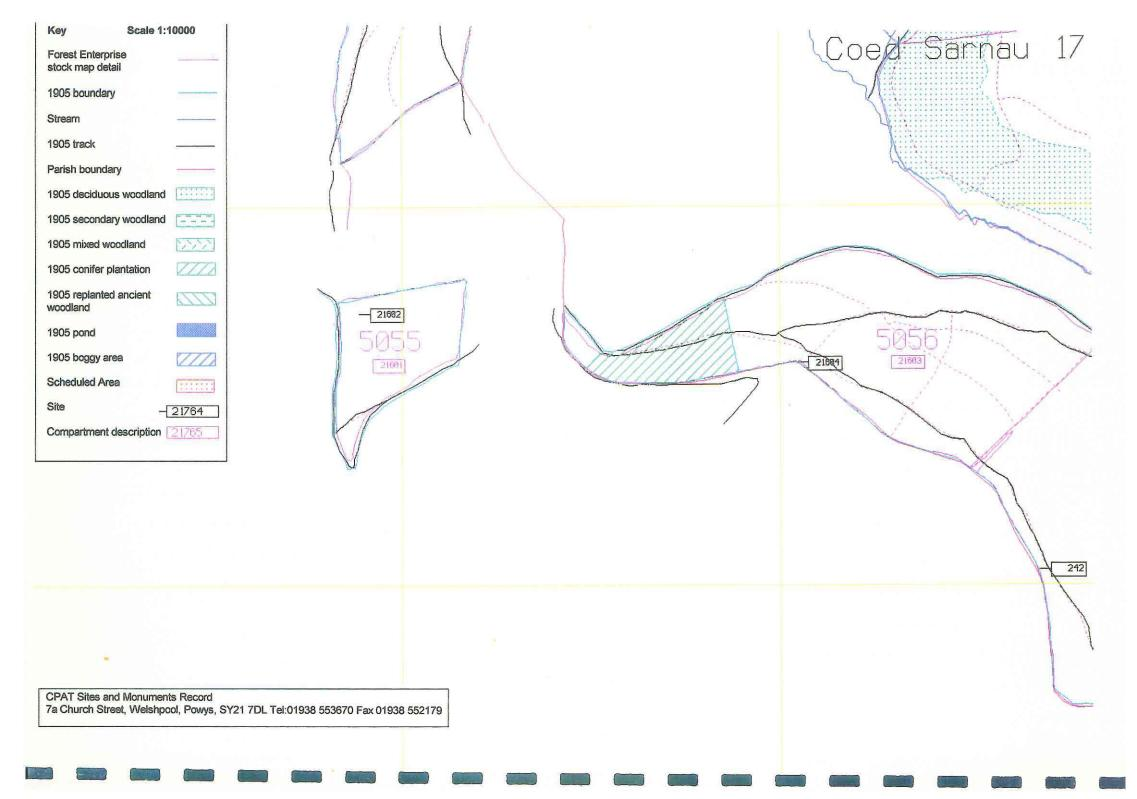


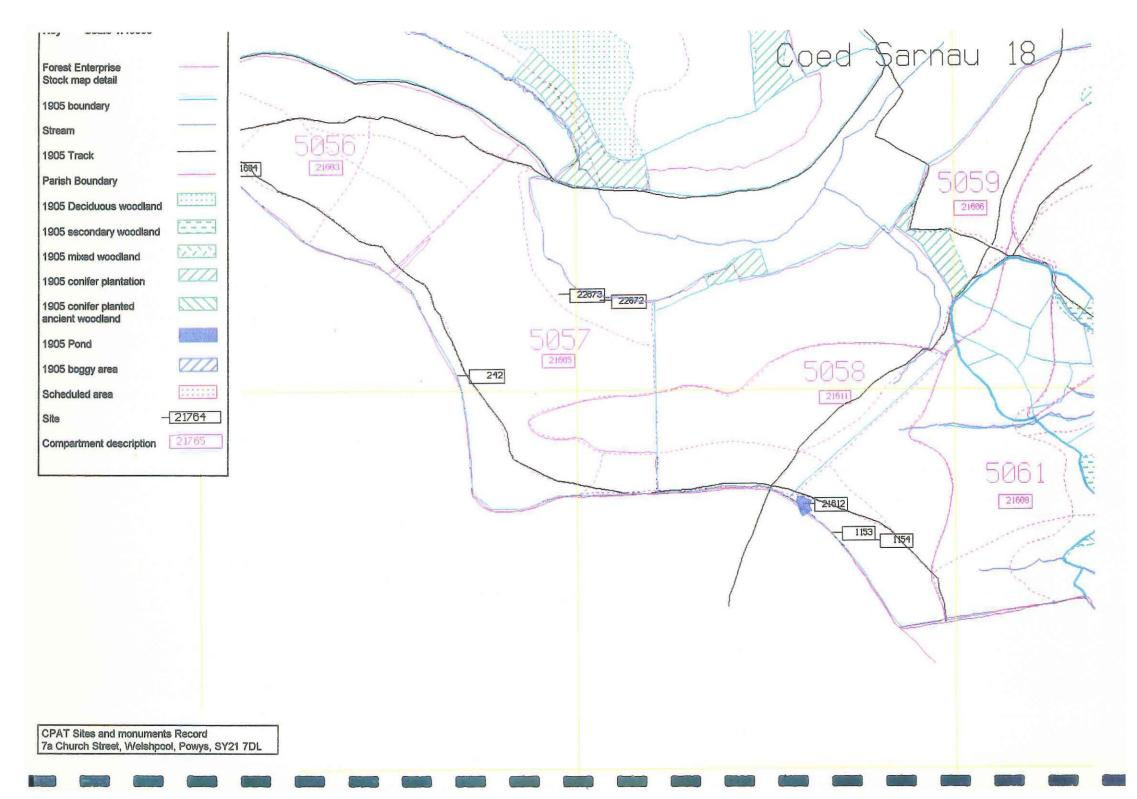


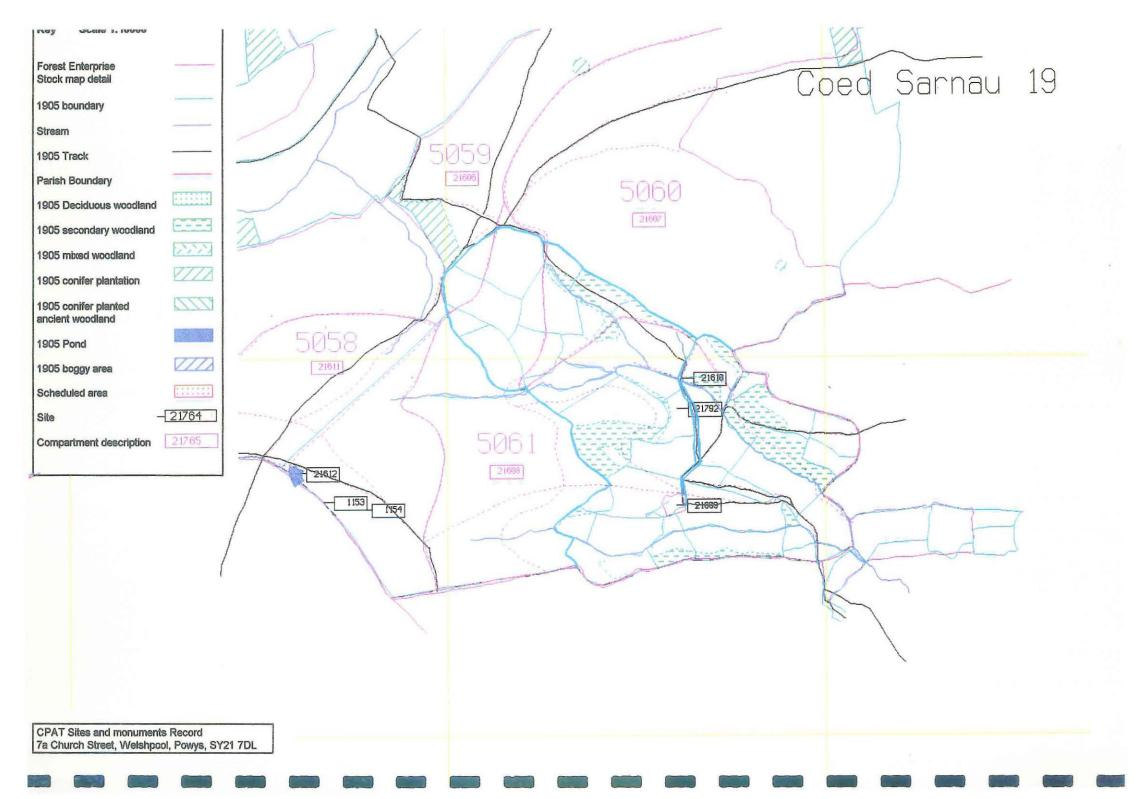


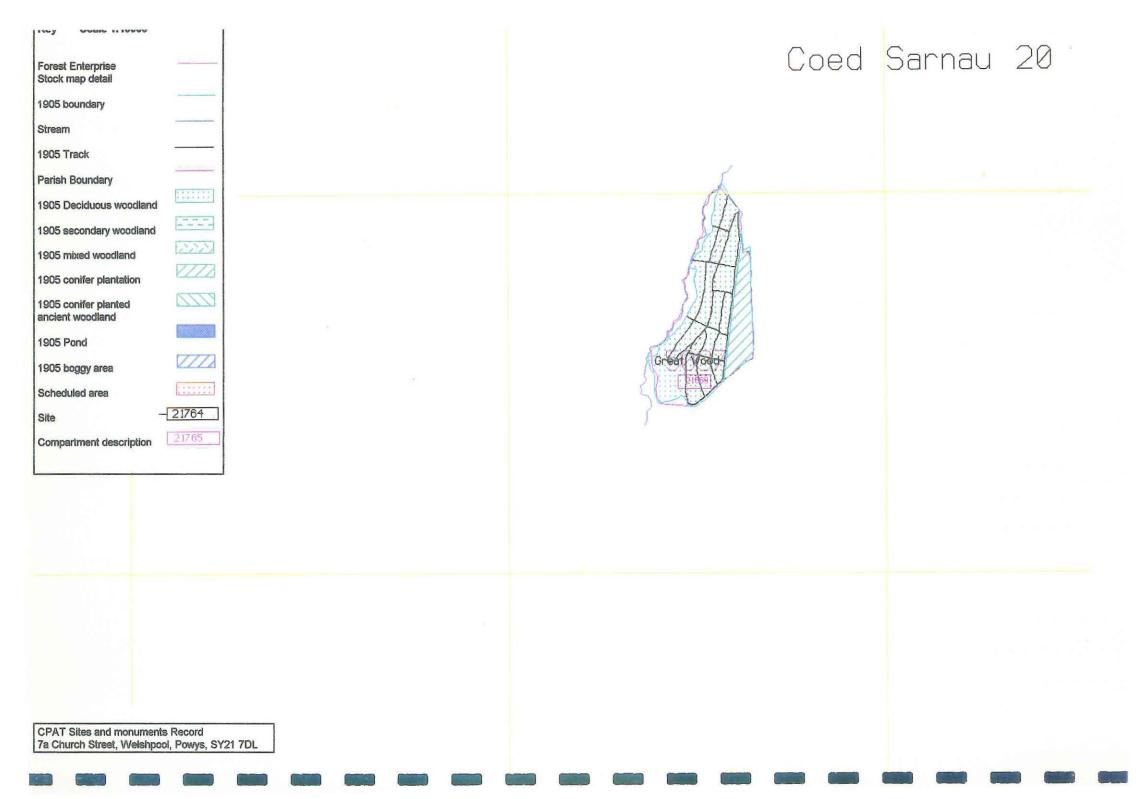


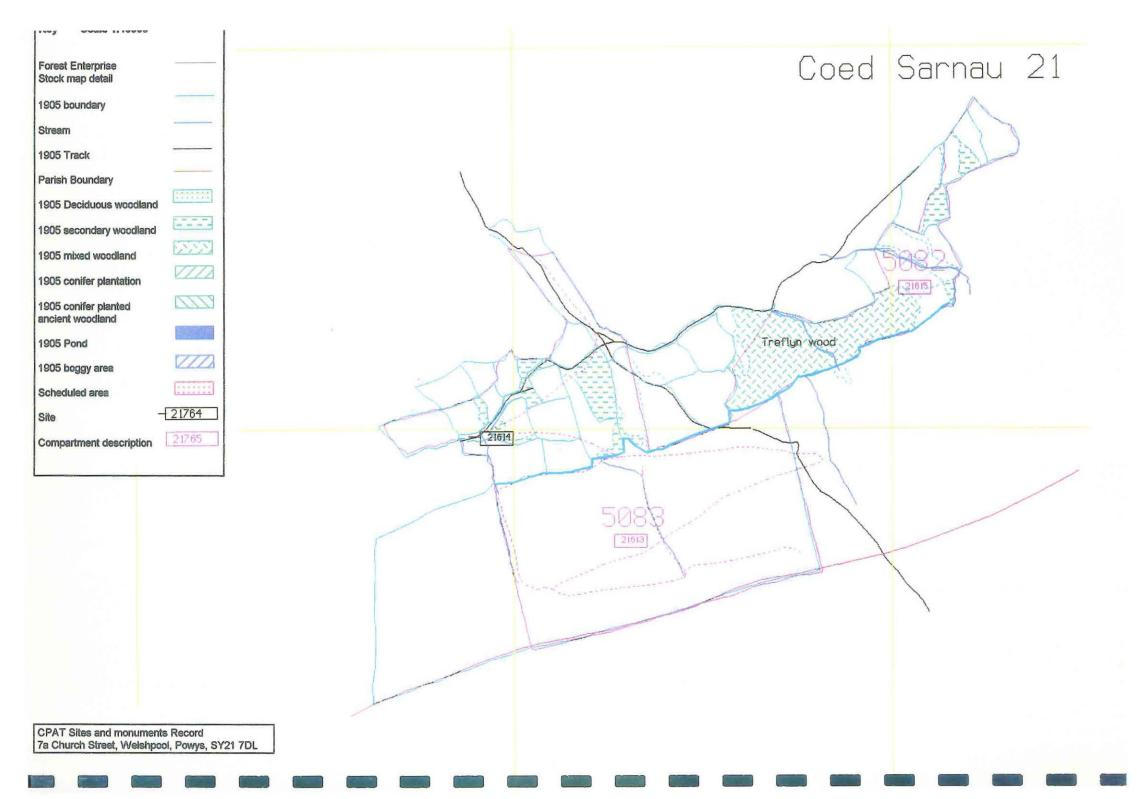












PRN 21531 Coed Sarnau compartment 5001 Compartment Multiperiod

Compartment: 421/5001 NGR SO0536883040

Area of unenclosed rough pasture to the northwest. Improved pasture enclosed in small irregular fields to the southeast (PRN 21795). Parish and county boundary runs around northwestern and southwestern FE legal boundary. The boundary between rough and enclosed land (PRN 21532) crosses the compartment. A boggy area lies in the eastern part.

Condition: Unknown Management: Management Category: Visited:

PRN 21532 Pabyll'wyd-ganol boundary bank Boundary marker Medieval

Compartment: 421/5001 NGR SO0541882879

Substantial boundary bank which lies on the former boundary between rough and improved ground. The bank in the eastern part of the compartment is followed by a trackway.

Condition:

Bank survives to c.1m high. Occasional broadleaves lie on the bank. Management: Maintain in present condition. Management Category: C Visited: 18/06/96

PRN 21533 Llyn-dwr Hill boundary stone Boundary marker

Post medieval

Compartment: 421/5001 NGR SO0504883245

A series of stones lying on or close to the FE legal boundary and on the parish and old county boundary. 5 single stones which appear to have been removed from the adjacent fields during ploughing.

Condition: Stones survive lying on ground. Management: Management Category: D Visited: 18/06/96

PRN 21534 Coed Sarnau compartment 5003 Compartment Multiperiod

421/5003 Compartment: NGR SO0560782467

Former rough pasture to the east and improved to the west. Enclosed in large and regular fields.

Condition: Unknown Management: Management Category: Visited:

PRN 21535 Coed Sarnau compartment 5005 Multiperiod Compartment

421/5005 Compartment: NGR SO0366281218

Area of former rough pasture. A single straight boundary runs through the northern part of the compartment. Parts of the north are boggy. An area of improved pasture in small irregular fields associated with Cwm-craig (PRN 21536) lies in the south

Condition: Unknown Management: Management Category: Visited:

PRN 21536 Cwm Graig Farmstead

Post medieval

421/5005 Compartment: NGR SO0346880637

Former farmstead marked on OS 1905 map. Survives as at least two distinct buildings constructed from rounded stones. Farmstead is set within its own fields which are smaller and more irregular than the surrounding field systems. Surrounded by broadleaves including sycamore, rowan and hawthorn.

Condition:

Survives as ruin with walls surviving to c. 1.5m high.

Management:

Avoid use of machinery across platform. Clear as necessary during harvesting and do not restock. See also detailed recommendations in report 1996. Management Category: B

Visited: 18/06/96

PRN	21537	Coed Sarnau compartment 5006	
Compart	ment	Multiperiod	

421/5006 Compartment: NGR SO0403481206

Largely rough pasture and furze enclosed in large and regular fields, apart from the southern part which is improved pasture enclosed in small but regular fields.

Condition: Unknown Management: Management Category: Visited:

PRN 21538 Coed Sarnau compartment 5012 Multiperiod Compartment

421/5012 Compartment: NGR S00005977920

Former area of rough pasture enclosed in large and regular fields. A shelter belt in the southern part. The parish boundary lies on the stream which forms the northwestern boundary.

Condition: Unknown Management: Management Category: Visited:

Forest Enterprise Archae Clwyd-Powys Archaeologica		Coed Sarnau
PRN 21539 Coed Sarn Compartment	au compartment 5013 Multiperiod	Compartment: 421/5013 NGR SO0075777999
	ire in large and regular fields. Smaller irregular fields the eastern part of the compartment.	(part of PRN 21794) on the
Condition: Unknown Management: Management Category: Visited:		
PRN 21540 Coed Sarn Compartment	au compartment 5014 Multiperiod	Compartment: 421/5014 NGR SO0146978373
Area of former unenclosed roug regular field.	gh pasture except the northwestern corner which was	improved pasture in a large and
Condition: Unknown Management: Management Category: Visited:		
PRN 20618 Prysgduor House	Post medieval	Compartment: 421/5014 NGR SO0125078210
Condition: Management: Management Category: C Visited:		
PRN 21541 Coed Sarn Compartment	au compartment 5015 Multiperiod	<i>Compartment:</i> 421/5015 <i>NGR</i> SO0134077539
Area of unenclosed rough past quarries	ure. Conifer shelter belts on the northern edge of the	compartment. A number of small
Condition: Unknown Management: Management Category: Visited:		
PRN 21542 Pistyll pon Pond	d Unknown	Compartment: 421/5015 NGR SO0156177704
Small pond shown on OS 1905	i map.	
Condition: Survives as a boggy area in f Management: Remove trees during harvest Management Category: D Visited: 05/06/96	orest where conifers have failed. ing and do not restock.	

Forest Enterprise Archaeological Survey 1996 Clwyd-Powys Archaeological Trust	Coed Sarnau
PRN 21543 Pistyll Quarry VI Quarry Post medieval	Compartment: 421/5015 NGR SO0126477248
Quarry shown on 1905 OS map.	
Condition: Unknown Management: Management Category: Not evaluated Visited:	
PRN 21544 Pistyll quarry IV Quarry Post medieval	Compartment: 421/5015 NGR SO0159377445
Quarry shown on 1905 OS map.	
Condition: Unknown Management: Management Category: Not evaluated Visited:	
PRN 21545 Pistyll Quarry V Quarry Post medieval	Compartment: 421/5015 NGR SO0110676966
Quarry shown on OS 1905 map	
Condition: Unknown Management: Management Category: Not evaluated Visited:	
PRN 22717 Pistyl Quarry I (dis) Quarry Post medieval ?	<i>Compartment:</i> 421/5015 <i>NGR</i> SO0189277606
Quarry shown on modern OS map	
Condition: Management: Management Category: Not evaluated Visited:	
PRN 22718 Pistyll Quarry II (Disused) Quarry Post medieval ?	Compartment: 421/5015 NGR SO0162777398
Quarry. Re-used by FE.	
Condition: Quarry re-used by FE Management: Management Category: Not evaluated Visited:	

Quarry	Post medieval ?	NO	GR SO0135277126	
Former quarry.				
Condition: Management: Management Category: Visited:	Not evaluated			
PRN 21551 Coec Compartment	I Sarnau compartment 5016 Multiperiod	N	<i>Compartment:</i> GR SO0098976500	421/5016
Formerly rough pasture e	enclosed in large and regular fields.			
Condition: Unknown Management: Management Category: Visited:				
PRN 4156 Wau Barrow cemetery	n Marteg Barrows Bronze Age	N	Compartment: GR SO0100076000	421/5016
Triangular arrangement of PRN 1953 1954 and 345	of three barrows on the verge of Wa 1.	un Marteg common (Williar	ns, J. 1858). Probabl	y refers to
Condition: Management: Establish exact location Management Category: Visited:	n in relation to FE boundary. B			
PRN 4161 Cwm Enclosure	Pistyll Enclosure Prehistoric	N	<i>Compartment:</i> GR SO0103076840	421/5016
	nclosure. On SW facing slope 60m SE. Earthern bank 5m wide 0.7m h		slopes 6m high on W.	Slopes
Condition.				

Condition: Management: Management Category: C Visited:

PRN 21554 Coed Sarnau compartment 5017 Compartment Multiperiod

Forest Enterprise Archaeological Survey 1996

22719 Pistyl Quarry III (dis)

Clwyd-Powys Archaeological Trust

PRN

Rough pasture enclosed in large and regular fields.

Condition: Unknown Management: Management Category: Visited: Compartment: 421/5017 NGR SO0240475468

Compartment: 421/5015 NGR SO0135277126 Forest Enterprise Archaeological Survey 1996 Clwyd-Powys Archaeological Trust **Coed Sarnau**

PRN 21555 Ty Nicholas House Post medieval

Small house marked on 1905 OS map.

Condition: Survives as ruins (FE) Management: Management Category: Not evaluated Visited:

PRN 21552 Coed Sarnau compartment 5018 Compartment Multiperiod Compartment: 421/5018 NGR SO0214076255

Compartment:

NGR SO0215177289

421/5019

Area of rough pasture enclosed in large fields. The curving boundary in the east of the compartment may be of older date and associated with field systems attached to Old Waun.

Condition: Unknown Management: Management Category: Visited:

PRN 21548 Coed Sarnau compartment 5019 Compartment Multiperiod

Largely unimproved rough pasture enclosed in large and regular enclosures, except the area around Berries (PRN 2060) which is improved pasture enclosed in small irregular fields. Berries is called Burrows on the tithe map, so it is possible that pillow mounds survive in the compartment. Conifer shelter belts also planted on the eastern part of the compartment.

Condition: Unknown Management: Management Category: Visited:

PRN 2060 Berries Farmstead

Post medieval

Compartment: 421/5019 NGR SO0217077550

Site shown on 1905 OS map and named Berries. Called Burrows on the 1839 tithe map and 1st edition of OS map which may suggest it is associated with rabbit farming. A complex of platforms survive.

Condition:

A number of platforms are visible. Management: Site should be cleared during harvesting and the subject of further archaeological investigation. See detailed recommendations in report 1996. Management Category: B Visited: 14/05/96

Compartment: 421/5017 NGR SO0275075049

Forest Enterprise Archaeological Survey 1996 Coed Sarna Clwyd-Powys Archaeological Trust				Sarnau	
PRN Well	21549	Berries well	Post medieval	<i>Compartment:</i> NGR SO0203477507	421/5019
Well marke	ed on 19	005 OS map. Su	pplies Berries (PRN 2060)		
Condition: Unknowr Manageme Manageme Visited:	ent:	<i>gory:</i> Not evalu	ated		
PRN Compartm		Coed Sarnau	compartment 5020 Multiperiod	Compartment: NGR SO0237478250	421/5020
Area of rou	igh past	ure enclosed in	large and regular fields.		
Condition: Unknowr Manageme Manageme Visited:	ent:	gory:			
<i>PRN</i> Structure	2061	Cwm Llygod I	Hafod Medieval ?	<i>Compartment:</i> NGR SO0256078620	421/5020
			NNE-SSW. 5.5m wide. Annexe 3.7m long at S end occupied before FE took land (FE).	. Site shown on 1905 6"s	eries as
Condition: Stone wa Manageme Manage Visited: 18	ent: in open ent Cate		Jh.		
PRN Compartm		Coed Sarnau	compartment 5021 Multiperiod	Compartment: NGR SO0274777838	421/5021
Area of rough pasture enclosed in large and regular fields. The stream which passes through the southern part of the compartment flows through a boggy area.					
Condition: Unknown Manageme Manageme Visited:	ent:	gory:			
PRN Compartmo		Coed Sarnau	compartment 5022 Multiperiod	Compartment: NGR SO0274976784	421/5022
Partly improved and partly rough pasture. Enclosed in large and regular fields. Generally the rough pasture is to the west. Former conifer shelter belt runs through the compartment.					
Condition: Unknown Manageme Manageme	ont:	gory:			

29/07/96 - Report 191, CPAT Sites and Monuments Record 7a Church Street, Welshpool, Powys, SY21 7DL Tel: 01938 553670 Fax 01938 552179

Visited:

Clwyd-Powys Arch	naeological Tr	ust			
PRN 21557 C Compartment	Coed Sarnau o	ompartment 5024 Multiperiod		Compartment: NGR SO0396177312	421/5024
Rough pasture enclo	osed in large ar	d regular fields. A boggy a	rea in the northeast.		
Condition: Unknown Management: Management Catego Visited:	ory:				
PRN 4456 E Boundary marker ?	Brondre Fawr	Hill Stone Post medieval		Compartment: NGR SO0446077480	421/5024
Recumbant partially	buried stone.	0.48m by 0.38m. Probably	y boundary stone (Llana	nno-Abbeycwmhir parisł	nes).
Condition: Management: Establish exact loc Management Catego Visited:		n to FE boundary.			
PRN 21556 C Compartment	Coed Sarnau o	ompartment 5025 Multiperiod		Compartment: NGR SO0388577902	421/5025
Rough pasture enclo west.	osed in large re	gular fields to the east. Sm	aller regular fields of im	proved pasture and furz	e to the
Condition: Unknown Management: Management Catego Visited:	ory:				
PRN 21559 C Compartment		ompartment 5026 Multiperiod		Compartment: NGR SO0540276720	421/5026
Former rough pastur related to the fields a		ssed by two boundaries. T er Dolau Farm.	he one in the south is c	urvilinear, and appears t	o be
Condition: Unknown Management: Management Catego Visited:	ory:				
PRN 21558 E Quarry	3wlch-y-sarna	u hill gravel pit Post medieval		Compartment: NGR SO0483777009	421/5026
Gravel pit shown on	1904 OS map				
Condition: Unknown Management: Management Catego Visited:	ory: Not evalua	ted			

Coed Sarnau

Forest Enterprise Archaeological Survey 1996

Forest Enterprise Archaeological Survey 1996 Clwyd-Powys Archaeological Trust			
PRN 21553 Coed Sarnau compartment 5027 Compartment Multiperiod	Compartment: 421/5027 NGR SO0530977307		
Former rough pasture and furze crossed by a single boundary bank.			
Condition: Unknown Management: Management Category: Visited:			
PRN 22723 Red Lion Hill Quarry (dis) Quarry Post medieval ?	Compartment: 421/5027 NGR SO0517977326		
Former quarry.			
Condition: Management: Management Category: Not evaluated Visited:			
PRN 21560 Coed Sarnau compartment 5028 Compartment Multiperiod	Compartment: 421/5028 NGR SO0575777310		
Area of rough pasture. A single boundary runs through the compartment.			
Condition: Unknown Management: Management Category: Visited:			
PRN 21561 Coed Sarnau compartment 5029 Compartment Multiperiod	Compartment: 421/5029 NGR SO0618877131		
Unenclosed rough pasture to the west. Smaller irregular fields of improved pasture Lion. The former common land boundary runs through the compartment, and there belts.			
Condition: Unknown Management: Management Category: Visited:			
PRN 21562 Old House Piece House Post medieval	Compartment: 421/5029 NGR SO0634577418		

Place name on 1843 tithe map.

Condition: Unknown Management: Management Category: Not evaluated Visited:

Forest Enterprise Archaeological Survey 1996 Clwyd-Powys Archaeological Trust	Coed	Sarnau
PRN 21563 Coed Sarnau compartment 5030 Compartment Multiperiod	Compartment: NGR SO0666477272	421/5030
Area of improved pasture enclosed in large semi-regular fields with a number of coni	fer shelter belts.	
Condition: Unknown Management: Management Category: Visited:		
PRN 21564 Red Lion Enclosure Enclosure Post medieval	Compartment: NGR SO0661077352	421/5030
Small enclosure marked on 1904 OS map which probably represents a stock pen.		
Condition: Unknown Management: Management Category: Not evaluated Visited:		
PRN 21565 Coed Sarnau compartment 5031 Compartment Multiperiod	Compartment: NGR SO0661876706	421/5031
Improved pasture enclosed in small and regular fields. Some enclosed rough pasture belts.	also. A number of conife	er shelter
Condition: Unknown Management: Management Category: Visited:		
PRN 21566 Red Lion school School Modern	Compartment: NGR SO0681576817	421/5031
School marked on 1904 OS map. Probably lies just outside the FE boundary.		
Condition: Unknown Management: Management Category: Not evaluated Visited:		
PRN 21567 Coed Sarnau compartment 5033 Compartment Multiperiod	Compartment: NGR SO0573275819	421/5033
Area of unenclosed rough pasture.		
Condition: Unknown Management: Management Category: Visited:		

PRN 21568 Coed Sarnau compartment 5034 Compartment

Multiperiod

421/5034 Compartment: NGR S00557474884

Former rough and unenclosed pasture, except the southern end which was improved pasture and deciduous woodland enclosed within small and irregular fields associated with Croft-yr-onnen.

Condition:	
Unknown	
Management	tr.
Management	Category:
Visited:	

PRN 21569 Coed Sarnau compartment 5037 Compartment Multiperiod

Compartment: 421/5037 NGR SO1054574694

Compartment: NGR SO0585971812 421/5039

Former deciduous woodland known as Great Wood. Crossed by a number of rides. A conifer plantation on the eastern side.

Condition: Unknown Management: Management Category: Visited:

PRN 21589 Coed Sarnau compartment 5039 Compartment Multiperiod

Part of Abbey Cwmhir Great Park. Consists of rough pasture with large stands of unenclosed deciduous woodland. The southern end lies outside the Great Park and is mixed woodland enclosed in regular and large boundaries. A conifer shelter belt in the north. A number of quarries in the compartment.

Condition: Unknown Management: Management Category: Visited:

244 Fowler's Cave PRN Medieval Quarry

421/5039 Compartment: NGR SO0580971550

Quarried outcrop of rock to the north-east of Abbeycwmhir monastery and situated within the Great Park. Remains of quarry, possibly used in construction of monastery.

Condition: Survives as guarry, with no obviously recent extraction. Management: Management Category: D Visited: 11/02/96

PRN 3465 Abbey Cwm-hir Great Park Landscape Medieval

421/5039 Compartment: NGR SO0600071800

Traditiional site of park said to have existed at Abbeycwmhir. Granted by abbey to the Mortimers between 1246 and 1282 (OS 1964). Note also names Little Park (SO05257185) and Tyfaenor Park

Condition: Management: Management Category: A Visited:

29/07/96 - Report 191, CPAT Sites and Monuments Record 7a Church Street, Welshpool, Powys, SY21 7DL Tel: 01938 553670 Fax 01938 552179

Forest Enterprise Archaeological Survey 1996 Coed Sarnau Clwyd-Powys Archaeological Trust				
PRN 21590 Cwm-poeth quarry II Quarry Post medieval	Compartment: 421/5039 NGR SO0567172008			
Quarry marked on 1904 OS map				
Condition: Unknown Management: Management Category: Not evaluated Visited:				
PRN 21591 Cwmpoeth Quarry III Quarry Post medieval	Compartment: 421/5039 NGR SO0561672258			
Old quarry marked on 1904 OS map.				
Condition: Unknown Management: Management Category: Not evaluated Visited:				
PRN 22675 Cwm-poeth Quarry (dis) Quarry Post medieval ?	Compartment: 421/5039 NGR SO0554172110			
Former quarry.				
Condition: Unknown Management: Management Category: Not evaluated Visited:				
PRN 22676 Great Park Quarry (dis) Quarry Post medieval	Compartment: 421/5039 NGR SO0574971851			
Former quarry.				
Condition: Unknown Management: Management Category: Not evaluated Visited:				
PRN 21584 Coed Sarnau compartment 5040 Compartment Multiperiod	Compartment: 421/5040 NGR SO0614472315			
The southern part lies within Abbey Cwm-hir Great Park which consists of rough pasture with few boundaries and large stands of unenclosed deciduous woodland. The boundary of Great Park crosses the compartment from East to West. To the north of the park the landscape was similiar. The southwestern compartment lies on the boundary of Great Park.				
Condition: Unknown Management: Management Category: Visited:				

29/07/96 - Report 191, CPAT Sites and Monuments Record 7a Church Street, Welshpool, Powys, SY21 7DL Tel: 01938 553670 Fax 01938 552179

Visited:

PRN 2070 Waun Gaseg Enclosure Enclosure Medieval

Enclosure (RCAHMW archive) Unlocated. Site under dense afforestation (OS 1976)

Condition: Management: Management Category: E Visited:

PRN	21585	Abbey Cwm-hir Great Park Shed
Building		Post medieval

Remains of the Great Park Shed. Certainly post-medieval in date, but could be earlier and associated with the medieval use of the Great Park. Probably used as keeper's lodge.

Condition: Survives as ruins. Walls barely visible, up to 0.5m in height. Management: See detailed recommendations in report 1996. Management Category: B Visited: 11/04/96

PRN 21586 Great Park boundary Boundary marker Medieval

Boundary of the Great Park as defined on the Tithe map within compartment 5040.

Condition: Unknown Management: Management Category: Not evaluated Visited:

PRN 21588 Coed Sarnau compartment 5041 Compartment Multiperiod

Partly deciduous woodland known as Cwm-cynydd wood, partly rough pasture enclosed in large irregular fields, the eastern part of which was known as Bank Stile. Stands of unenclosed deciduous woodland. Small parcels of improved pasture to the northeast of Cwm-cynydd wood. The southern part lies within Abbey Cwm-hir Great Park.

Condition: Unknown Management: Management Category: Visited:

PRN 21587 Abbey Cwm-hir Great Park boundary Boundary marker Medieval

Boundary bank of Great Park within compartment 5041

Condition: Unknown Management: Management Category: Not evaluated Visited: Compartment: 421/5041 NGR SO0650672569

Compartment: 421/5040 NGR SO0616272542

Compartment:

NGR SO0650572980

Coed Sarnau

421/5040

421/5041

Compartment: 421/5040 NGR SO0620072300

Compartment:

NGR SO0594372251

Forest Enterprise Archaeological Survey 1996 Coed Sar Clwyd–Powys Archaeological Trust			
PRN 22678 Cwmcringlyn Quarry (dis) Quarry Post medieval ?	Compartment: 421/5041 NGR SO0705372825		
Former quarry.			
Condition: Management: Management Category: Not evaluated Visited:			
PRN 21579 Coed Sarnau compartment 5042 Compartment Multiperiod	Compartment: 421/5042 NGR SO0553572981		
Unenclosed rough pasture and furze to the south and west, part of Cwm-cynydd ba small and irregular fields associated with Cwm-cynydd to the north and east. Cross	nk. Improved pasture enclosed in sed by a number of footpaths.		
Condition: Unknown Management: Management Category: Visited:			
PRN 21580 Cwm-cynydd Farmstead Post medieval	Compartment: 421/5042 NGR SO0571973059		
Farmstead shown on 1904 OS map. A substantial farm which was occupied shortly of house and outbuildings.	y before FE took over land.Consists		
Condition: Survives in ruins, but most elements still visible. Walls survive in places up to 2.5 Management: Avoid use of heavy machinery. Remove any trees which threaten stability of site. Management Category: C Visited: 11/04/96			
PRN 21581 Cwm-cynydd bridge I Bridge Post medieval	Compartment: 421/5042 NGR SO0553373180		
Possible site of bridge or culvert marked on 1904 OS map.			
Condition: Unknown Management: Management Category: Not evaluated Visited:			
PRN 21582 Cwm-cynydd bridge ll Bridge Post medieval	Compartment: 421/5042 NGR SO0569972886		
Possible site of bridge or culvert marked on 1904 OS map.			
Condition: Unknown Management: Management Category: Not evaluated Visited:			

Forest Enterprise Archaeological Survey 1996 Clwyd-Powys Archaeological Trust		Coed	Sarnau
PRN 21583 Cwm-cynydd well Well Post medieval		Compartment: SO0569372948	421/5042
Site of well marked on 1904 OS map			
Condition: Unknown Management: Management Category: Not evaluated Visited:			
PRN 22674 Cwmcynydd Quarry I (dis) Quarry Post medieval ?		Compartment: SO0567572941	421/5042
Former quarry.			
Condition: Unknown Management: Management Category: Not evaluated Visited:			
PRN 21594 Coed Sarnau compartment 5043 Compartment Multiperiod		Compartment: SO0514372548	421/5043
Largely unenclosed rough pasture and furze. To the west deciduous woodland know boundary of Abbey Cwm-hir Little Park (PRN 21593) lies just within the southwestern stand lies in the eastern part.			
Condition: Unknown Management: Management Category: Visited:			
PRN 21595 Little Park boundary Boundary marker Medieval		Compartment: SO0525572243	421/5043
Boundary of Little Park where it lies within compartment 5043			
Condition: Unknown Management: Management Category: Not evaluated Visited:			
PRN 21592 Coed Sarnau compartment 5044 Compartment Multiperiod		Compartment: SO0523971914	421/5044
Compartment corresponds closely with the former Abbey Cwm-hir Little Park (PRN 2 of deciduous woodland with rough pasture. Conifer stands in the north.	21593).	Large unenclosed	l stands
Condition: Unknown			

Unknown Management: Management Category: Visited:

Forest Enterprise Archaeological Survey	1996
Clwyd-Powys Archaeological Trust	

Coed Sarnau

Ciwya-P	owys Archaeological T	Tust		
PRN Park	21593 Abbey Cwm-	hir Little Park Medieval	Compartment: 421/5044 NGR SO0523471859	
	ociated with Abbey Cwm ss the park, often crossin	-hir. It is crossed by rides, which generally follow to generally follow the contours.	he contours, and holloways which	
Managen Remove	es and holloways survive			
PRN Compartr	21596 Coed Sarnau ment	compartment 5045 Multiperiod	Compartment: 421/5045 NGR SO0474971624	
	leciduous woodland with Sugarloaf (PRN 21790).	rough pasture. The northern part known as The G	log (PRN 21791), the southern as	
Condition Unknow Managen Managen Visited:	vn			
PRN Pit	21597 The Glog san	dpits Post medieval	Compartment: 421/5045 NGR SO0461971777	
Sandpits	marked on 1903 OS ma	p		
Condition Unknow Managen Managen Visited:	vn	uated		
PRN Quarry	22671 Sugar Loaf Q	uarry (dis) Post medieval ?	Compartment: 421/5045 NGR SO0468171243	
Former q	uarry.			
Condition Managem Managem Visited:		uated		
PRN Compartr		compartment 5046 Multiperiod	<i>Compartment:</i> 421/5046 NGR SO0407371043	
woodland	I while the slopes on the	on the Wenallt. The slopes of the Wenallt to the so eastern side were covered by rough pasture with is		

Condition: Unknown Management: Management Category: Visited:

29/07/96 - Report 191, CPAT Sites and Monuments Record 7a Church Street, Welshpool, Powys, SY21 7DL Tel: 01938 553670 Fax 01938 552179

the east enclosed in small regular fields, with a single stand of conifers.

Forest Enterprise Archaeological Survey 1996 Clwyd-Powys Archaeological Trust

PRN 21578 Wenallt quarry Quarry Post medieval

Quarry marked on OS 1903 map

Condition: Unknown Management: Management Category: Not evaluated Visited:

PRN 21576 Coed Sarnau compartment 5047 Compartment Multiperiod

Largely former rough pasture with isolated trees. Conifer shelter belts also, and an area of deciduous woodland known as Coed-uchaf. The eastern part of the compartment was enclosed in small regular fields, one of which consisted of a small conifer plantation.

Condition: Unknown Management: Management Category: Visited:

PRN 21573 Coed Sarnau compartment 5048 Multiperiod Compartment

To the south former open rough pasture. To the north small irregular fields associated with Cwm-y-Geifr (PRN 21793). Also a conifer plantation known as Cwm-y-Geifr.

Condition: Unknown Management: Management Category: Visited:

PRN 21574 Cwm Lleyest Post medieval House

Site of house shown on 1839 tithe map.

Condition: FE road crosses site location Management: Management Category: E Visited: 18/06/96

PRN 21575 Cwm-yr-Geifr Farmstead Post medieval

Former farmstead which largely lies outside FE boundary, but at least one building lies within. Site is ruinous, but there are a number of tree species associated with the site.

Condition: Buildings are recognisable as ruins and platforms. Management: Avoid use of heavy machinery. Remove any trees which threaten stability of site. Do not restock. Management Category: C Visited: 18/06/96

29/07/96 - Report 191, CPAT Sites and Monuments Record 7a Church Street, Welshpool, Powys, SY21 7DL Tel: 01938 553670 Fax 01938 552179

421/5046 Compartment:

421/5047

421/5048

Compartment: 421/5048 NGR SO0316372499

Compartment:

NGR SO0341172154

NGR SO0429571160

421/5048 Compartment: NGR SO0384872284

Compartment:

NGR SO0403571641

PRN 21572 Compartment	Coed Sarnau o	ompartment 5049 Multiperiod			Compartment: SO0269072479	421/5049
Former unenclosed	l rough pasture,	part of Cefn Crin.				
Condition: Unknown Management: Management Categ Visited:	gory:					
PRN 21571 Compartment	Coed Sarnau o	ompartment 5050 Multiperiod			Compartment: SO0284372749	421/5050
		asture apart from the sou ated with Cwm Lleyst (Fi	uthwest which includes the elds are PRN 21793).	e form	er boundary betwe	en
Condition: Unknown Management: Management Categ Visited:	gory:					
PRN 21570 Compartment	Coed Sarnau o	ompartment 5051 Multiperiod			Compartment: SO0201873103	421/5051
		asture known as Cefn Ci I boundary to the northw	rin with a sunken trackway vest.	/ pass	ing from SW-NE.	The
Condition: Unknown Management: Management Categ Visited:	gory:					
PRN 21598 Compartment	Coed Sarnau o	ompartment 5052 Multiperiod			Compartment: SO0120572268	421/5052
Largely improved p on the western and		in small and irregular fie	lds associated with Bwlch	i-cefn∙	-lleian. Conifer she	Iter belts
Condition:						

Condition: Unknown Management: Management Category: Visited:

PRN 21599 Coed Sarnau compartment 5054 Compartment Multiperiod

Forest Enterprise Archaeological Survey 1996

Clwyd-Powys Archaeological Trust

Compartment: 421/5054 NGR SO0199771646

Coed Sarnau

Rough pasture and furze, part of Lan Goch. Enclosed in a single slightly irregular boundary. The parish boundary lies on the southern and western boundaries.

Condition: Unknown Management: Management Category: Visited:

29/07/96 - Report 191, CPAT Sites and Monuments Record 7a Church Street, Welshpool, Powys, SY21 7DL Tel: 01938 553670 Fax 01938 552179

Forest Enterprise Archaeological Survey 1996 Clwyd-Powys Archaeological Trust	Coed Sarnau
PRN 21600 Lan Goch Quarry Quarry Post medieval	Compartment: 421/5054 NGR SO0184571812
Quarry marked on OS 1903 6"series	
Condition: Unknown Management: Management Category: Not evaluated Visited:	
PRN 21601 Coed Sarnau compartment 5055 Compartment Multiperiod	Compartment: 421/5055 NGR SO0200170654
Rough pasture enclosed in single large slightly irregular field. Part of Lan Goch.	
Condition: Unknown Management: Management Category: Visited:	
PRN 21602 Lan Goch Quarry II Quarry Post medieval	Compartment: 421/5055 NGR SO0188770721
Quarry marked on 1903 OS map	
Condition: Unknown Management: Management Category: Not evaluated Visited:	
PRN 21603 Coed Sarnau compartment 5056 Compartment Multiperiod	Compartment: 421/5056 NGR SO0327170680
Unenclosed rough pasture in area known as Creigiau. Stand of conifers called Cwm- compartment.	-yr-og towards the west of the
Condition: Unknown Management: Management Category: Visited:	
PRN 21604 Cwm-yr-og stone Boundary marker Post medieval	Compartment: 421/5056 NGR SO0304770590
Boundary stone marked on parish boundary which lies on FE legal boundary.	
Condition: Unknown Management: Management Category: Not evaluated Visited:	

Forest Enterprise Archaeological Survey 1996 Clwyd-Powys Archaeological Trust	Coed	Sarnau
PRN 21605 Coed Sarnau compartment 5057 Compartment Multiperiod	<i>Compartment:</i> NGR SO0388570105	421/5057
Rough pasture, part of Creigiau. A single boundary runs from N-S across the compa Creigiau Hynod lies towards the west. The western and southern legal boundaries lie		wn as
Condition: Unknown Management: Management Category: Visited:		
PRN 242 Creigiau Hynod Cairn Round barrow Bronze Age	Compartment: NGR SO0368570042	421/5057
Grass covered round cairn constructed of large stones. 22m diameter 1.8m high. Lie	es on FE legal boundary.	
Condition: Intact Management: Avoid use of heavy machinery or any other activity which will damage the structure Management Category: B Visited:	e eg. fences.	
PRN 22672 Creigiau Quarry I (dis) Quarry Post medieval ?	Compartment: NGR SO0406370236	421/5057
Former quarry.		
Condition: Management: Management Category: Not evaluated Visited:		
PRN 22673 Creigiau Hynod Quarry (dis) Quarry Post medieval ?	Compartment: NGR SO0395370253	421/5057
Former quarry.		
Condition: Management: Management Category: Not evaluated Visited:		
PRN 21611 Coed Sarnau compartment 5058 Compartment Multiperiod	Compartment: NGR SO0456469894	421/5058
Unenclosed rough pasture with a single boundary running from SW to NE. Two path southern FE legal boundary lies on the parish boundary.	ways cross the compartn	nent. The
Condition: Unknown Management:		

Management Category: Visited:

Forest Enterprise Archaeological Survey 1996 Clwyd-Powys Archaeological Trust	Coed Sarnau
PRN 1153 Llyn Dwr Cairn Round barrow Bronze Age	Compartment: 421/5058 NGR SO0467069620
Round cairn, base circumference 36.5m, 1.8m high. Constructed of stone and earth. boundary fence.	Bisected by Forestry Commission
Condition:	
Management: Removal of fence would be desirable. Avoid use of machinery over site. Management Category: B Visited: 05/06/96	
PRN 1154 Llyn Dwr Stone Standing stone Bronze Age	Compartment: 421/5058 NGR SO0477069600
Standing stone 0.75m high by 0.45m by 0.45m. Low and pointed. Girth of 1m at bas	e. About 91m from PRN 1153
Condition: Intact, though quite loose in ground. Fenced off by FE. Management: Maintain buffer zone around stone. Management Category: B Visited: 05/06/96	
PRN 21612 Llyn Dwr Pond Unknown	<i>Compartment:</i> 421/5058 NGR SO0459769696
Pond, probably natural, though it lies close to meeting of two paths.	
Condition: Unknown Management: Management Category: D Visited: 18/06/96	
PRN 21606 Coed Sarnau compartment 5059 Compartment Multiperiod	<i>Compartment:</i> 421/5059 NGR SO0540970831
Rough pasture with deciduous woodland. Northern edge of area known as Llywy. Co south. A circular conifer stand lay close to the FE road on the southern side of the co	
Condition: Unknown Management: Management Category: Visited:	
PRN 22677 Mill Quarry (dis) Quarry Post medieval ?	Compartment: 421/5059 NGR SO0548370953
Former quarry.	
Condition: Management: Management Category: Not evaluated Visited:	

29/07/96 - Report 191, CPAT Sites and Monuments Record 7a Church Street, Welshpool, Powys, SY21 7DL Tel: 01938 553670 Fax 01938 552179

Forest Enterprise Archaeological Survey 1996 Clwyd-Powys Archaeological Trust	Coed Sarnau
PRN 21607 Coed Sarnau compartment 5060 Compartment Multiperiod	Compartment: 421/5060 NGR SO0573570423
Largely rough pasture, in area known as Llywy. A circular stand of conifers lies towa compartment and there is a plantation in the northeast. To the southwest is a mixtur deciduous woodland enclosed in small and irregular fields (part of PRN 21792).	
Condition: Unknown Management: Management Category: Visited:	
PRN 21608 Coed Sarnau compartment 5061 Compartment Multiperiod	Compartment: 421/5061 NGR SO0545569751
Largely improved pasture and deciduous woodland in small and irregular fields (PRI bedw. The FE legal boundary follows the parish boundary.	N 21792) associated with Cwm-
Condition: Unknown Management: Management Category: Visited:	
PRN 21609 Cwm-bedw Farmstead Post medieval	<i>Compartment:</i> 421/5061 <i>NGR</i> SO0560769608
Farmstead marked on the OS 1904 map. Still occupied and not owned by FE	
Condition: Still occupied Management: Management Category: Not evaluated Visited: 05/06/96	
PRN 21610 Cwm-bedw Old House and Barn Farmstead Post medieval	<i>Compartment:</i> 421/5061 NGR SO0562569944
Site shown on 1839 tithe map	
Condition: A suitably flat plot of ground next to stream is the only evidence of the site Management: Management Category: D Visited: 18/06/96	
PRN 21615 Coed Sarnau compartment 5082 Compartment Multiperiod	Compartment: 421/5082 NGR SO0198864308
Deciduous wood to the west called Treflyn wood. To the east improved pasture with enclosed in small irreguar fields.	patchy deciduous woodland
Condition: Unknown Management: Management Category: Visited:	

29/07/96 - Report 191, CPAT Sites and Monuments Record 7a Church Street, Welshpool, Powys, SY21 7DL Tel: 01938 553670 Fax 01938 552179

PRN 21613 Coed Sarnau compartment 5083 Compartment Multiperiod

Southern part formerly rough pasture and furze enclosed in large and regular fields. FE legal boundary follows parish boundary on the southern side. The north was formerly improved pasture and deciduous woodland enclosed in small and irregular fields.

Condition: Unknown Management: Management Category: Visited:

PRN 21614 Coed-tew-uchaf Farmstead Post medieval

Former site of farmstead marked on 1904 OS map. Survives as ruins.

Condition:

Ruinous. Location of buildings can be seen, and walls survive up to 1.5m high. Management: Avoid use of heavy machinery. Remove any trees which threaten stability of site. Do not restock. Management Category: C Visited: 18/06/96

PRN 21790 Sugarloaf Landscape

Medieval

Possible parkland associated with Abbey Cwmhir. The large stands of unenclosed mixed woodland with a clearing in the centre are similar to the Great Park and Little Park.

Condition: Planted with conifers Management: Landscape requires field evaluation. Management Category: A Visited: 18/06/96

PRN 21791 The Glog Landscape

Medieval

Possible parkland associated with Abbey Cwmhir. The stands of unenclosed woodland (shown as mixed on 1905 map) with central clearing are similar to the Great Park and the Little Park.

Condition: Planted with conifers Management: Landscape requires field evaluation. Management Category: A Visited: 18/06/96

421/5083 Compartment:

Coed Sarnau

NGR SO0125463902

Compartment: 421/5083 NGR SO0088163981

Compartment: NGR SO0486571357

NGR SO0477371953

Multiple Compartment:

Multiple

21792 Cwm Bedw field system

Medieval

PRN

Landscape

NGR SO0560969862

Coed Sarnau

Management: Management Category: A

Management: Management Category: A Visited:

Landscape requires field evaluation.

Management Category: A

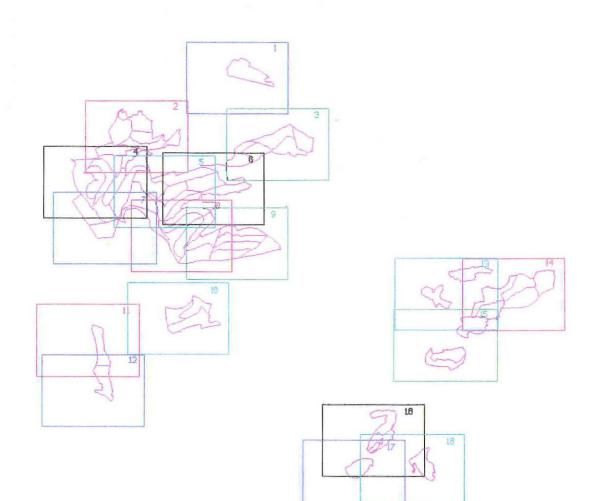
Management:

Visited: 18/06/96

PRN

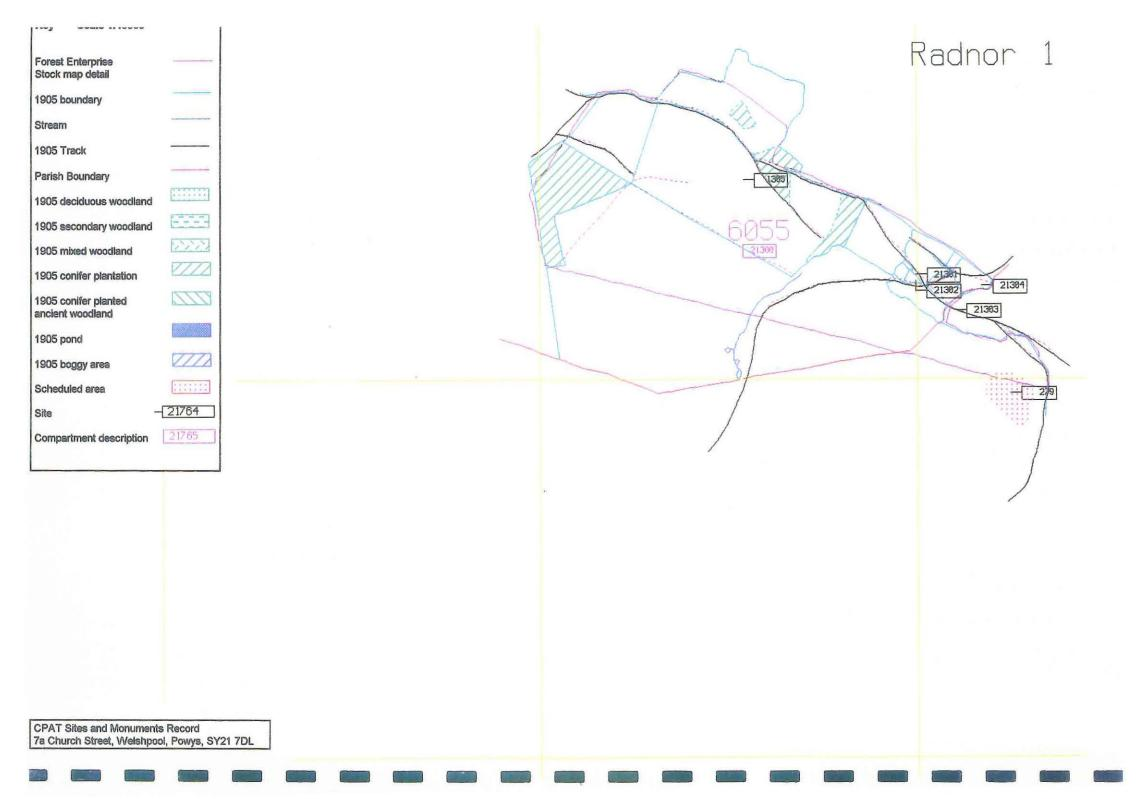
Forest Enterprise Archaeological Survey 1996 Clwyd-Powys Archaeological Trust

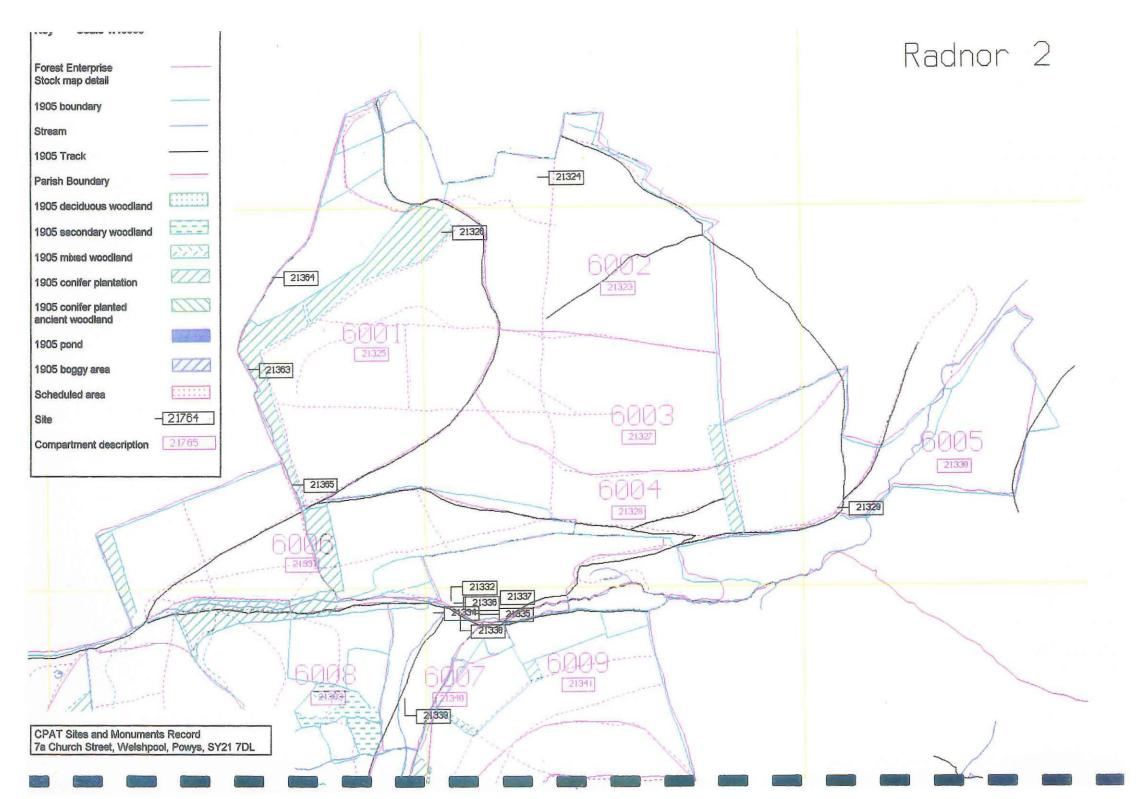
Radnor

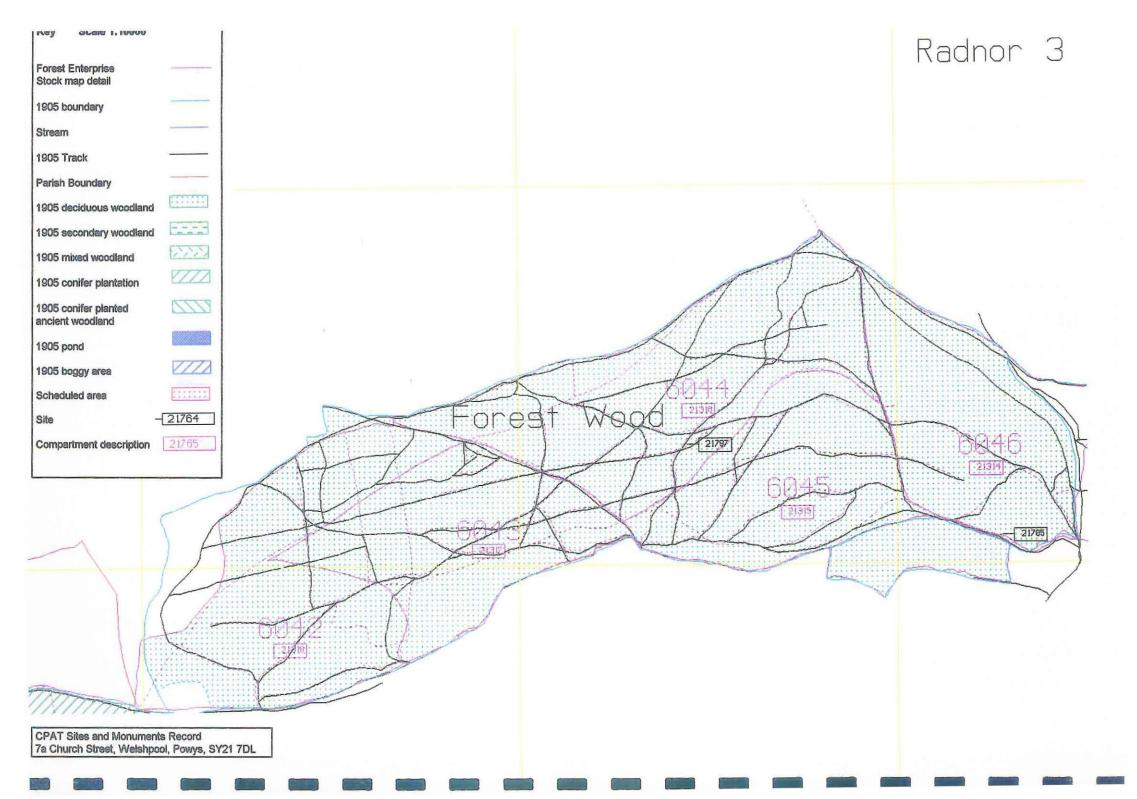


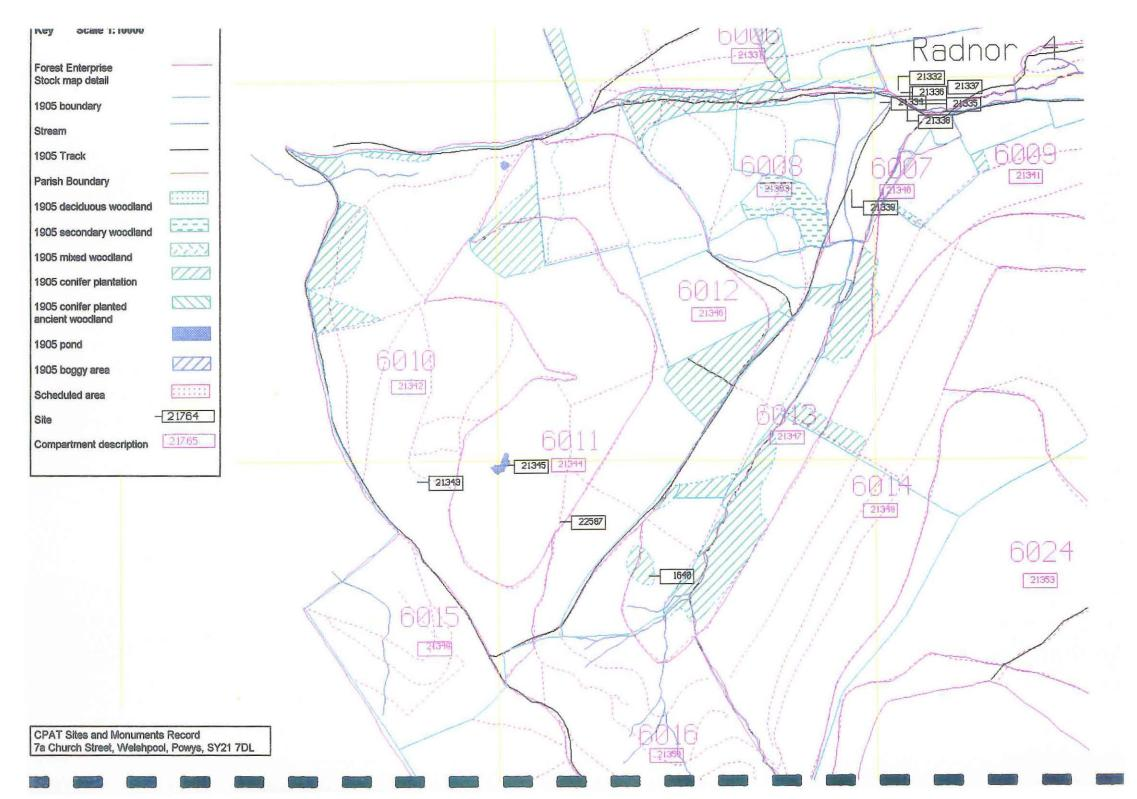
30/07/96 - Report 191, CPAT Sites and Monuments Record 7a Church Street, Welshpool, Powys, SY21 7DL Tel: 01938 553670 Fax: 01938 552179

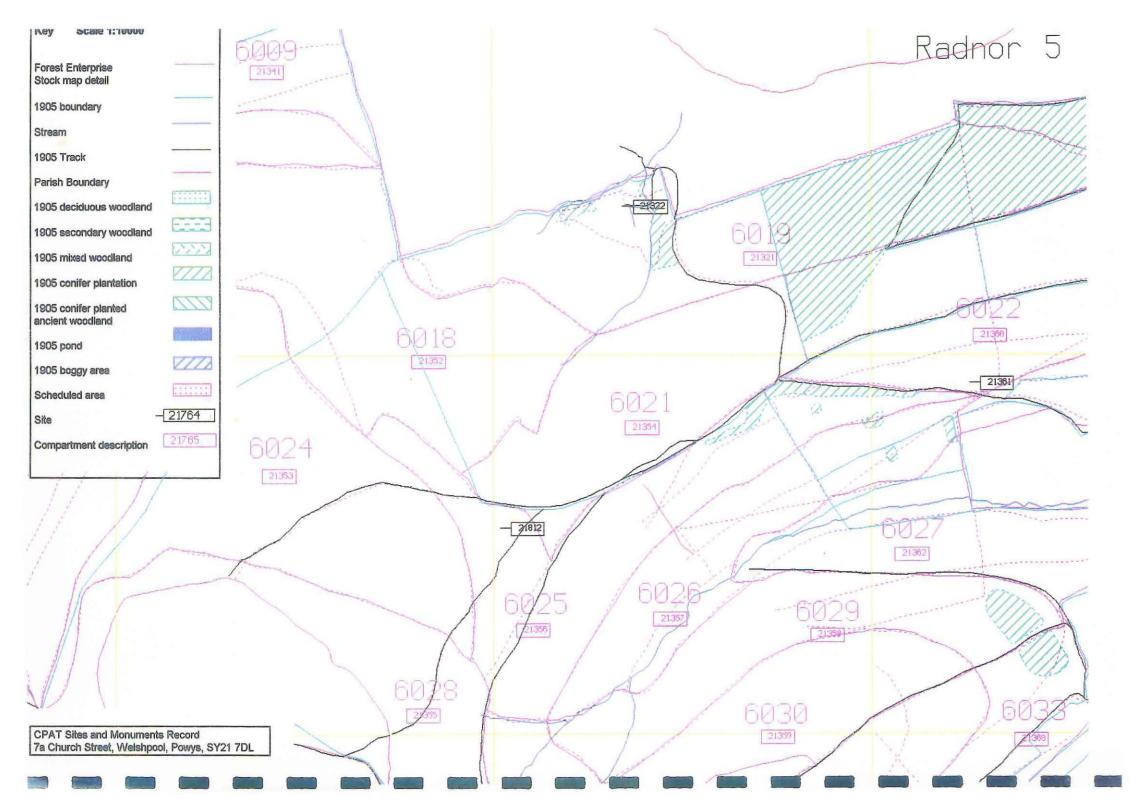
7a (

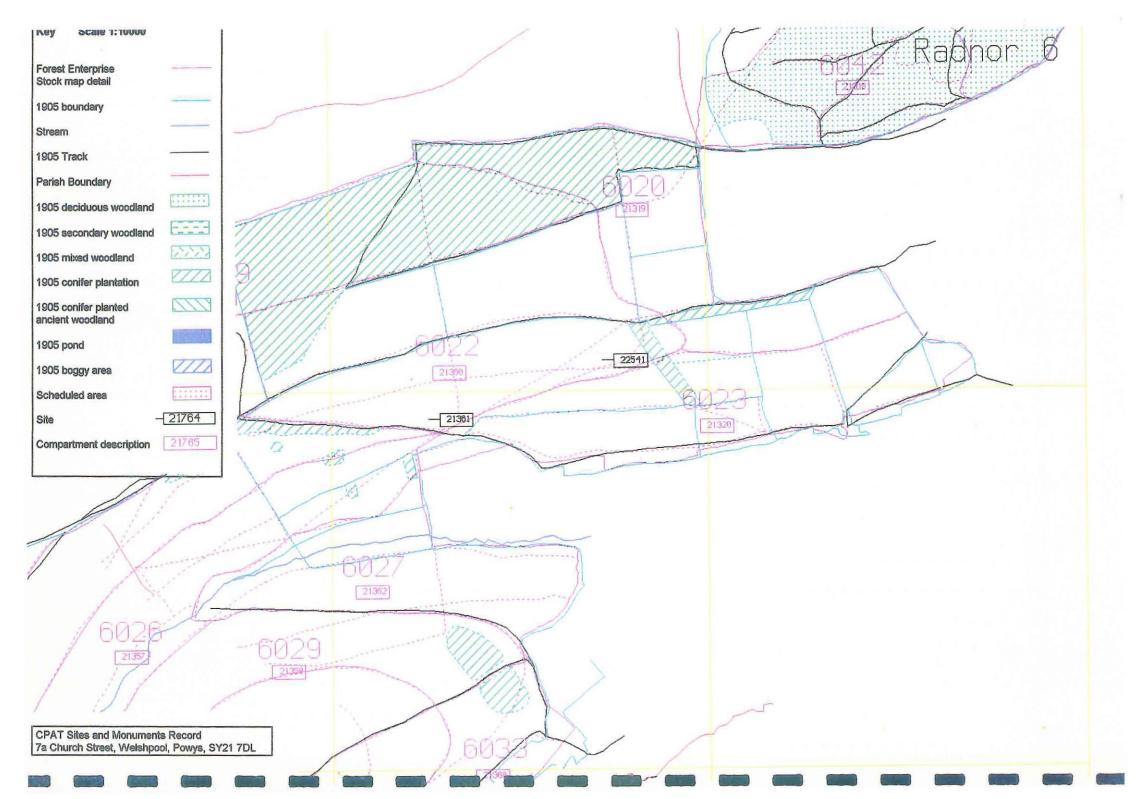


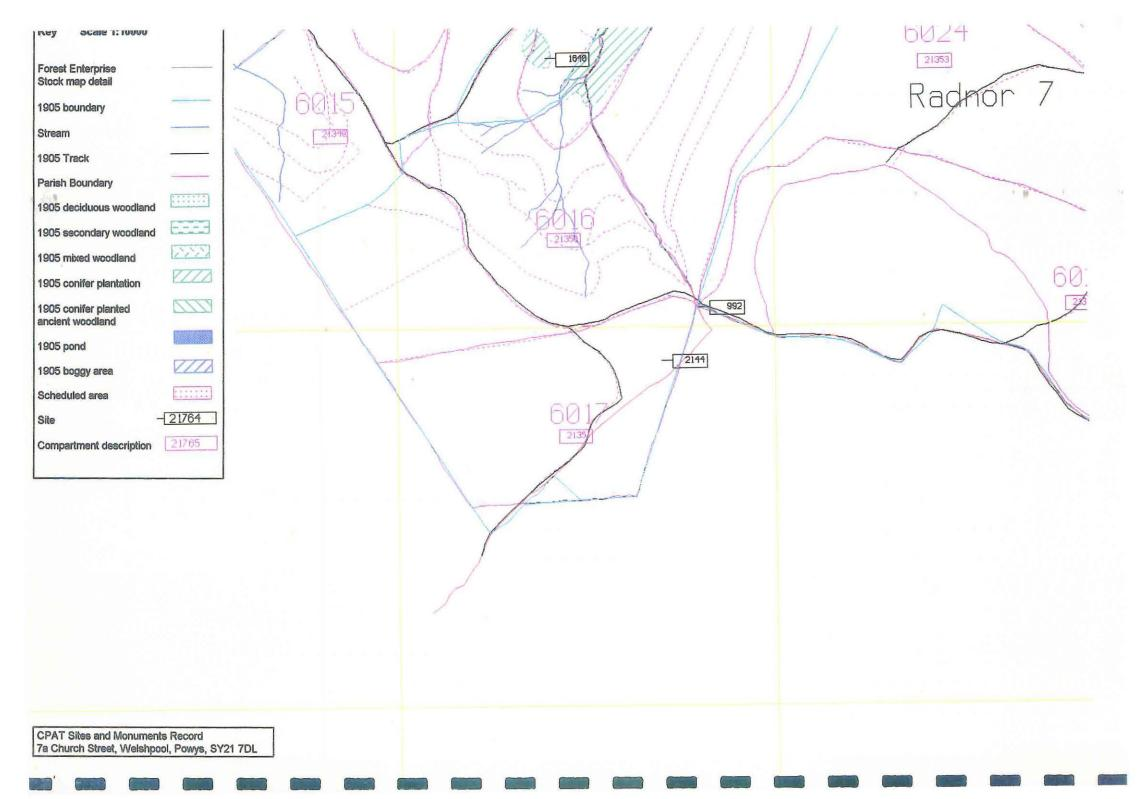


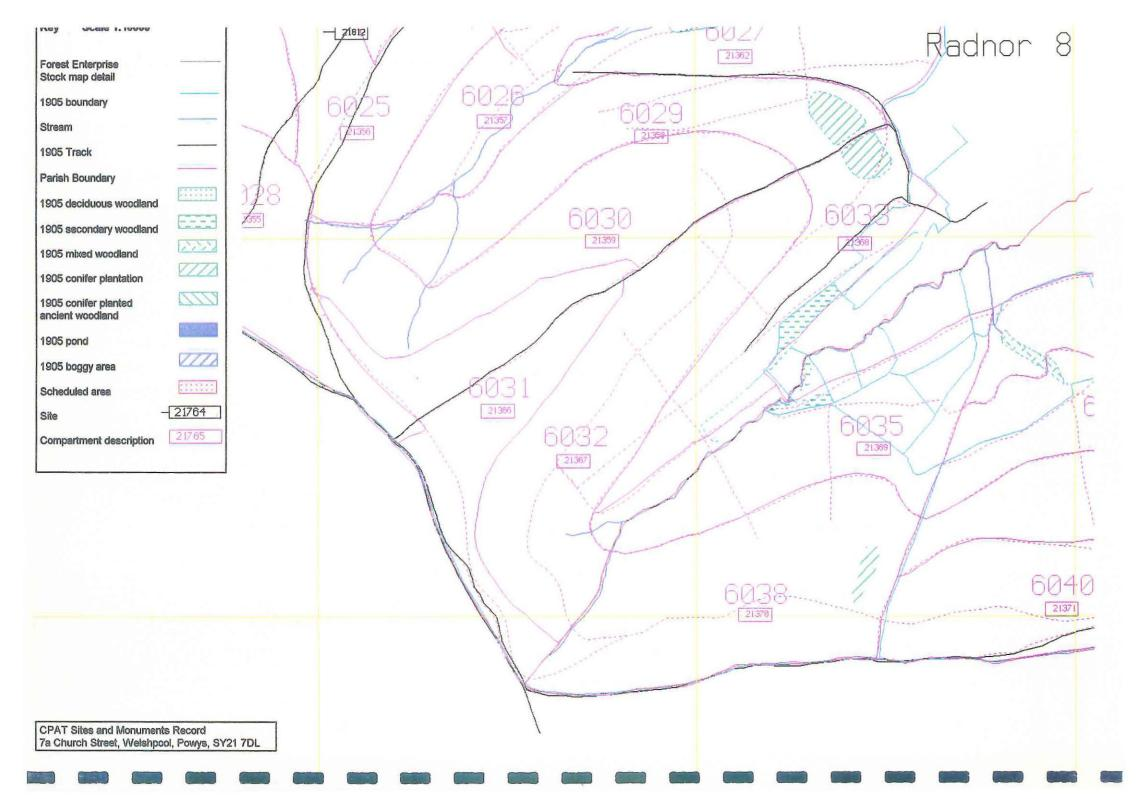


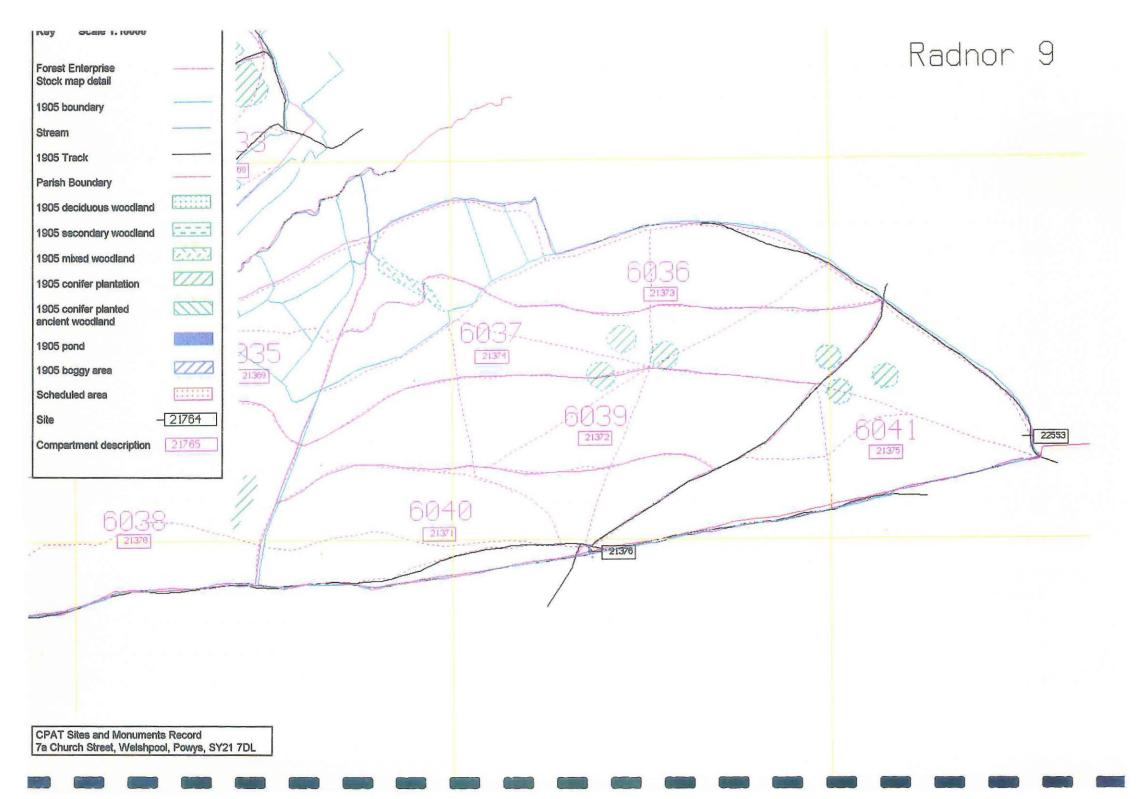


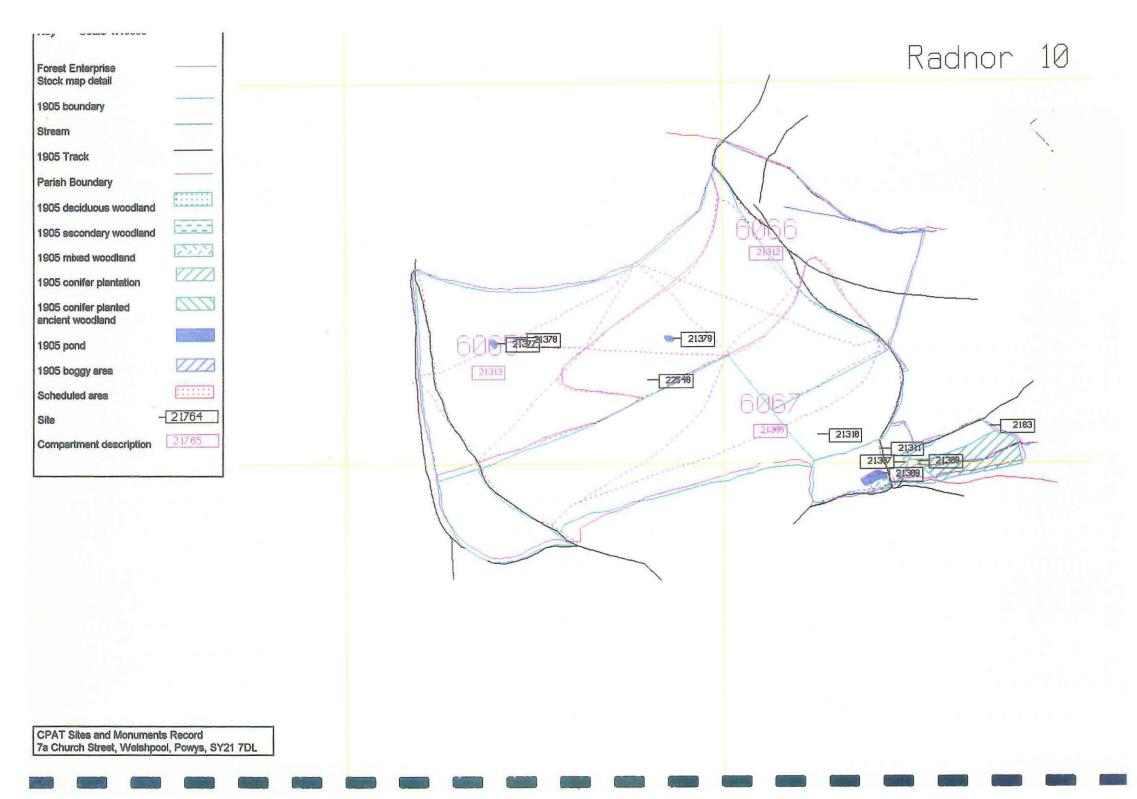


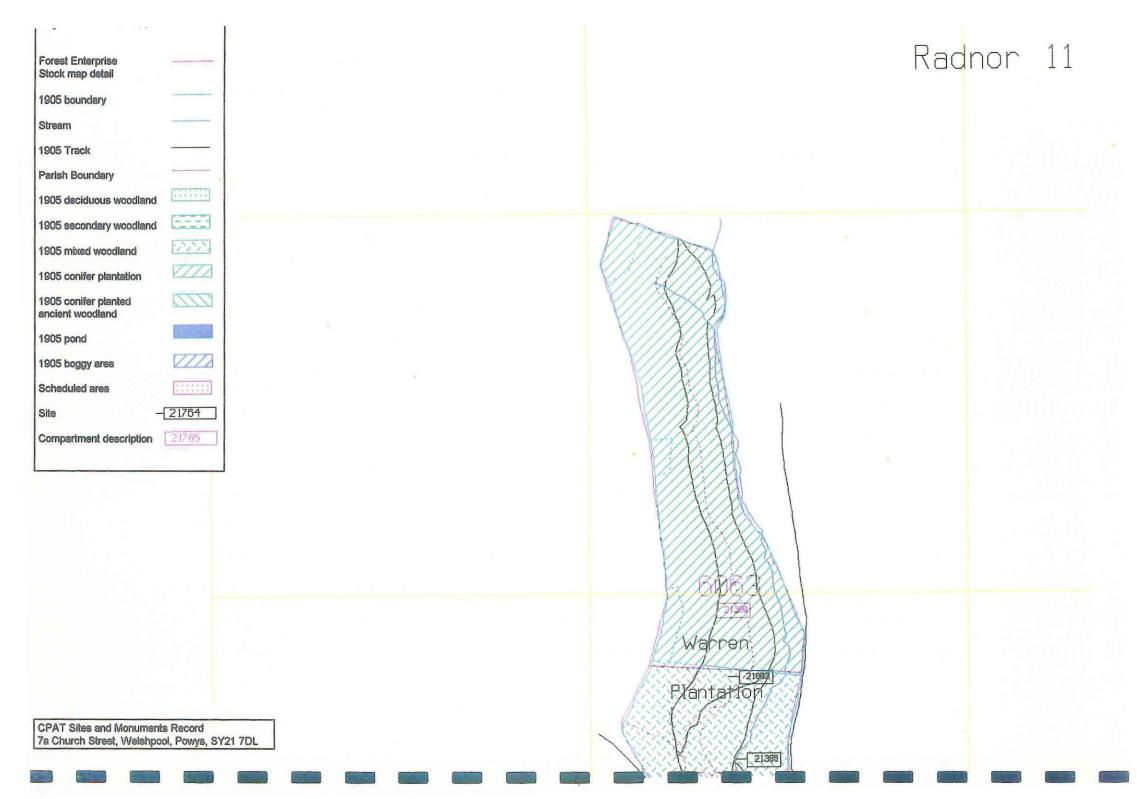


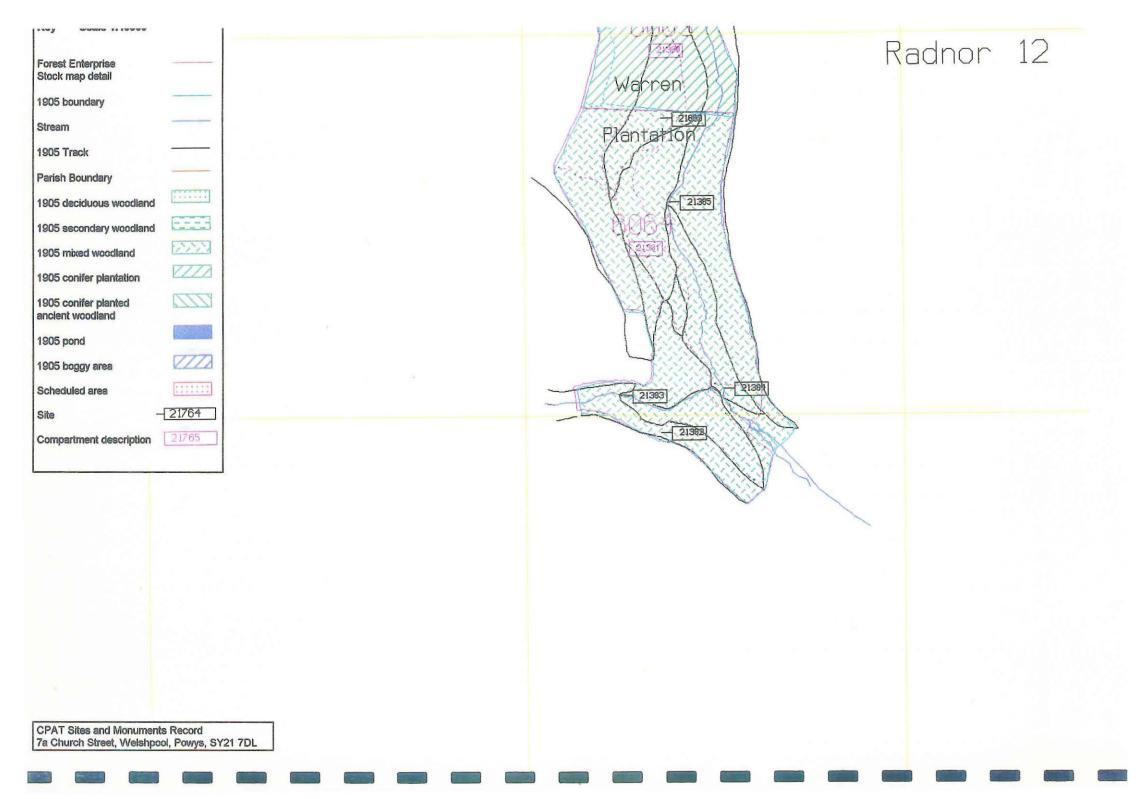


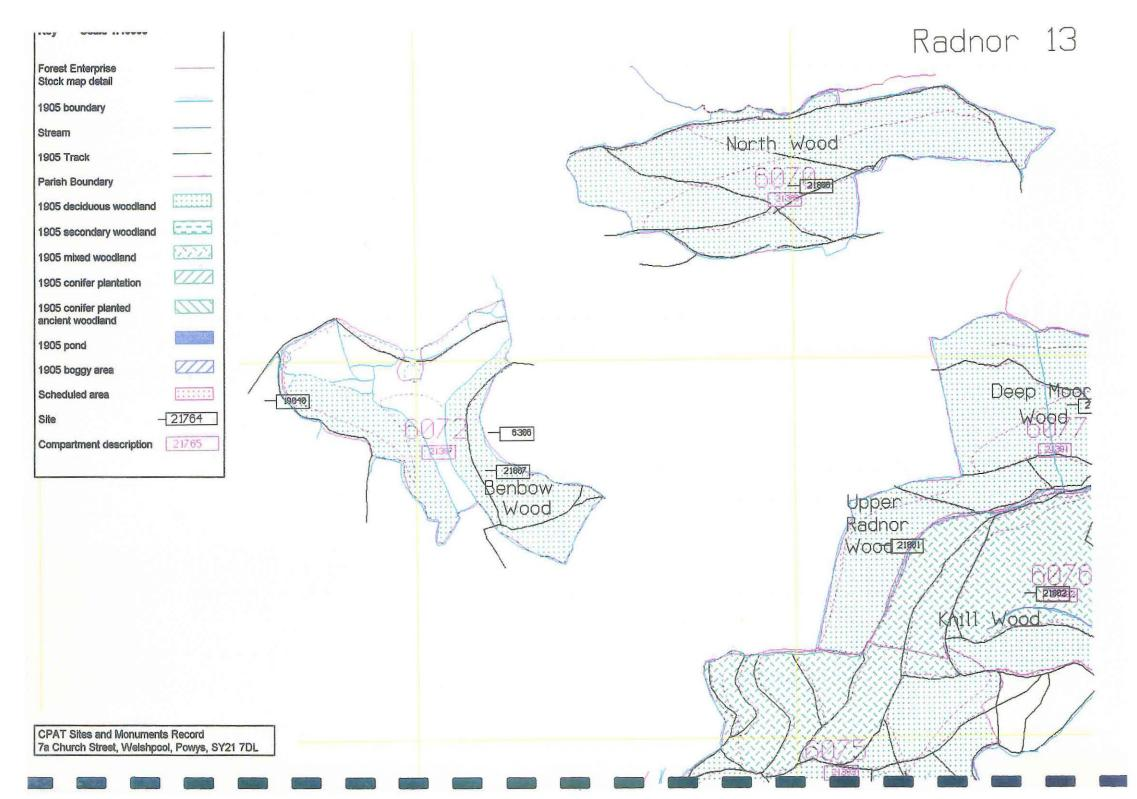


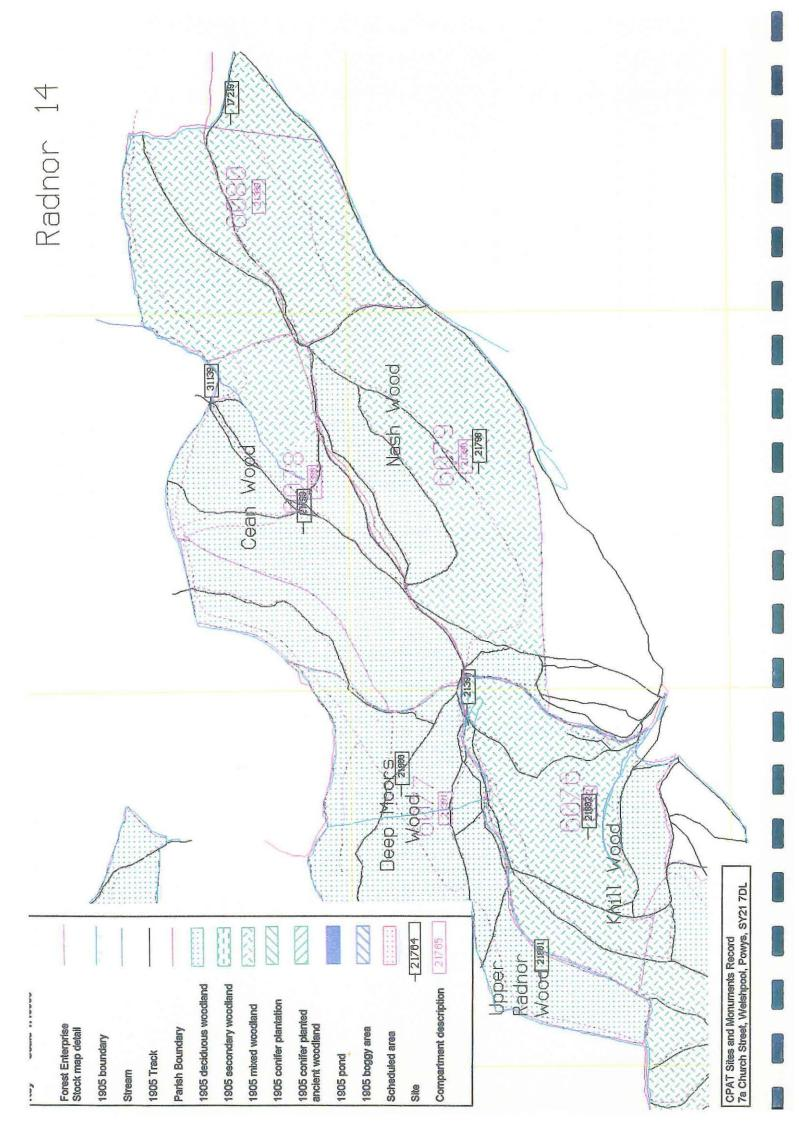


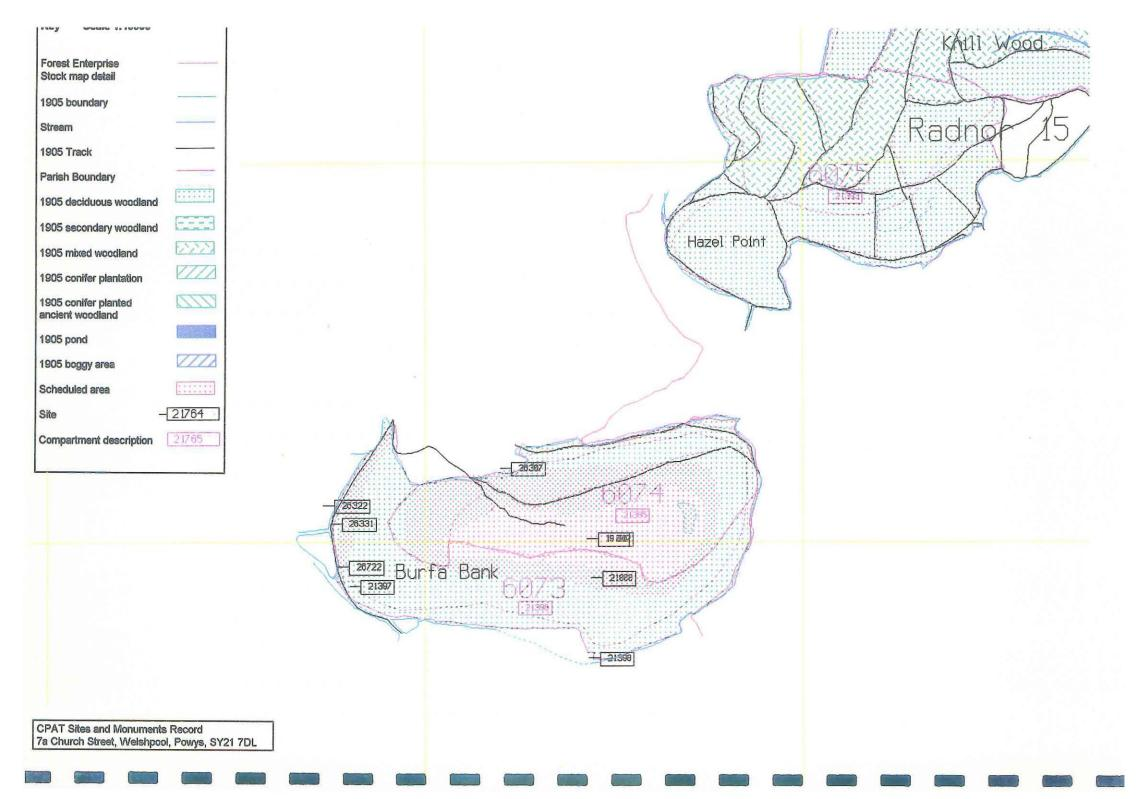


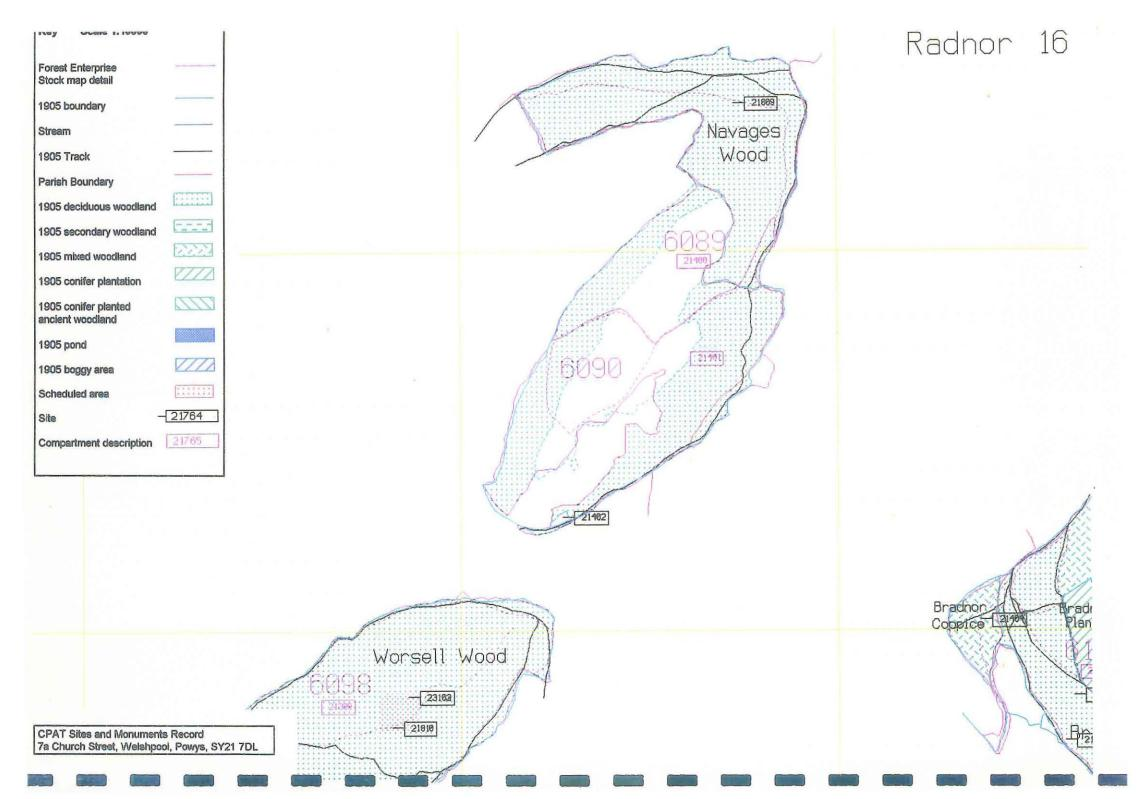


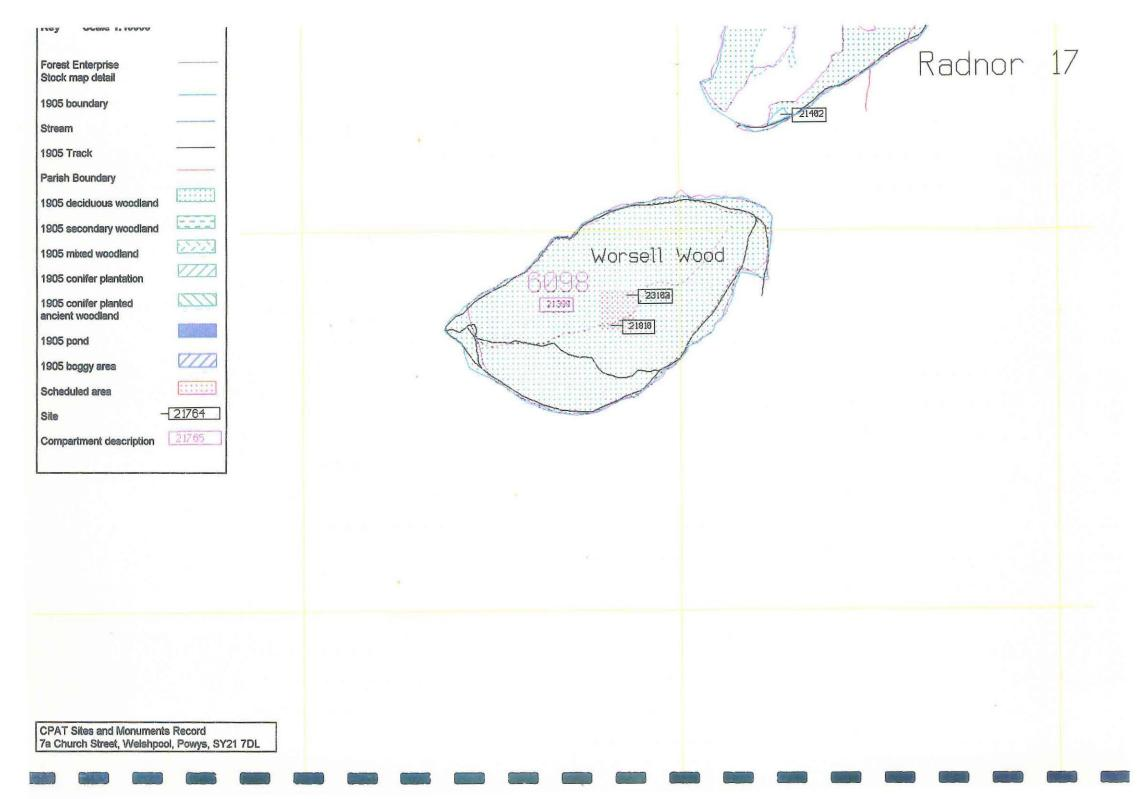


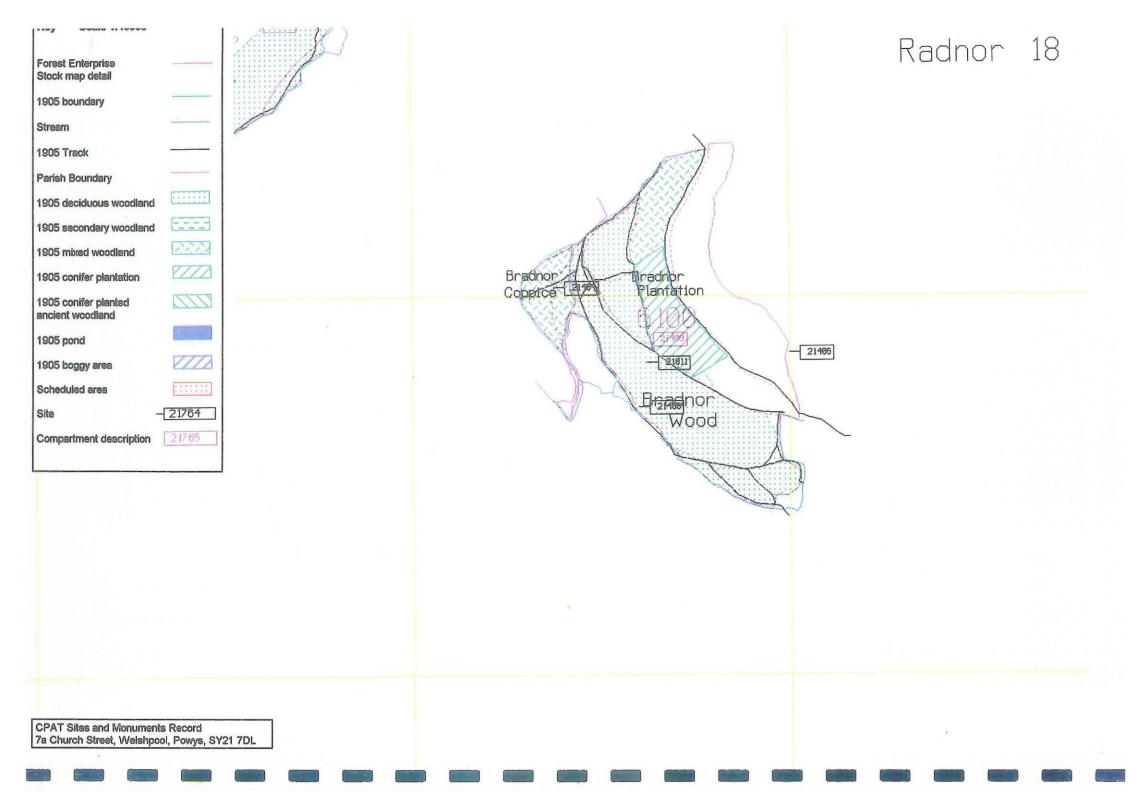












Ciwya-Po	owys Ard	chaeological Trust				
PRN Compartm		Radnor compartment 6001 Multiperiod			<i>partment:</i> 1886167675	421/6001
pasture, p	robably p	part of the medieval Radnor Fo	sture enclosed with regular fields, w rest (PRN 21812). A conifer shelter oundary is formed by a large bound	belt runs ad	cross the com	
Condition: Managem Managem Visited:	ent:	gory:				
PRN Tower	21326	Radnor Forest observatory Modern		Colord Constant and Color States	p <i>artment:</i> 1905267939	421/6001
Observato	ory tower	on the Elan Valley to Birmingh	am Aqueduct which runs undergrou	und at this p	oint.	5
Managem	a in good ent: ailed reco ent Cate	condition as a stone tower. ommendations in report 1996. gory: B				
PRN Boundary		Fishpools Boundary Bank II Medieval		Press and a second s	p <i>artment:</i> 1860267825	421/6001
		1363 which forms the western I ugh it probably forms the legal	boundary of compartment 421/6001 boundary.	I. Much of th	ne feature lies	outside
Managem	as a sul ent: ailed reco ent Cate	ostantial earthwork c. 2.5m hig ommendations in report 1996. <i>gory:</i> B	h with a ditch on the W side.			÷
PRN Compartm		Radnor compartment 6002 Mutiperiod			<i>partment:</i> 1948267881	421/6002
Former ro 21812)	ugh graz	ing. Boundary coincides with F	E boundary. Probably once part of	the medieva	al Radnor Fore	est (PRN
Condition: Unknow Managem Managem Visited:	n <i>ent:</i>	gory:				
PRN Well	21324	Radnor compartment 6002 v Post medieva			<i>partment:</i> 1930968078	421/6002
Well mark	ed on Os	S 2nd edition				

Radnor

Condition: Unknown Management: Management Category: D Visited:

29/07/96 - Report 191, CPAT Sites and Monuments Record 7a Church Street, Welshpool, Powys, SY21 7DL. Tel: 01938 553670 Fax 01938 552179

Forest Enterprise Archaeological Survey 1996

421/6004

PRN 21327 Radnor compartment 6003 Compartment Multiperiod

421/6003 Compartment: NGR SO1949367517

Former rough grazing with areas of furze towards the south. Probably part of the medieval Radnor Forest (PRN 21812).

Condition: Unknown Management: Management Category: Visited:

PRN 21328 Radnor compartment 6004 Compartment Multiperiod

421/6004 Compartment: NGR SO1952867211

Former rough grazing and furze on steeply sloping valley side. Probably once part of the medieval Radnor Forest (PRN 21812). A conifer shelter belt lay towards the east of the compartment.

Condition: Management: Management Category: Visited:

PRN 21329 Radnor compartment 6004 quarry Post medieval Quarry

Old guarry

Condition: Management: Management Category: Not evaluated Visited:

PRN 21330 Radnor compartment 6005 Compartment Multiperiod

Compartment:

NGR SO2009267202

Compartment: 421/6005 NGR SO2046167416

Former rough grazing: mainly one large field, boundary runs to east of stream. Probably once part of the medieval Radnor Forest (PRN 21812)

Condition: Unknown Management: Management Category: Visited:

PRN 21331 Radnor compartment 6006 Multiperiod Compartment

421/6006 Compartment: NGR SO1869067115

Former area of rough grazing, the southern part of which lies on a steep slope. Probably once formed part of the medieval Radnor Forest (PRN 21812). A conifer shelter belt lies on the western edge and another through the central part of the compartment. A trackway crosses from East to West. The boundary with 6001 is defined by a large boundary bank (PRN 21363).

Condition: Management: Management Category: Visited:

Forest Enterprise Archaeological Survey 1996 Clwyd-Powys Archaeological Trust

Ciwya-r	owys Archaeological	Trust		
PRN Tank	21332 Cwm-y-gerwy	yn tank Post medieval	Compartment: NGR SO1906966967	421/6006
Tank, po	ssibly for water, north of	stream and associated with Cwm-y-gerwy	n farmstead.	
Condition Unkno Managen Managen Visited:	wn	uated		
PRN Boundar	21363 Fishpools Bo y marker	bundary bank (multiple) Medieval	Compartment: NGR SO1853467581	421/6006
		ch forms the boundary between the parish ne monastic holding at Monaughty. See al		Bleddfa,
Managel		in report 1996.		
<i>PRN</i> Boundar	21365 Fishpools Bo y marker	oundary Bank I Medieval	Compartment: NGR SO1864967275	421/6006
The part	of 21363 which forms th	e boundary between compartments 6001	and 6006.	
Managei See de Managei	es as a substantial bank	c 2.5m high with a ditch to the west. Cove in report 1996.	red in bracken with hawthorn on th	ie bank.
PRN Compart	21340 Radnor comp ment	partment 6007 Multiperiod	Compartment: NGR SO1907666766	421/6007
Former f	ields immeidately to east	of Cwm-y-gerwyn.		
Conditioi Unknov Managei Managei Visited:	wn			
PRN Compart	21333 Radnor com ment	p artment 6008 Multiperiod	Compartment: NGR SO1873166789	421/6008
Former e	enclosed land forming pa	rt of Cwn-y-gerwyn farmstead.		
Condition Unknov Managen Managen Visited	wn			

Radnor

Visited:

		se Archaeological Survey 1996 chaeological Trust	Radno
PRN Farmstea		Cwm-y-gerwyn farmstead Post medieval	<i>Compartment:</i> 421/60 <i>NGR</i> SO1902066936
Former fa	armstead	on south bank of stream. Two main buildings and	small enclosures.
Condition Unknov Manager Manager Visited:	wn ment:	gory: Not evaluated	
PRN Ford	21335	Cwm-y-gerwyn ford I Post medieval	Compartment: 421/60 NGR SO1908466938
Fording p	olace		
Condition Unknov Managen Managen Visited:	wn ment:	gory: Not evaluated	
P RN Ford	21336	Cwm-y-gerwyn ford II Post medieval	<i>Compartment:</i> 421/60 <i>NGR</i> SO1905366955
Former fo	ord		
Condition Unknov Managen Managen Visited:	wn ment:	gory: Not evaluated	
P RN Bridge	21337	Cwm-y-gerwyn footbridge I Post medieval	Compartment: 421/60 NGR SO1906266952
Former fo	ootbridge	probably adjacent to ford	
Condition Unknov Managen Managen Visited:	wn nent:	gory: Not evaluated	
PRN Bridge	21338	Cwm-y-gerwyn footbridge II Post medieval	<i>Compartment:</i> 421/60 NGR SO1909166934
Former fo	ootbridge	adjacent to ford	
Condition Managen Managen Visited:	nent:	gory: Not evaluated	

Clwyd-Po	wys Arc	chaeological Trust		
PRN Building	21339	Cwm-y-gerwyn building Post medieval	Compartment: NGR SO1894366709	421/6008
Unknown s	structure	probably a building		
Condition: Unknown Manageme Manageme Visited:	ent:	gory: Not evaluated		
PRN Compartm		Radnor compartment 6009 Multiperiod	Compartment: NGR SO1937566780	421/6009
		ing with small plantation and one field to west of compartment. Pre orest (PRN 21812)	obably once formed part	of the
Condition: Unknown	1			
Manageme Manageme Visited:		gory:		
PRN Compartm		Radnor compartment 6010 Multiperiod	Compartment: NGR SO1782566327	421/6010
		ing. Boundary coincides with FE boundary on western side. Single lieval Radnor Forest (PRN 21812).	plantation to north. Prol	ably once
Condition: Unknown Manageme Manageme Visited:	ent:	gory:		
PRN Quarry	21343	Front Wen quarry (dis) Post medieval	Compartment: NGR SO1778765946	421/6010
Disused qu	larry			
Condition: Unknown Manageme Manageme Visited:	ent:	gory: Not evaluated		
PRN Compartm		Radnor compartment 6011 Multiperiod	Compartment: NGR SO1822766125	421/6011
Former rou	ugh grazi	ing on Fron Wen. Probably once formed part of medieval Radnor	Forest (PRN 21812)	
0				

Radnor

Condition: Unknown Management: Management Category: Visited:

Forest Enterprise Archaeological Survey 1996

	ise Archaeological Survey 1996 rchaeological Trust		Radnor
PRN 21345 Pond	Fron Wen Pool Unknown	Compartment: NGR SO1801565990	421/6011
Pond, possibly na	tural.		
Condition: Unknown Management: Management Cate Visited:	egory: D		
PRN 22587 Quarry	Bwlchybryngolan quarry (dis) Post medieval ?	Compartment: NGR SO1816665840	421/6011
Former quarry.			
Condition: Unknown Management: Management Cate Visited:	egory: Not evaluated		
PRN 21346 Compartment	Radnor compartment 6012 Multiperiod	Compartment: NGR SO1853966378	421/6012
	zing with small pockets of former woodland on lower slopes.Proba Forest (PRN 21812). Upper fields of Cwm-y-gerwyn on eastern sid		he
Condition: Unknown Management: Management Cate Visited:	əgory:		
PRN 21347 Compartment	Radnor compartment 6013 Multiperiod	Compartment: NGR SO1882766134	421/6013
Former rough gra: 21812)	zing with woodland along stream. Probably once formed part of me	edieval Radnor Forest (F	PRN
Condition: Unknown Management: Management Cate Visited:	əgory:		
PRN 21348 Compartment	Radnor compartment 6014 Multiperiod	Compartment: NGR SO1891165853	421/6014
	zing with field boundary on southern edge of compartment and sin e in middle of compartment. Probably once formed part of the med		

Condition: Unknown Management: Management Category: Visited:

PRN 21349 Compartment	Radnor compartment 6015 Multiperiod	Compartment: NGR SO1792965255	421/6015	
Former rough grazing with field boundaries forming SW edge of compartment. Probably once formed part of the medieval Radnor Forest (PRN 21812). Single field boundary cuts across compartment.				
Condition: Unknown Management: Management Cate Visited:	gory:			
PRN 21350 Compartment	Radnor compartment 6016 Multiperiod	Compartment: NGR SO1844465280	421/6016	
Former rough grazing with one field and small plantation in north. Probably once formed part of the medieval Radnor Forest (PRN 21812).				
Condition: Unknown Management: Management Cate Visited:	gory:			
PRN 1640 Enclosure	Gaer Gorau Enclosure (plantation) Post medieval	<i>Compartment:</i> NGR SO1840065700	421/6016	
Earthwork enclosu	re noted on AP (RAF 1947). OS 1905 map shows it as small plant	ation.		
Condition: Unknown Management: Management Cate Visited:	gory: E			
PRN 21351 Compartment	Radnor compartment 6017 Multiperiod	Compartment: NGR SO1839964727	421/6017	
Former rough grazing with old field boundary former western edge of forest. Probably once formed part of the medieval Radnor Forest (PRN 21812)				
Condition: Unknown Management: Management Cate Visited:	gory:			
PRN 2144 Enclosure	Cwm Bwch Enclosure Unknown	<i>Compartment:</i> NGR SO1870064910	421/6017	
Earthwork enclosure (RCAHMW archive) No further details. Unlocated in densely afforested area (OS, 1980)				
Condition: Management: Management Cate Visited:	gory: E			

Compartment: 421/6018 NGR SO1986165987

Compartment:

Former rough grazing with pockets of woodland near streams. Probably once formed part of the medieval Radnor Forest (PRN 21812)

Condition: Unknown Management: Management Category: Visited:

PRN	21321	Radnor compartment 6019	
Compartment		Multiperiod	

NGR SO2071866314 The eastern part of the compartment, to the east of a straight boundary, had been planted with conifers by 1905, while

the western half remained rough grazing with some sparse woodland. It probably once formed part of the medieval Radnor Forest (PRN 21812). A small settlement kown as Glydre lay in the north, close to a stream, running towards which were trackways. Two conifer stands lay close to the settlement.

Condition: Management: Management Category: Visited:

PRN 21322 Glydre Earthwork

Post medieval

421/6019 Compartment: NGR SO2034366389

Structure shown on 1905 OS map called Glydre, but known as Cwm Gerwyn on the Tithe map of 1839. Platforms survive at the site location, but no structural remains. Mature broadleaves grow near the site. Trackways lead to site from north.

Condition: Planted over with conifers. Management: Platforms and trackways should be cleared during harvesting and not restocked. Management Category: C Visited: 13/06/96

PRN 21319 Radnor compartment 6020 Compartment

Multiperiod

421/6020 Compartment: NGR SO2188766388

Area of enclosed rough grazing. The fields are large and regular and therefore are likely to date from the 18th or 19th century. The northern part of the compartment had been planted with conifers by 1905. Two trackways cross from East to West. Probably once formed part of the medieval Radnor Forest (PRN 21812).

Condition: Management: Management Category: Visited:

421/6019

Clwyd-Powys	Archaeological	Trust			
PRN 21: Compartment	354 Radnor com	Dartment 6021 Multiperiod		Compartment: NGR SO204066590	421/6021 1
Former rough (PRN 21812)	grazing divided into	large geometric fi	elds. Probably once formed pa	rt of the medieval Radno	r Forest
Condition: Unknown Management: Management (Visited:	Category:				
PRN 21: Compartment	860 Radnor com	Multiperiod		Compartment: NGR SO213706618	421/6022 5
	pasture divided into adnor Forest (PRN		with part of plantation in SE cor	ner. Probably once form	ed part of
Condition: Unknown Management: Management (Visited:	Category:				
PRN 21: Quarry	861 Rhiw Lawr qu	u arry II (dis) Post medieval		Compartment: NGR SO212596592	421/6022 7
Former quarry					
Condition: Unknown Management: Management (Visited:	Category: Not eval	uated			
PRN 225 Quarry	541 Rhiw Lawr Q	u arry I (dis) Post medieval ?		Compartment: NGR SO217226608	421/6022 1
Former quarry					
Condition: Unknown Management: Management C Visited:	Category: Not eval	uated			
PRN 213 Compartment	20 Radnor com	Multiperiod		Compartment: NGR SO221046598	421/6023 6
century. A trac	k runs along the fo	rest boundary to th	and regular suggesting that the e north, and conifer shelter bel dieval Radnor Forest (PRN 218	ts had been planted to th	

Radnor

Condition: Management: Management Category: Visited:

Forest Enterprise Archaeological Survey 1996

PRN 21353 Radnor compartment 6024 Compartment Multiperiod

Former rough grazing. Probably once formed part of the medieval Radnor Forest (PRN 21812)

Condition: Unknown Management: Management Category: Visited:

PRN 21356 Radnor compartment 6025 Compartment Multiperiod

Former rough grazing divided into large geometric fields. Probably once formed part of the medieval Radnor Forest (PRN 21812).

Condition: Unknown Management: Management Category: Visited:

PRN 21357 Radnor compartment 6026 Compartment Multiperiod Compartment: 421/6026 NGR SO2074665627

Compartment:

Former rough grazing with small pockets of woodland towards Glydre and on border of 6021/6026. Probably once formed part of the medieval Radnor Forest (PRN 21812)

Condition: Unknown Management: Management Category: Visited:

PRN 21362 Radnor compartment 6027 Compartment Multiperiod

NGR SO2111465545

Former unenclosed rough pasture and furze. Probably once formed part of the Medieval Radnor Forest (PRN 21812).

Condition: Unknown Management: Management Category: Visited:

PRN 21355 Radnor compartment 6028 Compartment Multiperiod

Former rough grazing grazing divided into large geometric fields.

Condition: Unknown Management: Management Category: Visited: Compartment: 421/6028 NGR SO1977965172

421/6027

Compartment: 421/6025 NGR SO2014865271

st (PRN 21812)

Compartment: 421/6024 NGR SO1946465632

Forest Enterprise Archaeological Survey 1996	
Clwyd-Powys Archaeological Trust	

PRN 992 Shepherds W Linear earthwork	ell Dyke Dark Age	Compartment: 421/6028 NGR SO1880065050		
	nd ditch (average 1.1m deep) some 70.5m NNW-5 (Jerman, H N, 1935a; Jerman, H N, 1935). Runs			
Condition: Management: The location of this site in relation recommendations in report 1996 Management Category: B Visited:	on to the FE boundary should be clearly establishe).	d. See also detailed		
PRN 21358 Radnor comp Compartment	artment 6029 Multiperiod	Compartment: 421/6029 NGR SO2089765363		
Former unenclosed rough grazing with small plantation in eastern end of compartment. Probably once part of the medieval Radnor Forest (PRN 21812)				
Condition: Unknown				

Col Unknown Management: Management Category: Visited:

PRN 21359 Radnor compartment 6030 Compartment

Former unenclosed rough grazing lying on steeply sloping valley side. Probably once formed part of the medieval Radnor Forest (PRN 21812)

Condition: Unknown Management: Management Category: Visited:

PRN 21366 Radnor compartment 6031 Compartment Multiperiod

Former area of rough open pasture along ridge. A trackway follows the ridge. Probably once formed part of the medieval Radnor Forest (PRN 21812).

Condition: Unknown Management: Management Category: Visited:

421/6030

Compartment: NGR SO2084465094

421/6031 Compartment: NGR SO2047264625

Multiperiod

421/6035

PRN 21367 Radnor compartment 6032 Compartment

Multiperiod

Compartment: 421/6032 NGR SO2078464560

Area of former rough pasture and isolated trees on steeply sloping valley side. Probably once formed part of the medieval Radnor Forest (PRN 21812).

Condition:
Unknown
Management:
Management Category:
Visited:

PRN 21368 Radnor compartment 6033 Compartment Multiperiod

421/6033 Compartment: NGR SO2133864937

The northern part consists of former unenclosed rough grazing with isolated trees on a steeply sloping valley side. Probably once formed part of the medieval Radnor Forest (PRN 21812). The southern part includes some improved pasture in fields associated with Cwm Mawr. A conifer plantation lay in the northeast.

Condition: Unknown Management: Management Category: Visited:

PRN 21369 Radnor compartment 6035 Multiperiod Compartment

The northeast of the compartment was former enclosed land of either rough pasture or furze, while the remainder was unenclosed rough grazing on a steeply sloping valley side with occasional trees. Probably once formed part of the medieval Radnor Forest (PRN 21812).

Condition: Unknown Management: Management Category: Visited:

PRN 21373 Radnor compartment 6036 Multiperiod Compartment

Compartment: 421/6036

NGR SO2229964703

The western end is former enclosed rough pasture and furze lying on a steeply sloping valley side while the eastern end is unenclosed. Probably once part of the medieval Radnor Forest (PRN 21812)

Condition: Unknown Management: Management Category: Visited:

Compartment: NGR SO2143264481

PRN 21374 Radnor compartment 6037 Compartment

Multiperiod

Area of unenclosed rough pasture and furze on steeply sloping valley side. Probably once formed part of the medieval Radnor Forest (PRN 21812). Three circular conifer stands were located towards the centre and one in the east of the compartment. The western end contains an enclosed field of rough pasture and furze.

Condition: Unknown Management: Management Category: Visited:

PRN 21370 Radnor compartment 6038 Compartment Multiperiod

Area of former unimproved pasture with isolated trees on steeply sloping valley side. Probably once formed part of medieval Radnor Forest (PRN 21812).

Condition: Unknown Management: Management Category: Visited:

PRN 21372 Radnor compartment 6039 Multiperiod

Compartment

Former area of rough pasture and furze on steeply sloping valley side. Probably once formed part of medieval Radnor Forest (PRN 21812).

Condition: Unknown Management: Management Category: Visited:

PRN 21371 Radnor compartment 6040 Compartment Multiperiod

Former area of unenclosed rough grazing, the southern part of which lies on a ridge. A trackway runs across the ridge, and the parish boundary runs along the southern edge. Probably once formed part of the medieval Radnor Forest (PRN 21812).

Condition: Unknown Management: Management Category: Visited:

NGR SO2113764080

Compartment:

421/6039 Compartment: NGR SO2232164309

Compartment: 421/6037

NGR SO2206964050

Compartment:

NGR SO2248664515

Radnor

421/6038

421/6040

PRN 21375 Radnor compartment 6041 Compartment

Multiperiod

Compartment: 421/6041 NGR SO2308064262

Former area of unenclosed rough pasture and furze on end of ridge. Probably once formed part of medieval Radnor Forest (PRN 21812). Two circular stands of conifers lie in the north. The southern boundary forms the forest boundary and runs along the parish boundary.

Condition: Unknown Management: Management Category: Visited:

PRN 21376 Stanlo Pool Pond

Unknown

421/6041 Compartment: NGR SO2236563969

Pond, possibly man-made. Lying on top of ridge at the crossing of two trackways. Probably used for stock watering. Just outside FE boundary.

Condition: Still exists Management: Outside FE boundary. Management Category: D Visited: 13/06/96

PRN 22553 Ednol Hill Quarry (dis) Post medieval ? Quarry

Former quarry

Condition: Management: Management Category: Not evaluated Visited:

PRN 21318 Radnor compartment 6042 Multiperiod Compartment

Part of replanted ancient wood known as Forest Wood (PRN 21797). Deeply cut rides lined with broad leaved trees run through the compartment, suggesting management over a long period of time. The parish boundary runs along the forest boundary to the south.

Condition: Management: Management Category: Visited:

PRN 21317 Radnor compartment 6043 Compartment Multiperiod

Part of replanted ancient wood known as Forest Wood (PRN 21797). Deeply cut rides lined with broad leaved trees run through the compartment, suggesting that the wood has been managed for a considerable period of time. The parish boundary runs along the forest boundary to the south.

Condition: Management: Management Category: Visited:

29/07/96 - Report 191, CPAT Sites and Monuments Record 7a Church Street, Welshpool, Powys, SY21 7DL Tel: 01938 553670 Fax 01938 552179

421/6041 Compartment: NGR SO2350764271

421/6042 Compartment: NGR SO2230166903

Compartment: 421/6043 NGR SO2285767086

421/6045

PRN 21316 Radnor compartment 6044 Compartment

Multiperiod

421/6044 Compartment: NGR SO2344967480

Compartment:

NGR SO2379567157

Part of replanted ancient wood known as Forest Wood (PRN 21797). Deeply cut rides lined with broad leaved trees run through the compartment, suggesting management over a long period of time.

Condition: Management: Management Category: Visited:

PRN 21315 Radnor compartment 6045 Compartment Multiperiod

Part of replanted ancient wood. The compartment lies across the boundary of two former woods, Forest Wood (PRN 21797) to the North and Rock Wood to the south. The parish boundary also lies along this division. Deeply cut rides lined with broad leaved trees run through the compartment, suggesting management over a long period of time.

Condition: Replanted ancient woodland Management: Management Category: Visited:

PRN 21785 Rock Wood Barrow Barrow

Bronze Age?

Compartment: 421/6045 NGR SO24276707

Low mound (c.0.5m high) with stones protruding from near top. Diameter c3-4metres. Lies close to bank forming parish boundary.

Condition: Intact mound.

Management:

Protect from erosion by machinery. Mark off site during felling and do not restock within 3m of barrow. Management Category: B Visited: 13/06/96

PRN	21314	Radnor compartment 6046	Compartment:	421/6046
Compartm	nent	Multiperiod	NGR SO2424667350	

Part of Forest Wood (PRN 21797), a managed wood of some age. Deeply cut rides cross the compartment, and the vegetation is typical of a former ancient woodland. The southern boundary lies on the parish boundary and the division between Forest Wood and Rock Wood.

Condition: Replanted ancient woodland Management: Management Category: Visited:

PRN Compartm		Radnor compartment 6055 Multiperiod	Compartment: NGR SO2261869290	421/6055	
Former fiel	ds asso	ciated with Little Living farm and larger rectangular fields to west.	Some early plantations		
Condition: Field boundaries visible in places as hedgerows. Some partially sunken tracks survive near house Management: Avoid use of heavy machinery on trackways or house site Management Category: Visited:					
PRN Hillfort	279	Gloss Hill Camp {S} Iron Age	Compartment: NGR SO2324568963	421/6055	
		nivallate enclosure. Bank and ditch visible to N, S and W. Entrance and has two probable habitation areas in NW and NE corners.	es on W and SE. Interior	slopes	
Condition: Manageme Schedule Manageme Visited:	d Ancie	nt Monument R98 <i>gory:</i> B			
PRN Quarry	1305	Little Living quarry Post medieval	Compartment: NGR SO2254269524	421/6055	
Old quarry					
Condition: Manageme Manageme Visited:		gory: D			
PRN Farmstead		Little Living Farmstead Post medieval	Compartment: NGR SO2299769272	421/6055	
		ow a triangular-shaped platform at intersection of trackways. Poss covered by deciduous trees.	ible lower platform. No l	ouilding	
Manageme	ent: e of hear ent Cate	aged, trackways undamaged in immediate vicinity of plaform. vy machinery. Do not restock. <i>gory:</i> C			
PRN Trackway	21302	Little Living trackways Post medieval	Compartment: NGR SO2302269256	421/6055	
Sunken tra	ckways	bordered by hedgerow trees. Crossroads where old farm site situa	ited.		
Condition: Trackways intact near farm site. Management:					

Management: Avoid use of heavy machinery. Management Category: C Visited: 13/06/96

29/07/96 - Report 191, CPAT Sites and Monuments Record 7a Church Street, Welshpool, Powys, SY21 7DL Tel: 01938 553670 Fax 01938 552179

	ise Archaeological Survey 1996 rchaeological Trust	Radnor
PRN 21303 Quarry?	Cracking pit Post medieval	Compartment: 421/6055 NGR SO2310169180
Name from OS 2r	nd edition: possible quarry/house site	
Condition: Management: Management Cate Visited:	egory: Not evaluated	

PRN 21304 Cracking pit well Well Post medieval

Well shown on 2nd edition OS.

Condition: Management: Management Category: Not evaluated Visited:

PRN	21380	Radnor compartment 6063	Comp	artment:	421/6063
Compart	ment	Multiperiod	NGR SO1	831461271	

Former conifer plantation known as Warren Plantation (PRN 21803) on steeply sloping valley side. Two trackways run fron north to south. Possibly once formed part of the medieval Radnor Forest (PRN 21812).

Condition: Unknown Management: Management Category: Visited:

PRN	21381	Radnor compartment 6064	Compartment:	421/6064
Compart	ment	Multiperiod	NGR SO183986034	5

Former conifer plantation known as Warren Plantation (PRN 21803) on steeply sloping valley side. The compartment contains Water-break-its-neck waterfall. Parts of the compartment were used to breed rabbits, as suggested by the placename and the remains of pillowmounds (PRN 21382). The area was possibly part of the medieval Radnor Forest (PRN 21812).

Condition: Unknown Management: Management Category: Visited:

PRN 21382 Water-break-its-neck pillow mounds Pillow mound Medieval

Compartment: 421/6064 NGR SO1828059993

Compartment:

NGR SO2317669245

421/6055

A series of pillow mounds associated with Warren House. They lie on flat or slightly sloping ground between the forest boundary to the south and a former trackway now used as a ride to the north.

Condition:

Mounds survive up to c.0.5m in height

Management:

Trees should be removed during harvesting. Mounds should not be damaged by planting or use of heavy machinery. Management Category: C Visited: 24/06/96

Forest Enterprise Archaeological Survey 1996 Clwyd-Powys Archaeological Trust				
PRN 21383 Water-break-its-neck footbridge I Bridge Post medieval	<i>Compartment:</i> 421/6064 NGR SO1825360056			
Stone footbridge above Water-break-its-neck waterfalls.				
Condition: Survives in good order and is still in use. Management: Management Category: C Visited: 13/06/96				
PRN 21384 Water-break-its-neck footbridge II Bridge Post medieval	Compartment: 421/6064 NGR SO1852260074			
Footbridge marked on OS map.				
Condition: Unknown Management: Management Category: C Visited:				
PRN 21385 Water-break-its-neck footbridge III Bridge Post medieval	<i>Compartment:</i> 421/6064 NGR SO1838460563			
Footbridge marked on OS map of 1905.				
Condition: Unknown Management: Management Category: C Visited:				
PRN 21313 Radnor compartment 6065 Compartment Multiperiod	Compartment: 421/6065 NGR SO2042262207			
Former area of rough pasture and furze enclosed in large and regular fields. Possibl	y once part of Radnor Forest (PRN			
21812). Condition: Unknown Management: Management Category: Visited:				
PRN 21377 Whimble Pond I Pond Unknown	Compartment: 421/6065 NGR SO2039462323			
Pond, probably natural.				
Condition: Unknown Management: Management Category: Not evaluated Visited:				

	Enterprise Archaeologica lowys Archaeological Trust		
PRN Pond	21378 Whimble Pond II Un	known	Compartment: NGR SO20450623
Pond, pro	bably natural		
Condition Unknov Managen Managen Visited:	vn	1	

PRN 21312 Radnor compartment 6066 Compartment Multiperiod

Former rough grazing and furze on steep valley sides. Few field boundaries. Possibly once formed part of the medieval Radnor Forest (PRN 21812).

Condition: Unknown Management: Management Category: Visited:

PRN 21379 Whimble Quarry Pond Unknown

Pond, probably natural

Condition: Unknown Management: Management Category: Not evaluated Visited:

PRN 22548 Whimble Forest Quarry (dis) Post medieval ? Quarry

Former quarry

Condition: Management: Management Category: Not evaluated Visited:

PRN	21306	Radnor compartment 6067	Compartment:	421/6067
Compartr	nent	Multiperiod	NGR SO2100462115	

Former rough pasture and furze to the north enclosed in large and regular fields. Possibly once forming part of the medieval Radnor Forest (PRN 21812). In the southern part the fields are smaller, around Jack's Green Dingle, to the east of which was a conifer plantation known as Jack's Green Wood.

Condition: Boundaries survive mainly as hedgerows with slight banks. Management: Maintain hedgerow particularly on FE boundaries. Management Category: Visited:

421/6066 Compartment: NGR SO2085962335

421/6066 Compartment: NGR SO2079962226

421/6066

421/6065 334

Compartment:

NGR SO2105062517

		e Archaeolo chaeological Ti	gical Survey 1996 rust			Radnor
PRN Find	2183	Jack's Green	Dingle Find Bronze Age		Compartment: NGR SO2170062100	421/6067
Small bron	ize flat a	ze with broken I	outt. Found before 1937			
Condition: Manageme Manageme Visited:		gory: E				
PRN Farmstead		Jack's Green	Farm Post medieval		Compartment: NGR SO2144962002	421/6067
			rming farmstead which eserved trackways.	is situated on level terrace	cut into hillside. Steep s	slope
bio-divers	sity. Tree ent: area in p ent Categ	e species includ present state. D		kways well preserved borde el, lime?, aspen, hazel, haw e of any machinery.		
PRN Well	21308	Jack's Green	Farm well Post medieval		Compartment: NGR SO2151162005	421/6067
Well proba	bly used	by occupants	of Jack's Green Farm			
Condition: Manageme Manageme Visited:		gory: Not evalu	ated			
PRN Pond	21309	Jack's Green	pond Unknown		Compartment: NGR SO2140661972	421/6067
Pond, prob trackway.	ably nat	ural, in shallow	depression at edge of f	orest. Probably used by st	ock and people utilising	nearby
winter. P Manageme Prevent e	ossibly in ent: excessive for wildlift ent Categ	mportant site fo e regeneration o e interests.	r peat/pollen preservati	by sallow and virtually dry on. me sallow from pond. Do n		
PRN Quarry	21310	Jack's Green	quarry Post medieval		Compartment: NGR SO2124862077	421/6067
Former qua	arry					
Condition: Manageme Manageme Visited:		<i>gory:</i> Not evalu	ated			

29/07/96 - Report 191, CPAT Sites and Monuments Record 7a Church Street, Welshpool, Powys, SY21 7DL Tel: 01938 553670 Fax 01938 552179

PRN 21311 Jack's Green trackway Trackway

Post medieval

421/6067 Compartment: NGR SO2141262039

Trackway running up valley side (starting at New Radnor) past Jack's Green Farm and up to Whimble hill. Probable originally route for transporting stone from guarries. Part multiple sunken way, part causeway at back of Jack's Green Farm.

Condition:

Bounded by hedgerow trees including sweet chestnut. Excellent condition Management: Avoid all use of machinery on track. Clear trees from sunken tracks and do not restock. Management Category: C

Visited: 13/06/96

PRN 21806 North Wood Managed Woodland

Unknown

Former managed woodland.

Condition: Unknown Management: Landscape requires field evaluation. Management Category: A Visited:

PRN 21386 Radnor compartment 6070 Multiperiod Compartment

Former deciduous woodland known as North Wood (PRN 21806). The compartment corresponds closely with the extent of the former wood. It is crossed by rides.

Condition: Unknown Management: Management Category: Visited:

PRN 21807 Benbow Wood Managed Woodland Unknown

Former managed woodland. Crossed by rides.

Condition: Unknown Management: Landscape requires field evaluation. Management Category: A Visited:

29/07/96 - Report 191, CPAT Sites and Monuments Record 7a Church Street, Welshpool, Powys, SY21 7DL Tel: 01938 553670 Fax 01938 552179

421/6070 Compartment:

NGR SO2904363531

421/6072 Compartment: NGR SO2818062710

Compartment: 421/6070 NGR SO2899363450

Forest Enterprise Archaeological Survey 1996 Clwyd-Powys Archaeological Trust

PRN 21387 Radnor compartment 6072 Compartment Multiperiod

The eastern part of the compartment contained a deciduous wood called Benbow Wood (PRN 21807) and the western an unnamed wood, which may once have formed part of Benbow Wood. Between the two was an area of improved farmland, and to the northwest there was a field of rough pasture and furze. Trackways run through Benbow Wood.

Condition: Unknown Management: Management Category: Visited:

PRN 6306 Benbow Wood Mound Non antiquity ? Unknown

Irregular mound 20m dia by 1.7m to 0.7m high Noted by OS, 1981 (whilst looking for PRN 2276). Thought to be a natural feature by OS, 1981.

Condition: Management: Management Category: E Visited:

PRN 19040 Evenjobb Hill Find II Find Prehistoric

1 flint (Dunn, C J 1964, 45).

Condition: Management: Management Category: E Visited:

PRN 21396 Radnor compartment 6073 Compartment Multiperiod

Former deciduous woodland (PRN 21808) on steeply sloping ground which formed part of Burfa Bank. The northern edge lies within Burfa Bank Hillfort (SAM R013;PRN 312), while the southern edge lies on a scheduled length of Offa's Dyke (SAM R024; PRN 26722).

Condition: Unknown Management: Management Category: Visited:

PRN 21397 Burfa Bank Quarry I Post medieval Quarry

Former quarry marked on OS 1905 map

Condition: Unknown Management: Management Category: Not evaluated Visited:

Compartment: 421/6073 NGR SO2780060888

421/6072 Compartment: NGR SO2760062900

Compartment: NGR SO2823960862

Compartment: NGR SO2805162823

421/6072

Compartment:

NGR SO2819062810

421/6072

421/6073

Forest Enterprise Archaeological Survey 1996 Clwyd-Powys Archaeological Trust	Radnor
PRN 21398 Burfa Bank quarry II Quarry Post medieval	Compartment: 421/6073 NGR SO2843560697
Former quarry marked on OS 1905 map. Lies just outside FE boundary.	
Condition: Unknown Management: Management Category: Not evaluated Visited:	
PRN 26322 Burfa find II Find Post medieval	Compartment: 421/6073 NGR SO2773061100
Post medieval pottery from fieldwalking.	
Condition: Management: Management Category: E Visited:	
PRN 26331 Burfa farm hollow-way Hollow way Medieval	Compartment: 421/6073 NGR SO2775061050
Hollow-way starting at Offa's Dyke running west for c50m (CPAT visit 1995).	
Condition: Management: Management Category: C Visited: 04/05/95	
PRN 26722 Offa's Dyke {S} Bank Dark Age	Compartment: 421/6073 NGR SO2792061280
Scheduled area of Offa's Dyke (Cadw).	
Condition: Management: Scheduled Ancient Monument R24. Management Category: B Visited:	
PRN 21395 Radnor compartment 6074 Compartment Multiperiod	Compartment: 421/6074 NGR SO2843461102

Former deciduous woodland (PRN 21808) which formed part of Burfa Bank. The southern part of the compartment was unwooded and lay within Burfa Bank Hillfort (SAM R013;PRN 312). The western boundary of the compartment lies on the national boundary. The compartment is crossed by former rides.

Condition: Unknown Management: Management Category: Visited:

Forest Enterprise Archaeological Survey 1996	
Clwyd-Powys Archaeological Trust	

Radnor

Clwyd-Powys	Clwyd-Powys Archaeological Trust				
PRN Hillfort	312 Burfa Bank Hillfort {S} Iron Age	Compartment: 421/6074 NGR SO2843061010			
Multivallate co	ntour fort. Oblique barbican entrance on NE. Roman pottery ploughed	from interior.			
Condition: Management: Scheduled A Management (Visited:	Ancient Monument R13. <i>Category:</i> B				
PRN 19 Find	191 Burfa Bank Hillfort Flints Prehistoric	Compartment: 421/6074 NGR SO2843061010			
Dump of unwo	orked flint nodules found in north east corner of Burfa Hillfort in 1930s(?)			
Condition: Management: Management (Visited:	Category: E				
PRN 26 Find	307 Burfa find I Multiperiod	Compartment: 421/6074 NGR SO2820061200			
Post medieval	pottery and prehistoric flints from fieldwalking.				
Condition: Management: Management (Visited:					
PRN 21 Compartment	393 Radnor compartment 6075 Multiperiod	Compartment: 421/6075 NGR SO2908061951			
Former decidu was known as	uous woodland. The northeasten part formed part of Knill Wood (PRN : Hazel Point. The northen boundary lies on the national boundary. It is	21802), while the southern part crossed by several rides.			
Condition: Unknown Management: Management (Visited:					

PRN 21392 Radnor compartment 6076 Compartment Multiperiod

Compartment: 421/6076 NGR SO2967762395

Former deciduous woodland which formed part of Knill Wood (PRN 21802). The northern boundary lies on the national boundary while the eastern lies on the parish boundary. It is crossed by several rides.

Condition: Unknown Management: Management Category: Visited:

PRN 21394 Ross's Green Building

Post medieval

421/6076 Compartment: NGR SO2993362690

Building and associated small enclosures within former woodland. Possibly a woodman or gamekeeper's dwelling. It lies within Knill Wood, but close to the boundaries of Deep Moors Wood, Nash Wood and Caen Wood. Not named on OS 1905 map.

Condition:

Remains of building survive to c.3ft high, covered in undergrowth. Vegetation includes yew, gooseberry, bluebells, snowdrops, and dog's mercury.

Management:

Maintain in present condition. Avoid use of heavy machinery near or on site. Do not restock in future. Management Category: C

Visited: 13/06/96

PRN	21391	Radnor compartment 6077	Compartment:	421/6077
Compartm	nent	Multiperiod	NGR SO2954662758	1

Former deciduous woodland. The eastern part formed part of Deep Moors Wood (PRN 21800), while the western was part of Upper Radnor Wood (PRN 21801). The eastern boundary lies along the parish boundary and the boundary with Caen Wood, while the southern lies along the national boundary. The compartment is crossed by former rides.

Condition: Unknown Management: Management Category: Visited:

PRN 21388 Radnor compartment 6078 Compartment Multiperiod

Compartment: 421/6078 NGR SO3049863136

Formerly mixed woodland forming part of Caen Wood (PRN 21799), Crossed by a number of rides. The southwestern edge of the compartment forms the boundary between Caen Wood and Deep Moors wood, and also the parish boundary. The south edge of the compartment runs along the national boundary.

Condition: Unknown Management: Management Category: Visited:

PRN 31139 Cold Harbour House Post medieval

Listed building

Condition: Management: Establish location in relation to FE boundary. Management Category: Not evaluated Visited: 11/03/96

Compartment: 421/6078 NGR SO3075063360

PRN 21390 Radnor compartment 6079 Compartment Multiperiod

Compartment: 421/6079 NGR SO3054962735

Formed part of former deciduous wood known as Nash Wood (PRN 21798). The northern boundary lies along the national boundary while the western lies along a parish boundary and the boundary between Nash and Knill woods. The southern boundary is defined by more recent quarrying activity. A number of former rides also cross the compartment.

Condition:	
Unknown	
Management.	:
Management	Category:
Visited:	

PRN	21389	Radnor compartment 6080	Compartment:	421/6080
Compartment		Multiperiod	NGR SO3123963242	

Former mixed woodland. The northern half was within Caen Wood, while the southern was in Nash Wood. Crossed by a number of rides and the national boundary which runs along the former boundary between Nash and Caen woods.

Condition: Unknown Management: Management Category: Visited:

PRN 17219 Folly Farm coal mine Mine Modern

Abortive coal mine attracting investors 1912-15. No coal located (Parker W.K., 1983, 10-27).

Condition: Management: Management Category: E Visited:

PRN 21809 Navages Wood Managed Woodland Unknown

Former managed deciduous woodland

Condition: Unknown Management: Landscape requires field evaluation. Management Category: A Visited: NGR SO3150063300

421/6080

Compartment:

Compartment: 421/6089 NGR SO2673159386

PRN 21400 Radnor compartment 6089 Compartment Multiperiod

The compartment was largely a former deciduous woodland known as Navages Wood, apart from the highest part in the south which was former rough grazing and furze. The eastern boundary lies on the national boundary while the western and southern lies on the parish boundary.

Condition: Unknown Management: Management Category: Visited:

PRN 21401 Radnor compartment 6090 Multiperiod Compartment

Former area of deciduous woodland lying either side of Stanner Rocks. The eastern boundary lies on the national boundary.

Condition: Unknown Management: Management Category: Visited:

PRN 21402 Stanner Cottages Building Post medieval

Site of Stanner Cottage marked on OS 1905 map. Lies on or close to the FE legal boundary.

Condition: Unknown Management: Management Category: Not evaluated Visited:

PRN 21810 Worsell Wood Managed Woodland Unknown

Former deciduous woodland. The woodland cover has probably not been continuous, at least on the summit as Bronze Age barrows have been constructed there.

Condition: Unknown Management: Landscape requires field evaluation. Management Category: A Visited:

421/6089 Compartment:

NGR SO2675059138

Compartment: 421/6090 NGR SO2658258722

Compartment: 421/6090 NGR SO2627258302

421/6098 Compartment: NGR SO2581757750

PRN 21399 Radnor compartment 6098 Compartment Multiperiod

Compartment: 421/6098 NGR SO2587757851

Former deciduous woodland known as Worsell wood(PRN 21810). Crossed by a single ride. Contains 2 scheduled barrows (SAM RD151;PRN 23102,23103) which lie on top of hill.

Condition:	
Unknown	
Management:	
Management Cate	gory:
Visited:	

PRN	23102 Worsell Wood burial mound II {S}	Compartment: 421/6098
Barrow	Prehistoric	NGR SO2586057830

Low mound/cairn, ovoid in shape 6m by 4m, built of igneous blocks c0.45m and only 0.35m high maximum. slightly larger at west end where there is a tree stump. Volcanic bedrock c0.20m from surface of ground. Mound situated c13m north of forestry path and c3metres directly east of mound I. (CPAT 1995).

Condition:

Management: Scheduled Ancient Monument R151 Management Category: B Visited: 01/06/95

PRN	23103	Worsell Wood burial mound I {S}	Compartment:	421/6098
Barrow		Prehistoric	NGR SO2586057830	

Circular mound 10.5m diameter and 2m high at centre. Made of stone blocks c0.5m diameter. Approximately 11 small trees on mound. The mound is intact with no obvious robbing trench. No surrounding ditch (CPAT 1995).

Condition:

Management: Scheduled Ancient Monument R151. Management Category: B Visited: 01/06/95

PRN 21811 Bradnor Wood Managed Woodland Unknown

Former managed woodland. By 1905 the wood had been divided into 3. The areas are Bradnor Wood, Bradnor Coppice which contains pollarded tree, and Bradnor Plantation, which may have been added onto the side of Bradnor Wood.

Condition: Replanted with conifers. The pollarded trees survive in the coppice. Management: Landscape requires field evaluation. Management Category: A Visited: 14/05/96

Compartment: 421/6100 NGR SO2762257829

PRN 21403 Radnor compartment 6100 Compartment Multiperiod

Compartment: 421/6100 NGR SO2767557889

A formerly largely wooded compartment consisting of unenclosed rough grazing to northeast, to the southwest of which was a conifer plantation known as Bradnor Plantation. The main central part of the compartment formed Bradnor Wood (PRN 21811), to the southwest of which was Bradnor Coppice. Bradnor Coppice was known as Priest's Coppice on the tithe map. The parish boundary runs along the boundary between Bradnor Coppice and Bradnor Wood.

Condition: Unknown Management: Management Category: Visited:

PRN Pollard	21404	Bradnor Coppice Pollards Post medieval	Compartment NGR SO2737558			
A line of four pollarded oaks in the former Bradnor Coppice.						

Condition:

Quarry

All four survive and are good examples of formerly pollarded oaks. Management: Shading should be controlled. Do not fell pollards. Management Category: C Visited: 13/06/96

PRN 21405 Bradnor Wood quarry

Post medieval

Former quarry shown on OS 1905 map.

Condition: Unknown Management: Management Category: Not evaluated Visited:

PRN 21406 Bradnor Bank Earthwork Unknown

Bank of unknown type marked on 1905 OS map. Lies on or close to the FE boundary. Runs from SO27855800 to SO28025768.

Condition: Unknown Management: Establish location in relation to FE boundary. Management Category: Not evaluated Visited: Compartment: 421/6100 NGR SO2759957709

Compartment: 421/6100 NGR SO2799757854 Forest Enterprise Archaeological Survey 1996 Clwyd-Powys Archaeological Trust

PRN 21808 Burfa Bank Wood Managed Woodland Unknown

Former managed woodland on slopes of Burfa Bank.

Condition: Unknown Management: Landscape requires field evaluation. Management Category: A Visited:

PRN 21812 Radnor Forest Landscape

A medieval hunting reserve. Originally established by the Marcher Lords, but held directly by the Crown after the accession of Edward IV. Unlikely to have been forested in the modern sense, probably largely wasteland.

Condition: Parts now forested. Management: Landscape requires field evaluation. Management Category: A Visited:

21797 Forest Wood PRN Managed woodland Unknown

An managed deciduous woodland in 1905. It probably existed as a distinct entity from the Norman period at least because the parish boundary follows its southern margin. The deeply sunken rides suggest management for a considerable period of time.

Condition:

Largely replanted with conifers or American Red Oak. The rides contain indigenous tree species. Management: Landscape requires field evaluation. Management Category: A

Visited: 04/12/96

PRN 21798 Nash Wood Managed woodland

Unknown

NGR SO3057162655 Former deciduous woodland, probably managed for a considerable period of time judging by the deeply cut rides. By

1905 large parts had been replanted with conifers.

Condition: Planted with conifers. Ancient woodland indicators growing in the wood. Management: Landscape requires field evaluation. Management Category: A Visited: 17/06/96

Compartment:

Multiple

Radnor

Multiple Compartment:

NGR SO2001765542

Multiple Compartment: NGR SO2344867319

Multiple

Compartment:

NGR SO2844160909

Medieval

Forest Enterprise Archaeological Survey 1996 Clwyd-Powys Archaeological Trust Radnor

Ciwya-Powys Archaeological T	rust		
PRN 21799 Caen Wood Managed woodland	Unknown	Compartment: NGR SO3041763120	Multiple
Former managed woodland. Deep	ly sunken rides suggest management over a con	siderable period of time.	
Condition: Replanted with conifers, but woo Management: Landscape requires field evalua Management Category: A Visited: 17/06/96	odland indicator species growing. tion.		
PRN 21800 Deep Moors Managed woodland	Nood Unknown	Compartment: NGR SO2971962868	Multiple
Former managed woodland. Sunk	en rides suggest management over a considerat	le period of time.	
Condition: Largely planted with conifers, th Management: Landscape requires field evalua Management Category: A Visited: 17/06/96	ough woodland indicator species growing tion.		
PRN 21801 Upper Radno Managed woodland	r Wood Unknown	Compartment: NGR SO2922162503	Multiple
Former decoduous woodland. Ma	rked as brushwood on 1905 OS map.		
Condition: Unknown Management: Landscape requires field evalua Management Category: A Visited:	tion.		
PRN 21802 Knill Wood Managed woodland	Unknown	Compartment: NGR SO2960262375	Multiple
Former managed woodland			
Condition: Unknown Management: Landscape requires field evalua Management Category: A Visited:	tion.		

PRN 21803 Warren Plantation Plantation

Post medieval

Compartment: Multiple NGR SO1836560780

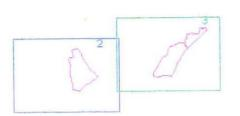
A conifer plantion on 1905 map. The area may also have had a recreational purpose as there are a number of rides heading towards the Water-break-its-neck waterfalls.

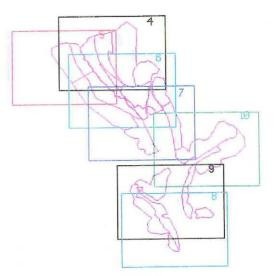
Condition:

Replanted with conifers, although many pre-FE conifers grow. Management: Landscape requires field evaluation. Management Category: A Visited: 17/06/96

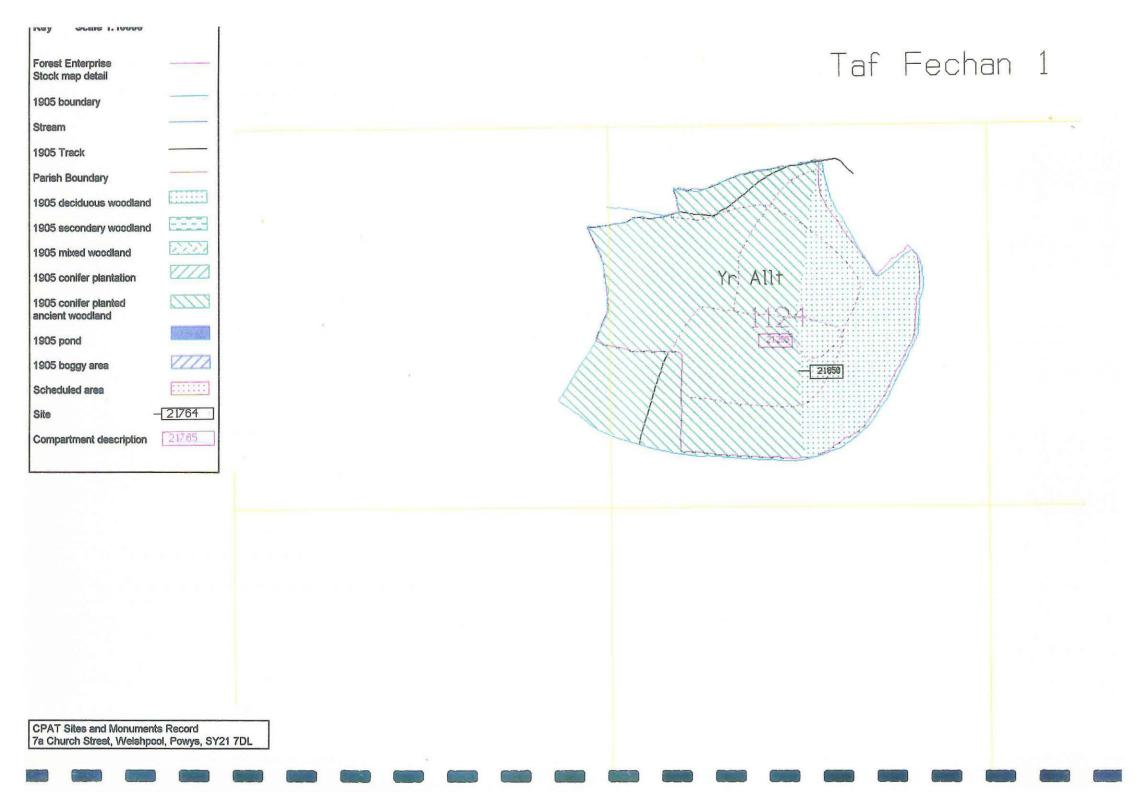
Forest Enterprise Archaeological Survey 1996 Clwyd-Powys Archaeological Trust

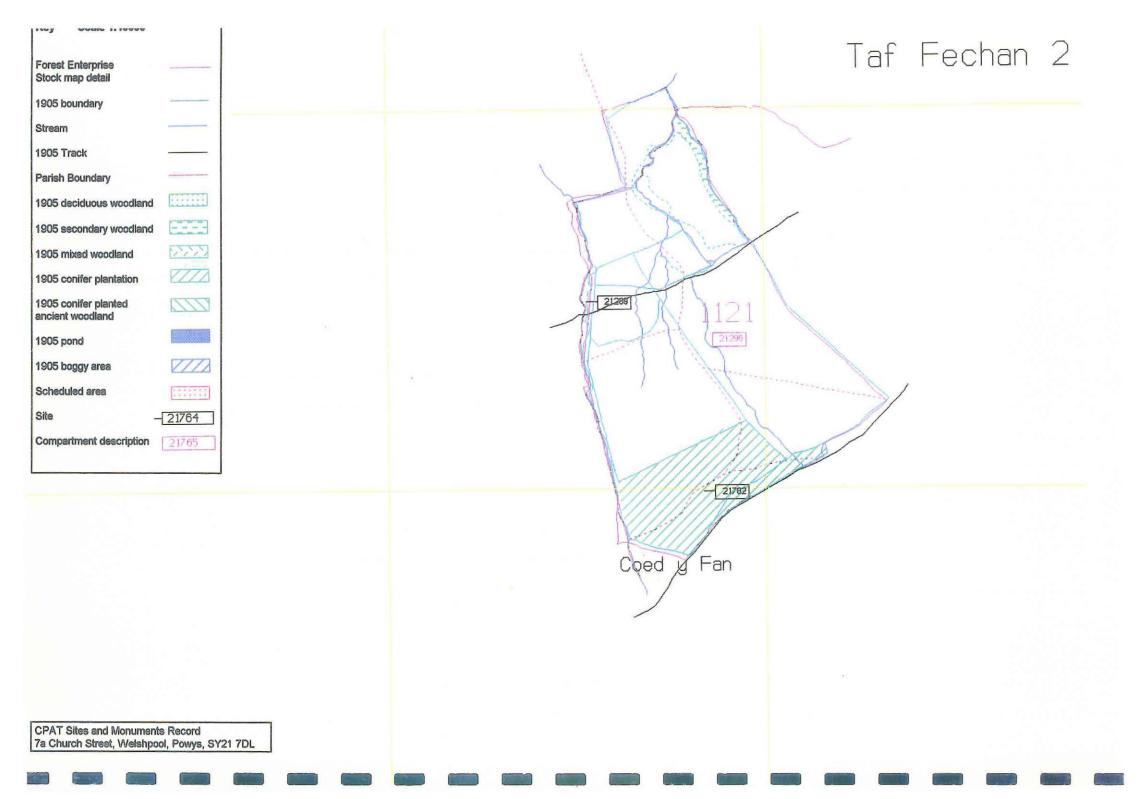
Taf Fechan

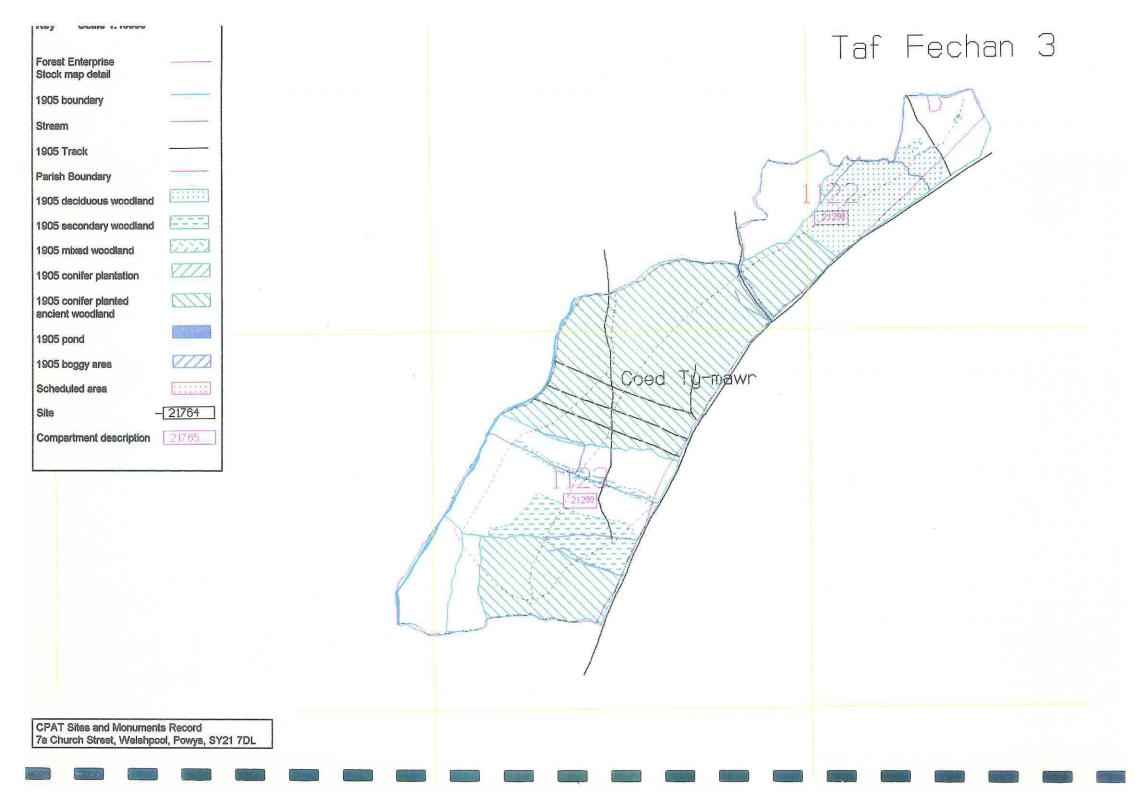


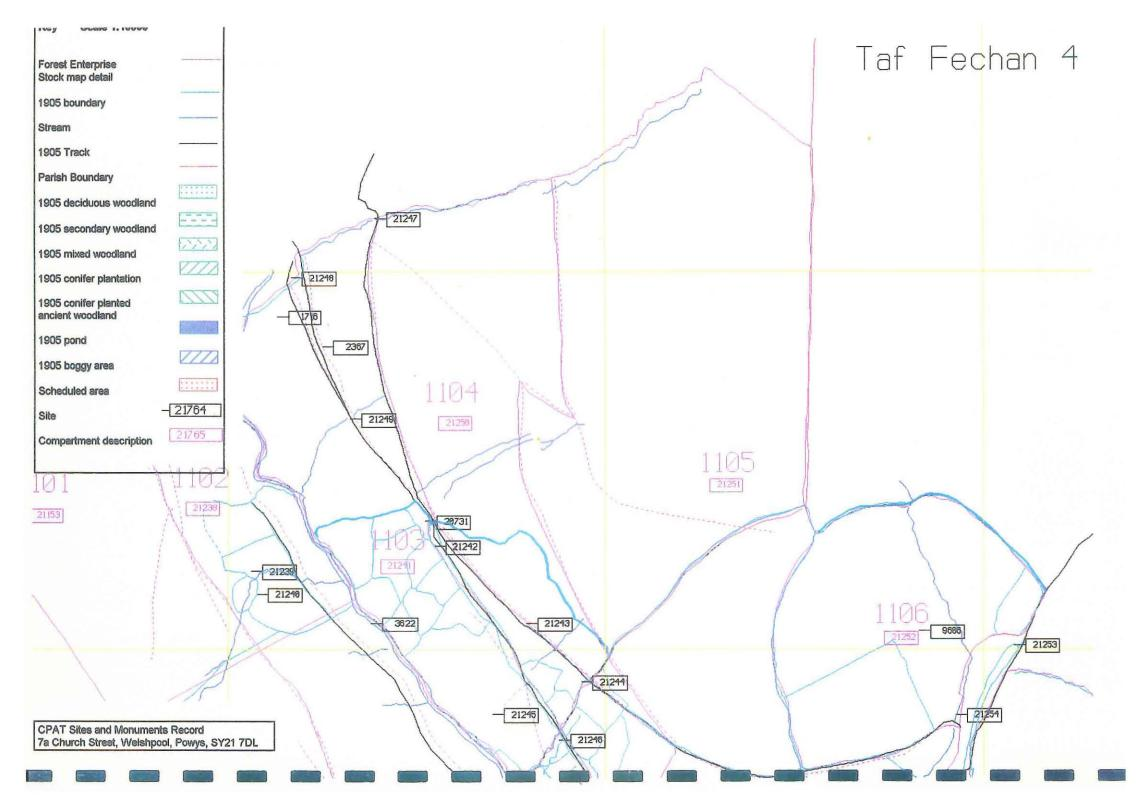


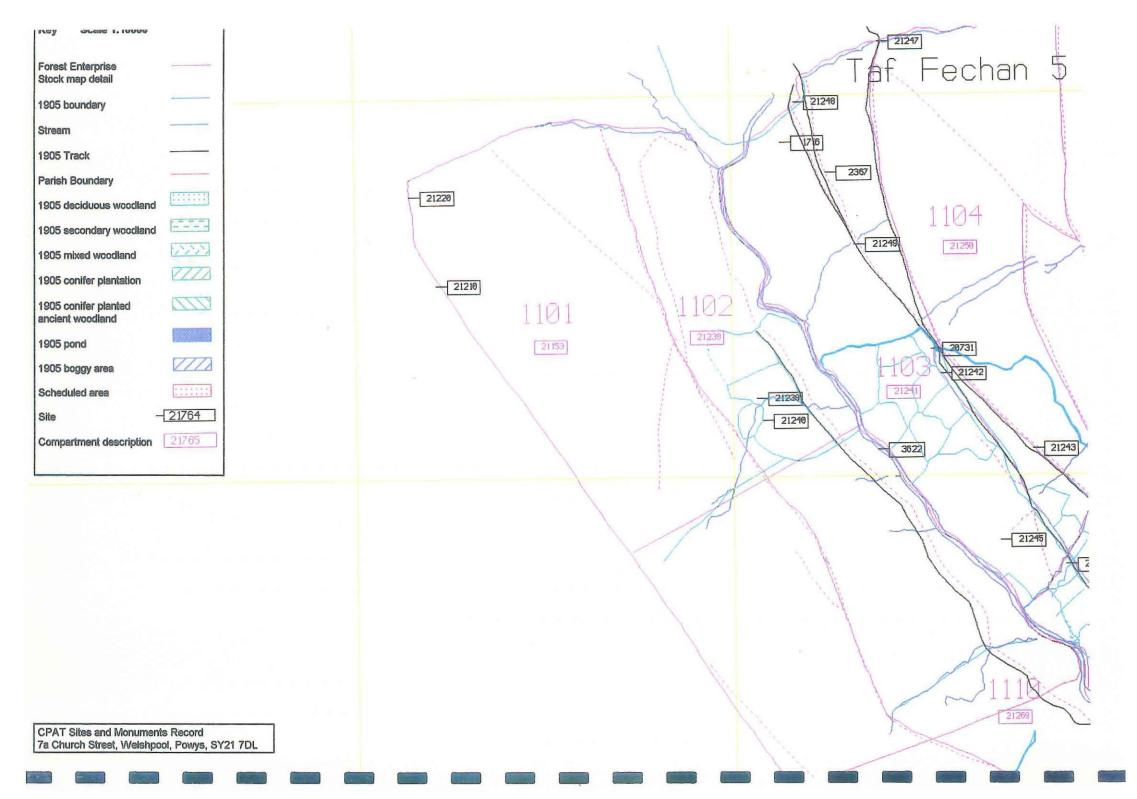
30/07/96 - Report 191, CPAT Sites and Monuments Record 7a Church Street, Welshpool, Powys, SY21 7DL Tel: 01938 553670 Fax: 01938 552179

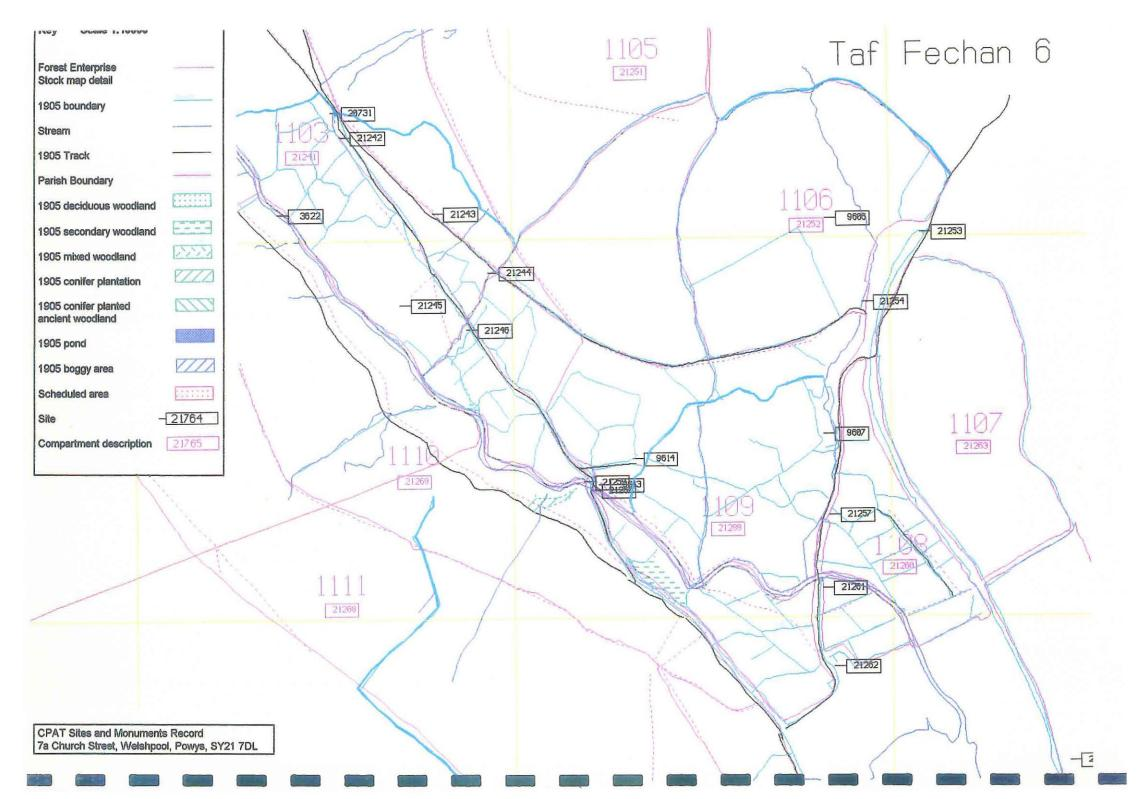


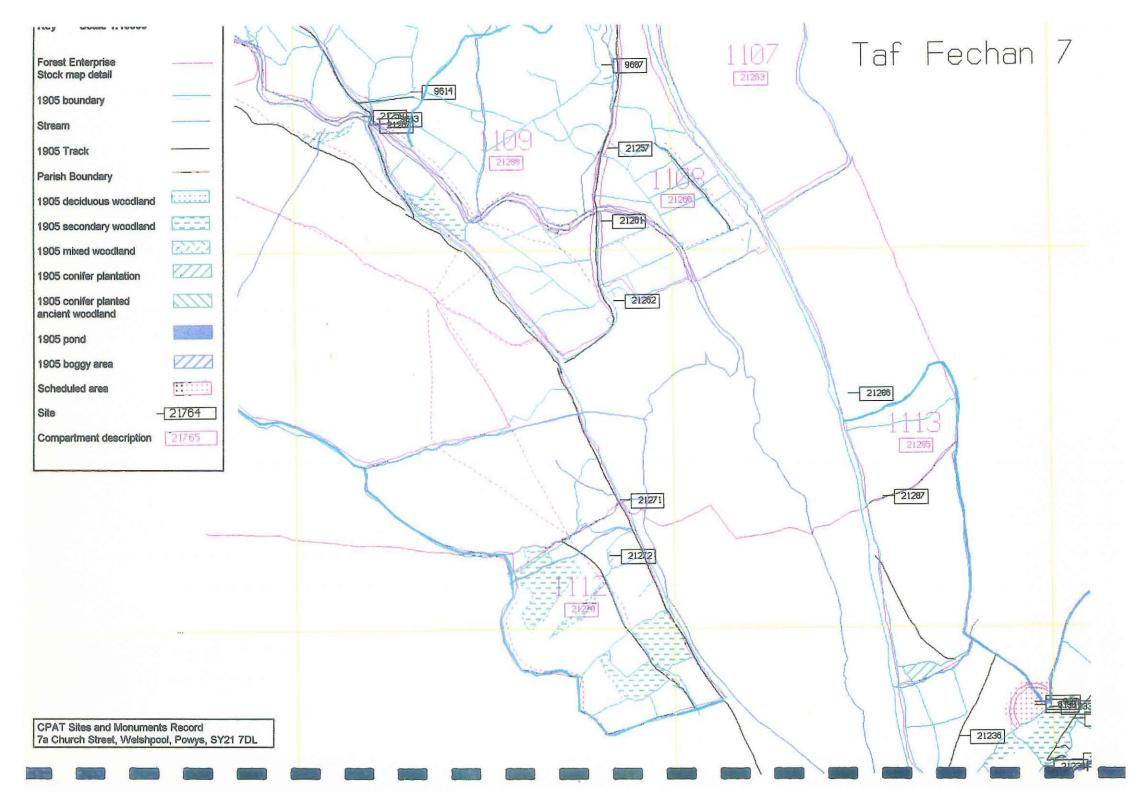


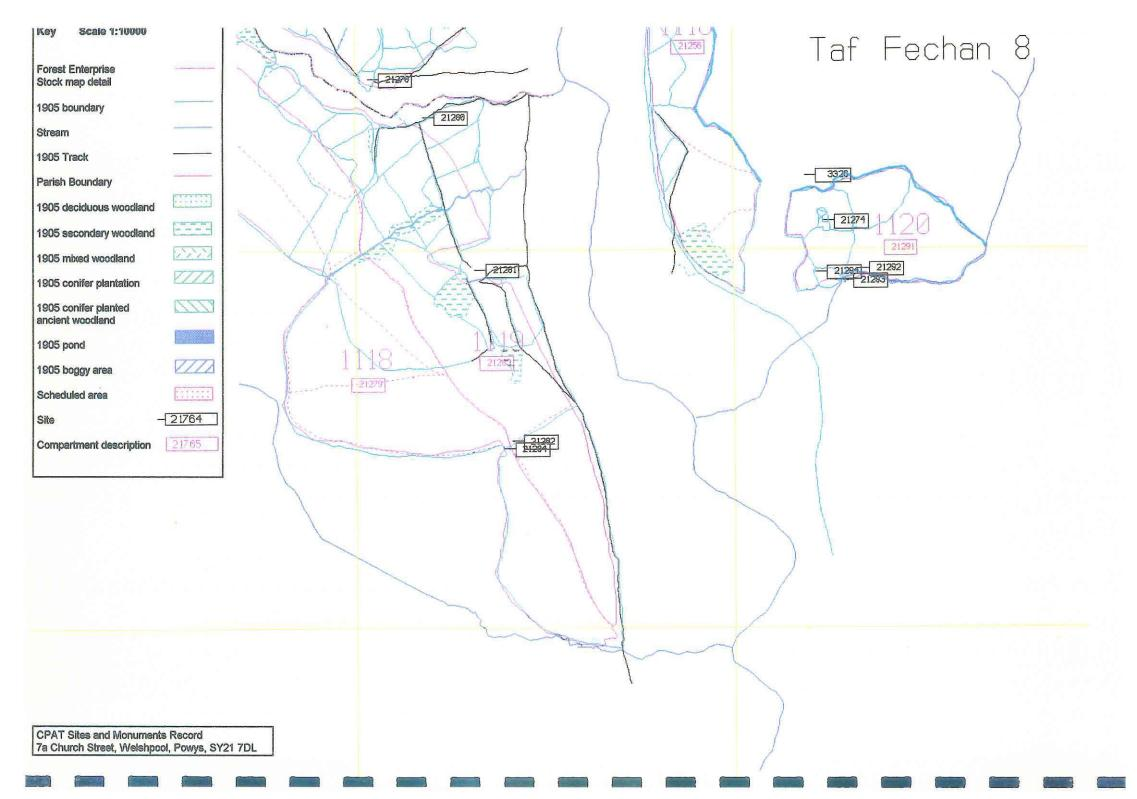


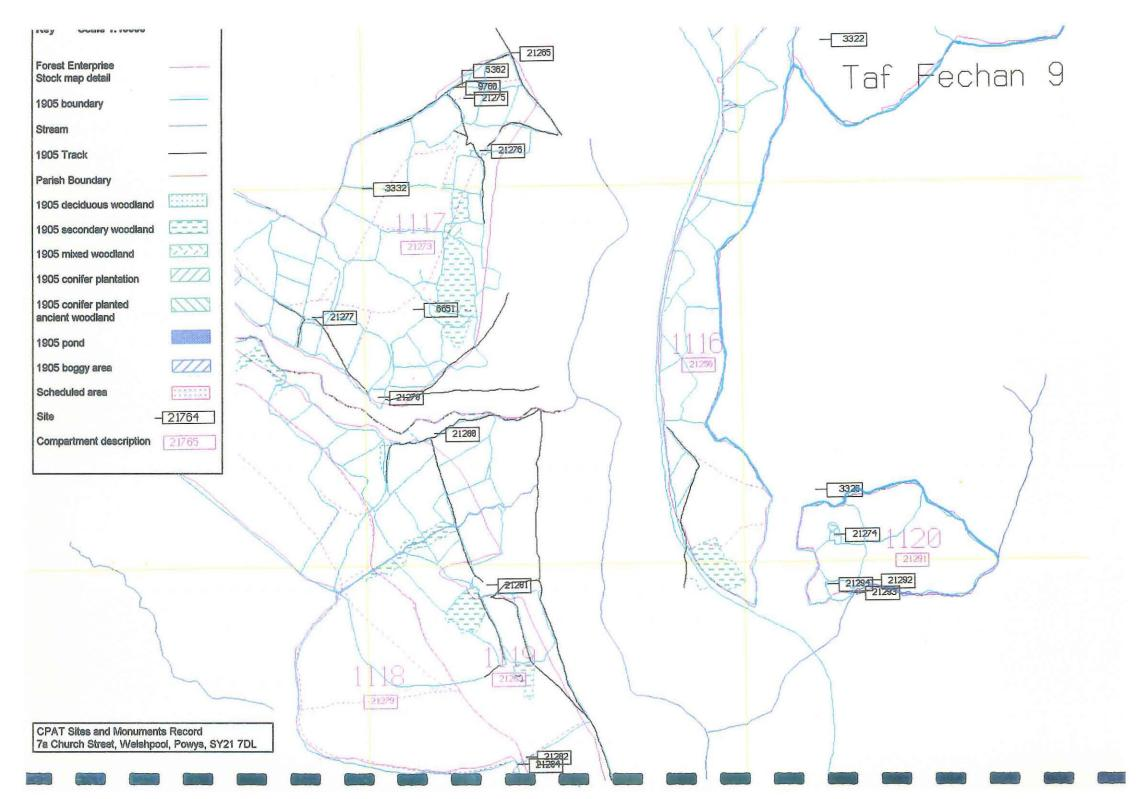


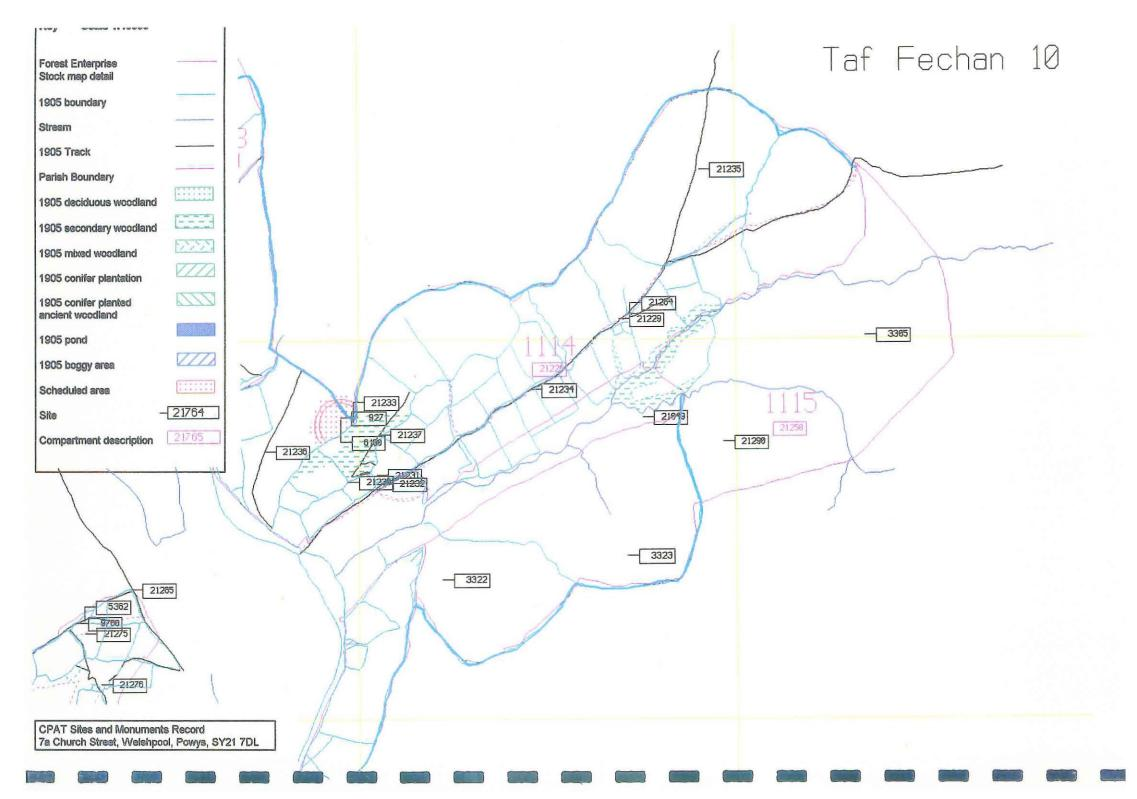












Forest Enterprise Archaeological Survey 1996 Clwyd-Powys Archaeological Trust	Taf Fechan
PRN 21153 Taf Fechan compartment 1101 Compartment Multiperiod	Compartment: 411/1/1101 NGR SO0260017400
Former rough pasture with single field boundary in S of compartment associated with LLwyn-on.	
Condition: Management: Management Category: Visited:	
PRN 21210 Taf Fechan compartment 1101 Trig point Trig point Modern	Compartment: 411/1/1101 NGR SO0221517513
On or close to legal FE legal boundary.	
Condition: Management: Establish position in relation to FE boundary. Management Category: Not evaluated Visited:	
PRN 21220 Taf Fechan compartment Boundary Stone Boundary stone Post medieval	Compartment: 411/1/1101 NGR SO0214617746
Condition: Management: Establish position in relation to FE boundary. Management Category: Not evaluated Visited:	
PRN 21238 Taf Fechan compartment 1102 Compartment Multiperiod	Compartment: 411/1/1102 NGR SO0303217498
Former enclosed land of Llwyn-on including stone-walled fields. Walls built of large rounded stones gathered from land.	
Condition: Field walls and house site in good condition. Management: Restocking should avoid stone walls and house site. Felling of deciduous trees on house walls. Management Category: Visited:	
PRN 21239 Llwyn-on farmstead	Compartment: 411/1/1102

Farmstead Post medieval

Compartment: 411/1/1102 NGR SO0306217208

Stone-walled, rectangular enclosure on banks of stream containing at least two rectangular one-roomed, stone-built buildings and another possible brick lean-to. Walls of rounded stone from fields. Roof possible of slate Approached by track leading to bridging point over stream. Associated stone-walled fields. Build suggests 17th century date or earlier.

Condition:

Walls stand to maximum of 1.5m, moss covered with some deciduous trees. Management: Remove felled tree which is partly across site. No restocking of farmstead area. See detailed recommendations in report 1996. Management Category: B* Visited: 29/05/96 PRN 21240 Llwyn-on fields Compartment: 411/1/1102 Wall NGR SO0307717148 Post medieval Irregularly shaped fields associated with Llwyn-on farmstead. Fields bounded by stone walls. Condition: To east of stream stone walls survive to c0.5m high: in clear fell. To west walls run into forest. Management: Avoidance of walls by heavy machinery. Restocking should be kept c3m on each side. Management Category: B Visited: 29/05/96 PRN 21241 Taf Fechan compartment 1103 Compartment: 411/1/1103 NGR SO0333717194 Compartment Multiperiod Former enclosed land of Blaen Taf Fechan. Rough grazing to northern end of valley. Condition: Field boundaries appear to be largely destroyed. Management: Management Category: Visited: PRN 1716 Lower Neuadd Reservoir Stone Compartment: 411/1/1103 NGR SO0313017880 Standing stone Bronze Age Tapering erect stone c1m high. 0.9m x 0.4m basal cross- section. Basal packing stones apparent. Condition: Management: Mark area around. Do not restock immediate area. Avoid use of heavy machinery in vicinity. Management Category: B Visited: PRN 2367 Lower Neuadd Find Compartment: 411/1/1103 Find Neolithic ? NGR SO0325017800 Flint flakes discovered on land ploughed for afforestation Mostly miniscule and derived from a grey podzol beneath peat (RCAHM archive). Not diagnostically mesolithic. Condition: Management: Management Category: E Visited: PRN 20731 Blaen Taf Fechan farmstead I Compartment: 411/1/1103 Farmstead Post medieval NGR SO0352417338 Former farmstead now largely destroyed. Condition: Virtually destroyed. Management: Management Category: D Visited:

PRN 21242 Blaen Taf Fechan farmstead II Farmstead Post medieval

Building belonging to Blaen Taf Fechan farmstead.

Condition: Largely destroyed. Management: Management Category: D Visited: 29/05/96

PRN 21245 Blaen Taf Fechan structure Structure Post medieval

Condition: Management: Management Category: Not evaluated Visited:

PRN 21246 Blaen Taf Fechan bridge II Bridge Post medieval

Bridge or culvert carrying track over stream.

Condition: Management: Management Category: Not evaluated Visited:

PRN 21247 Blaen Taf Fechan bridge III Bridge Post medieval

Bridge or culvert carrying track over stream.

Condition: Management: Management Category: Not evaluated Visited:

PRN 21248 Blaen Taf Fechan building Building Post medieval

Building of unknown function.

Condition: Management: Management Category: Not evaluated Visited: Compartment: 411/1/1103 NGR SO0354717272

Compartment: 411/1/1103 NGR SO0370216830

Compartment: 411/1/1103 NGR SO0387816763

Compartment: 411/1/1103 NGR SO0339118139

Compartment: 411/1/1103 NGR SO0316717984

Clwyd-Powys Archaeological Trust	Tat Fechan
PRN 21249 Blaen Taf Fechan bridge IV Bridge Post medieval	Compartment: 411/1/1103 NGR SO0332417611
Bridge or culvert carrying track over stream.	
Condition: Management: Management Category: Not evaluated Visited:	
PRN 21250 Taf Fechan compartment 1104 Compartment Multiperiod	Compartment: 411/1/1104 NGR SO0370917601
Former rough grazing with enclosed land in southern part of compartment.	
Condition: Management: Management Category: Visited:	
PRN 21243 Blaen Taf Fechan quarry Quarry Post medieval	Compartment: 411/1/1104 NGR SO0379117070
Former quarry.	
Condition: Management: Management Category: Not evaluated Visited:	
PRN 21244 Blaen Taf Fechan bridge I Bridge Post medieval	Compartment: 411/1/1104 NGR SO0393616915
Bridge or culvert carrying track over stream.	
Condition: Management: Management Category: Not evaluated Visited:	
PRN 21251 Taf Fechan compartment 1105 Compartment Multiperiod	Compartment: 411/1/1105 NGR SO0419717504
Former rough grazing with one field boundary running east-west along stream in so	uth of compartment.

Condition: Management: Management Category: Visited:

Forest Enterprise Archaeological Survey 1996

Forest Enterprise Archaeological Survey 1996 Clwyd-Powys Archaeological Trust	Taf Fechan
PRN 21252 Taf Fechan compartment 1106 Compartment Multiperiod	Compartment: 411/1/1106 NGR SO0478217033
Former rough grazing with one rectangular field towards southern end of compartme east above tunnel entrance.	ent and one irregular field to north-
Condition: Management: Management Category: Visited:	
PRN 9606 Gorlan Tyn y Waen House Site House Post medieval	Compartment: 411/1/1106 NGR SO0483017050
House site (CPAT 1981)	
Condition: Management: Management Category: Not evaluated Visited: 17/03/81	
PRN 21253 Taf Fechan tunnel Tunnel Modern	Compartment: 411/1/1106 NGR SO0508117012
Former railway tunnel.	
Condition: Management: Management Category: Not evaluated Visited:	
PRN 21254 Torpantau station Railway station Modern	Compartment: 411/1/1106 NGR SO0492716829
Former railway station now largely destroyed.	
Condition: Largely destroyed. Management: Management Category: D Visited:	
PRN 21263 Taf Fechan compartment 1107 Compartment Multiperiod	Compartment: 411/1/1107 NGR SO0520316509

Former rough grazing with no field boundaries other than former boundary between rough and enclosed land,

Condition: Management: Management Category: Visited:

Forest Enterprise Archaeological Survey 1996 Clwyd-Powys Archaeological Trust	Taf Fechan
PRN 21260 Taf Fechan compartment 1108 Compartment Multiperiod	Compartment: 411/1/1108 NGR SO0500216209
Former fields of Llwyn-y-dylluan (?): regular rectangular in outline, probably 19th cen	tury in date.
Condition: Part felled 1994? and walls damaged Management: Management Category: Visited:	
PRN 21261 Pont-y-Llwyn Bridge Post medieval	Compartment: 411/1/1108 NGR SO0481616078
Bridge carrying road over stream	
Condition: Intact Management: Management Category: D Visited:	
PRN 21288 Taf Fechan compartment 1109 Compartment Multiperiod	Compartment: 411/1/1109 NGR SO0450416415
Fields associated with farmsteads of Tyn-y-waen and Llwyn-y-dylluan.	
Condition: Management: Management Category: Visited:	
PRN 9607 Pedolau farmstead Farmstead Post medieval	Compartment: 411/1/1109 NGR SO0482216484
Former farmstead.	
Condition: Building partially knocked down. Management: Maintain in safe condition. Sited in play area. Suitable site for interpretation board. Management Category: C Visited: 29/05/96	
PRN 9613 Cwm-y-fedwen farmstead Farmstead Post medieval	Compartment: 411/1/1109 NGR SO0422616350
Former farmstead including stone house.	
Condition: Restored by FE for public use Management: Maintain. Interpretation board? Management Category: C Visited: 29/05/96	

PRN	9614	Tyn-y-waen	farmstead
Farmstead			Post medieval

Former farmstead including stone building and associated fields.

Condition:

Only one stone wall surviving adjacent to FE road. Rubble of building in adjacent area. Management:

Do not restock. Keep heavy machinery clear. Management Category: D Visited: 29/05/96

PRN 21257 Llwyn-y-dylluan farmstead

Farmstead Post medieval

Former farmstead of rectangular stone building with slate roof.

Condition: Restored and modified for use as shelter for public. Management: Maintain building. Interpretation board? Management Category: C Visited: 29/05/96

PRN 21259 Tyn-y-waen plantation Plantation

Modern

Plantation of 19th century date: European larch. Adjacent to farmstead and stream.

Condition: Management: Management Category: D Visited: 29/05/96

PRN 21262 Ystrad-gynwyn farmstead Farmstead Post medieval

Former farmstead including stone house.

Condition: House restored and occupied Management: Outside FE boundary Management Category: C Visited: 29/05/96

PRN 21267 Pont Cwm-y-fedwen Post medieval Bridge

Bridge carrying road over stream.

Condition: Intact Management: Management Category: D Visited: 29/05/96

411/1/1109 Compartment: NGR SO0418616358

Compartment:

NGR SO0484615868

411/1/1109

411/1/1109 Compartment: NGR SO0420316335

Compartment: 411/1/1109 NGR SO0431616420

Compartment: 411/1/1109 NGR SO0483516267

Compartmen		Fechan compartment 1110 Multiperiod	Compartment: 411/1/1110 NGR SO0346816420	
Former rough grazing with field boundary adjacent to stream in southern part of compartment				
Condition: Management Management Visited:				
PRN House	3622 Taf F	Fechan Building Post medieval	Compartment: 411/1/1110 NGR SO0338017070	
		building 12m long by 3.5m wide with turfed over walls rem rance midway along NE side. Possibly a longhouse.	naining up to 0.3m high. Partition	
Condition: Walls up to Management Include in r Management Visited:	t: iperian zone	e. Avoid use of heavy machinery. Keep free of scrub. C		
PRN 2 Compartmen		Fechan compartment 1111 Multiperiod	Compartment: 411/1/1111 NGR SO0350816207	
Compartmen	ıt		NGR SO0350816207	
Compartmen	nt h grazing wir t:	Multiperiod	NGR SO0350816207	
Compartmen Former rough Condition: Management Management Visited:	nt h grazing wi t: t Category: 1270 Taf F	Multiperiod	NGR SO0350816207	
Compartment Former rough Condition: Management Management Visited: PRN 2 Compartment	nt h grazing wit t: t <i>Category:</i> 1270 Taf F nt h grazing an	Multiperiod th field boundaries only on FE boundary with common and Fechan compartment 1112	NGR SO0350816207 d in south-east corner. <i>Compartment:</i> 411/1/1112 NGR SO0477915034	
Compartment Former rough Condition: Management Management Visited: PRN 2 Compartment Former rough	nt h grazing wit t: t Category: 1270 Taf F tt h grazing an bartment.	Multiperiod th field boundaries only on FE boundary with common and Fechan compartment 1112 Multiperiod	NGR SO0350816207 d in south-east corner. <i>Compartment:</i> 411/1/1112 NGR SO0477915034	

NGR S00485715342

PRN 21271 Pentre-y-wernen farmstead Farmstead Post medieval

Forest Enterprise Archaeological Survey 1996

Clwyd-Powys Archaeological Trust

Former farmstead

Condition: Management: Management Category: Not evaluated Visited:

	chaeological Trust	Tur i conun
PRN 21272 Farmstead	Ddol Fach farmstead Post medieval	Compartment: 411/1/1112 NGR SO0482915193
Former farmstead		
Condition: Management: Management Cate Visited:	gory: Not evaluated	
PRN 21285 Compartment	Taf Fechan compartment 1113 Multiperiod	Compartment: 411/1/1113 NGR SO0560915504
Former rough past	ure with field boundary on FE boundary and around Dan-yr-allt co	ttages
Condition: Management: Management Cate Visited:	gory:	
PRN 21286 House	Dan-yr-allt cottages Post medieval	Compartment: 411/1/1113 NGR SO0546515618
Former cottages		
Condition: Management:	gory: Not evaluated	
PRN 21287 Quarry	Dan-yr-allt quarry I Post medieval	Compartment: 411/1/1113 NGR SO0555415347
Former quarry		
Condition: Management: Management Cates Visited:	gory: Not evaluated	
0011 04000	T-5 F	Comparing ant: 414/4/444

PRN 21228 Taf Fechan compartment 1114 Compartment Multiperiod

Forest Enterprise Archaeological Survey 1996

Compartment: 411/1/1114 NGR SO0650114900

Taf Fechan

Former enclosed landscape of rough improved pasture with areas of underwood on the northern side of Cwm Callan, part of PRN 21849. Forest perimeter lies on the historic boundary between common and improved land. The field boundaries are generally irregular.

Condition:

Field boundaries survive as stone walls and hedges. Parts of the compartment have been retained as agricultural land Management: Management Category: Visited:

411/1/1114

PRN 927 Dol y Gaer Hillfort {S} Hillfort Iron Age

Compartment: 411/1/1114 NGR SO0595014800

D-shaped univallate hilltop enclosure c135m x 85m. Bounded by steep natural slopes on SE side and elsewhere by semi-circular bank and ditch. Entrance at SW corner. Part excavated by P Murray Threipland in 1950s(?). Part of NW now destroyed by quarrying. Casual finds from interior (PRN 6198)

Condition: Banks intact. Management: Scheduled Ancient Monument B123 Management Category: B Visited: 15/05/95

PRN	6198	Dol y Gaer Hillfort Find
Find		Post medieval

Fragments of post medieval pottery found in interior of Dol y Gaer hillfort (PRN 927) Casual find sometime before or during 1967. Now in National Museum of Wales.

Condition: Management: Management Category: E Visited:

PRN 21229 Blaen Callan Farmstead

Farmstead

Post medieval

Ruined farmstead with surviving outbuildings.

Condition:

Walls survive to first floor level. Cornerstones have been removed from walls, making it unstable. Management:

Work required to make site safe. Consultation required and archaeological record required before work commences. Management Category: C* Visited: 08/04/96

PRN 21230 Cwm Callan Limekiln Limekiln Post medieval

Limekiln situated close to area of underwood.

Condition: Management: Management Category: Not evaluated Visited:

PRN 21231 Cwm Callan limekiln building I Building Post medieval

Building apparently associated with limekiln PRN 21230

Condition: Management: Management Category: Not evaluated Visited: Compartment: 411/1/1114

NGR SO0668915055

Compartment:

NGR SO0595014791

Compartment: 411/1/1114 NGR SO0597014627

Compartment: 411/1/1114 NGR SO0604714645

Clwyd-Powys Archaeological Trust	Tai recitati
PRN 21232 Cwm Callan limekiln building II Building Post medieval	Compartment: 411/1/1114 NGR SO0605814622
One of two buildings apparently associated with Cwm Callan limekiln PRN 21230	
Condition: Management: Management Category: Not evaluated Visited:	
PRN 21233 Y Gaer sheepfold Sheepfold Post medieval	Compartment: 411/1/1114 NGR SO0599014786
Sheepfold lying on boundary between common and improved land and on or close t scheduled area of Dol-y-Gaer hillfort (PRN 927)	o FE legal boundary. Lies within
Condition: Management: Lies within scheduled area of Dol-y-Gaer hillfort Management Category: B Visited:	
PRN 21234 Cwm Callan Trackway I Road Post medieval	Compartment: 411/1/1114 NGR SO0645514872
Post medieval trackway on the line of a Roman Road according to OS map. Enters leaves at SO 05851444	compartment at SO 07301545 and
Condition: Road survives with patchy metalling and bounded on either side by stone walls Management: Management Category: C Visited: 08/04/96	
PRN 21235 Cwm Callan Trackway II Trackway Post medieval	Compartment: 411/1/1114 NGR SO0690415445
Track which runs from Cwm Callan over the hill to the Talybont valley. Enters the co meets Cwm Callan Trackway I at SO 06811519	ompartment at SO 06931565 and
Condition: Management: Management Category: C Visited:	
PRN 21236 Dol y Gaer trackway Trackway Post medieval	Compartment: 411/1/1114 NGR SO0574914710
Track running from valley to the common land. Enters the compartment at SO 0576 boundary at SO 05841492	1449 and meets the common
Condition: Management: Management Category: C Visited:	

Forest Enterprise Archaeological Survey 1996

Clwyd-Powys Archaeological Trust	Tai Fechan
PRN 21237 Cwm Callan limekiln trackway Trackway Post medieval	Compartment: 411/1/1114 NGR SO0605314754
Trackway running from Cwm Callan trackway I to limekiln and into an area of under 06131487	wood. From SO 06061461 to SO
Condition: Management: Management Category: C Visited:	
PRN 21264 Blaen Callan culvert Culvert Post medieval	Compartment: 411/1/1114 NGR SO0672115063
Culvert for stream running beneath trackway. Stone built and arched.	
Condition: Stone work survives in reasonably good order. Management: Management Category: D Visited: 08/04/96	
PRN 21290 Blaen-Callan sheepfold Sheepfold Post medieval	Compartment: 411/1/1114 NGR SO0696414733
Stone sheepfold in rough grazing area	
Condition: Management: Management Category: Not evaluated Visited:	
PRN 21258 Taf Fechan compartment 1115 Compartment Multiperiod	Compartment: 411/1/1115 NGR SO0709914810
Former enclosed fields south of Blaen Callan, part of PRN 21849. Rough grazing or	upper slopes of valley.
Condition: Management: Management Category: Visited:	
PRN 3305 Nant yr Ychain Cropmark	Compartment: 411/1/1115 NGR SO0734015010

NGR S00734015010

Circular cropmark c19m diameter (RAF AP 1947). Site not visible due for afforestation (OS 1976).

Bronze Age

Forest Enterprise Archaeological Survey 1996

Condition: Management: Management Category: E Visited:

Round barrow ?

PRN 3322 Neuadd Weir Circle Enclosure ? Unknown

Circular cropmark (OS 1964).

Condition: Management: Management Category: E Visited:

PRN 3323 Waun Rydd Circle Hut ? Bronze Age ?

Possible hut circle (OS 1964).

Condition: Management: Management Category: E Visited:

PRN 21256 Taf Fechan compartment 1116 Compartment Multiperiod

Former fields on valley side: generally regular in shape

Condition: Management: Management Category: Visited:

PRN 21273 Taf Fechan compartment 1117 Compartment Multiperiod

Former fields associated with Blaen-cai and Tyn-y-coed

Condition:

Field boundaries survive as stone walls and banks with some hedgerows. Management: Heavy machinery should avoid crossing banks and walls. Hedgerows should be left as wildlife routes Management Category:

Visited:

PRN 3332 Dol y Gaer Find Find Roman

Possible findspot of Roman Cornelian intaglio, said to have been found near Roman road, near Dol-y-Gaer (Anon 1911) Other possible findspot PRN 856.

Condition: Management: Management Category: E Visited:

Taf Fechan

411/1/1115 Compartment: NGR SO0622014370

411/1/1115 Compartment: NGR SO0671014430

Compartment: 411/1/1116 NGR SO0590113605

Compartment: 411/1/1117 NGR SO0510213799

Compartment: 411/1/1117 NGR SO0500014000

,	
PRN 5362 Tyn-y-coed limekiln Limekiln Post medieval	Compartment: 411/1/1117 NGR SO0527014264
Former limekiln with two flues. Diameter 6m, height 1.2m	
Condition: Roof caved in with deciduous tree in centre. Body of kilns intact. Management: Remove tree from on kiln and keep free of regeneration Management Category: C* Visited: 29/05/96	
PRN 6651 Cefn yr ystrad limekilns Limekiln Modern	Compartment: 411/1/1117 NGR SO0513013680
Several (4?) limekilns near quarry (PRN 19247) (Silvester, R J & Brassil, K S 1991,	19).
Condition: Partially intact in 1991. Management: Establish present condition. Avoid use of heavy machinery. Remove any trees affer Management Category: C Visited: 01/01/91	ecting the stability of the site.
PRN 9760 Tyn y Coed Green Lane Trackway Unknown	Compartment: 411/1/1117 NGR SO0525014260
Green lane known as an old drovers' road. Links lower valley with uplands.	
Condition: Sunken trackway bordered by hedgerow trees. Management: Manage in present state. Avoid use of heavy machinery Management Category: D Visited: 29/05/96	
PRN 21265 Pen-twyn Inn Public house Post medieval	Compartment: 411/1/1117 NGR SO0539414347
Former public house now destroyed.	
Condition: Slight remains of wall in car park. Management: None	

Management Category: D

Visited: 11/06/96

411/1/1117

PRN 21275 Tyn-y-coed trackway Trackway

Post medieval

Compartment: 411/1/1117 NGR SO0527214231

Compartment:

NGR SO0531414095

Sunken trackway linking lower valley with commons. Passes by kilns where it joins another old trackway and continues up hill as hollow way. Partially bordered by hedgerow trees.

Condition: In good condition with hedgerow trees. Management: Maintain in present condition. Avoid use of heavy machinery. Management Category: C Visited: 29/05/96

PRN 21276 Tyn-y-coed farmstead Farmstead Post medieval

Former farmstead including a stone building and associated trackway. Also stone cistern and water source in side of hill. Associated field boundaries up and down slope.

Condition:

Walls of house survive to c1m max. in part broken down. Pool formed where water runs from cistern. Management:

Avoid use of heavy machinery. Do not stock. Management Category: C Visited: 29/05/96

PRN 21277 Blaen-cai farmstead Post medieval

Farmstead

Former farmstead now only a triangular platform adjacent to stream and FE road. Some stone protruding from undergrowth.

Condition:

Platform mainly grass with some deciduous trees. Management: Maintain in present condition. Do not stock. Management Category: D Visited: 29/05/96

PRN 21278 Cwm-Cai farmstead Farmstead

Post medieval

Former farmstead now restored stone house, occupied.

Condition: Management: House outside FE boundary Management Category: C Visited: 29/05/96

PRN 21279 Taf Fechan compartment 1118 Compartment Multiperiod

Compartment: 411/1/1118 NGR SO0480313208

Former rough pasture on upper slopes with fields on lower slopes, associated with farms of Coed-cai and Llyngerau.

Condition: Management: Management Category: Visited:

29/07/96 - Report 191, CPAT Sites and Monuments Record 7a Church Street, Welshpool, Powys, SY21 7DL Tel: 01938 553670 Fax 01938 552179

Compartment: 411/1/1117 NGR SO0486213663

Compartment: 411/1/1117 NGR SO0503413449

29/07/96 - Report 191,	CPAT Sites and Monum	ients Record
7a Church Street, Welsh	pool, Powys, SY21 7DL	Tel: 01938 553670 Fax 01938 552179

PRN 21283 Taf Fechan compartment 1119 Compartment Multiperiod

Former fields associated with Llyngerau farmstead.

Condition: Management: Management Category: Visited:

PRN 21280 Coed-car farmstead Farmstead Post medieval

Former farmstead

Condition: Management: Management Category: Not evaluated Visited:

PRN 21281 Llyngerau farmstead Farmstead Post medieval

Former farmstead

Condition: Management: Management Category: Not evaluated Visited:

PRN 21282 Taf Fechan compartment 1119 Quarry Quarry Post medieval

Former quarry c 30m across adjacent to FE road

Condition: Now a deep water-filled pit with deciduous trees around Management: Maintain in present condition. Management Category: D Visited: 29/05/96

PRN 21284 Taf Fechan compartment 1119 Boundary stone Boundary stone Post medieval

Possible boundary stone c1.5m high re-used as gatepost. On boundary of FE land.

Condition: Standing just outside present fence, Upright Management: Avoid damage from machinery Management Category: D Visited: 29/05/96

Taf Fechan

Compartment: 411/1/1119 NGR SO0520613105

Compartment: 411/1/1119 NGR SO0518113349

Compartment: 411/1/1119 NGR SO0531512949

Compartment: 411/1/1119 NGR SO0541312496

Compartment: 411/1/1119 NGR SO0539112476

Forest Enterprise Archaeological Survey 1996 Clwyd-Powys Archaeological Trust	Taf Fechan
PRN 21291 Taf Fechan compartment 1120 Compartment Multiperiod	Compartment: 411/1/1120 NGR SO0645113110
Former fields and enclosure associated with unnamed farmstead. Smaller fields tow	vards lower valley side.
Condition: Management: Management Category: Visited:	
PRN 3326 Bryn Shac Enclosure Enclosure ? Unknown	Compartment: 411/1/1120 NGR SO0619013190
Circular enclosure (OS, 1964) no further details No such feature visible (CPAT site v	<i>r</i> isit, 1981).
Condition: Management: Management Category: E Visited:	
PRN 21274 Taf Fechan compartment 1120 farmstead Farmstead Post medieval	Compartment: 411/1/1120 NGR SO0623813072
Former farmstead and small enclosures. Not named on OS 1905.	
Condition: Management: Management Category: Not evaluated Visited:	
PRN 21292 Taf Fechan compartment 1120 quarry Quarry Post medieval	Compartment: 411/1/1120 NGR SO0633012949
Former quarry	
Condition: Management: Management Category: D Visited:	
PRN 21293 Taf Fechan compartment 1120 building/structure? I Building? Unknown	Compartment: 411/1/1120 NGR SO0628812918
Possible building located on OS 1905	
Condition: Management: Management Category: Not evaluated	

Visited:

Clwyd-Powys Archaeological Trust					
PRN 21294 Taf Fechan compartment 1120 building/structure? II Building Unknown	Compartment: 411/1/1120 NGR SO0621812941				
Probable building shown on OS 1905					
Condition: Management: Management Category: Not evaluated Visited:					
PRN 21296 Taf Fechan compartment 1121 Compartment Multiperiod	Compartment: 411/1/1121 NGR SN9485023388				
Former field boundaries. Mainly rectangular fields except to east of old settlement (earthworks). Former woodland in north of block. Former plantation in south of block.					
Condition: Field boundaries mainly hedges. Survive in part. Management: Hedgerows could form small riperian zones. Management Category: Visited:					
PRN 21289 Blaen Brynich settlement Settlement Medieval?	Compartment: 411/1/1121 NGR SN9452923497				
Earthworks of former settlement/farmstead consisting of a number of platforms and trackways. Bounded by stream which forms the parish boundary.					
Condition: Part of the earthworks lie outside FE boundary. Part lie within mature forest. Management: Clear trees from site when felling. Do not restock. Avoid use of heavy machinery or damage to ground. Management Category: C Visited: 30/05/96					

PRN	21782	Blaen	Brynich	pond
Pond				Modern

Forest Enterprise Archaeological Survey 1996

Small artificial pond. Probably made before area forested for watering stock. Inlet on SE side. No outlet. Not shown on maps

Condition: Intact Management: Management Category: D Visited: 29/05/96

PRN 21298 Taf Fechan compartment 1122 Compartment Multiperiod Compartment: 411/1/1122 NGR SN9811024337

Compartment: 411/1/1121

NGR SN9483722993

Taf Fechan

Landscape partially rough and improved pasture enclosed in small and irregular fields associated with farms. Partially deciduous and mixed woodland in blocks intersected by old rides. Large area of underwood on the western side.

Condition: Unknown Management: Management Category: Visited:

29/07/96 - Report 191, CPAT Sites and Monuments Record 7a Church Street, Welshpool, Powys, SY21 7DL Tel: 01938 553670 Fax 01938 552179

Taf Fechan

PRN 21299 Taf Fechan compartment 1123 Multiperiod Compartment

Compartment: 411/1/1123 NGR SN9732923579

Landscape of former small and irregular fields of rough pasture. Conifer plantation which was probably replanted deciduous woodland called Coed Ty-mawr towards the north. Part of the western FE legal boundary follows the line of the former boundary between enclosed and common land.

Condition: Unknown Management: Management Category: Visited:

PRN 21850 Yr Allt Quarry Post medieval Quarry

411/1/1124 Compartment: NGR SN9149729358

Compartment: NGR SN9135729482

Compartment:

NGR SO0675114798

411/1/1124

Multiple

Small guarry not shown on OS 1905 map. Approached from the south by a trackway. Location of site not definite.

Condition: Survives in good condition Management: Management Category: D Visited: 11/04/96

PRN 21295 Taf Fechan compartment 1124 Compartment

Multiperiod

Former woodland divided into three main areas. Old plantations shown on OS 1905.

Condition: Management: Management Category: Visited:

PRN 21849 Blaen Callan Field Systems Landscape Multiperiod

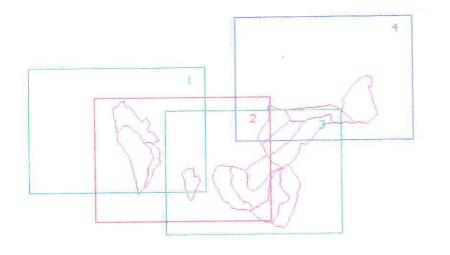
Small irregular fields bisected by lanes. One of the lanes os marked as a Roman Road on the 1905 OS map. The origin of the field systems is unknown, but their pattern suggest they are at least medieval. By 1905 there had been a little woodland regeneration.

Condition:

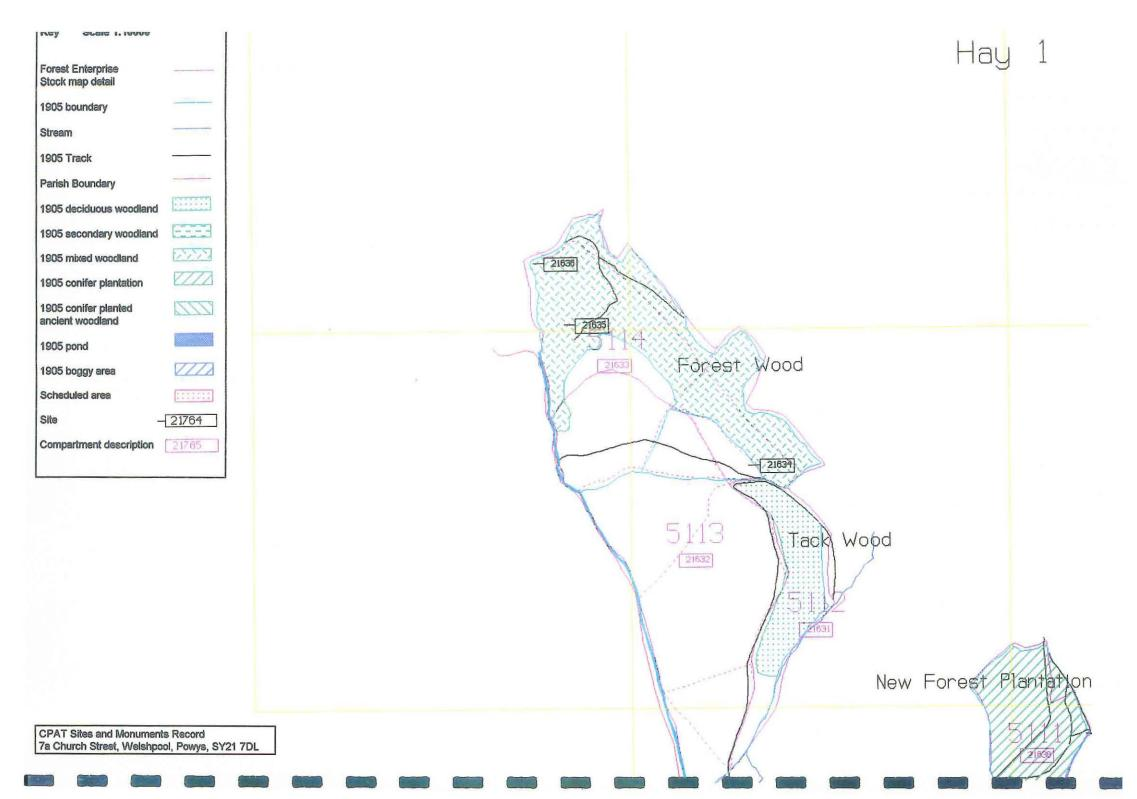
Many of the fields held by FE are unplanted. The boundaries survive in good condition even where planted over. Management:

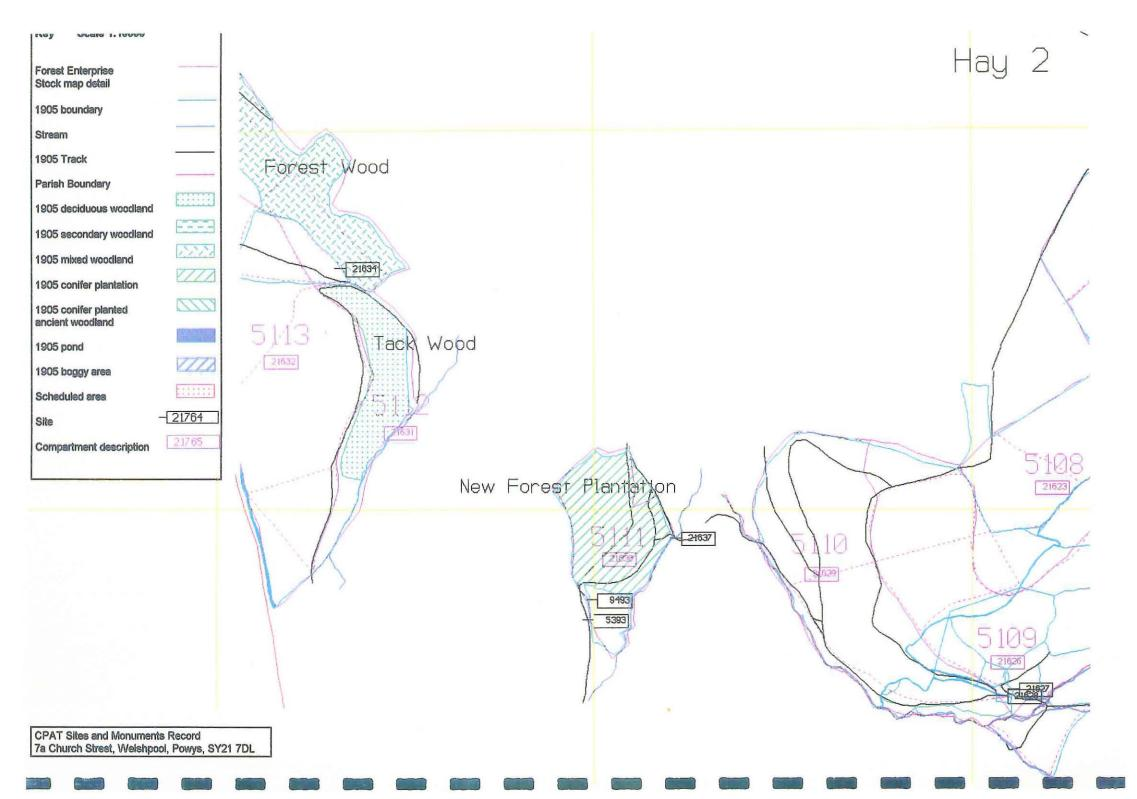
Landscape requires field evaluation. Management Category: A Visited:

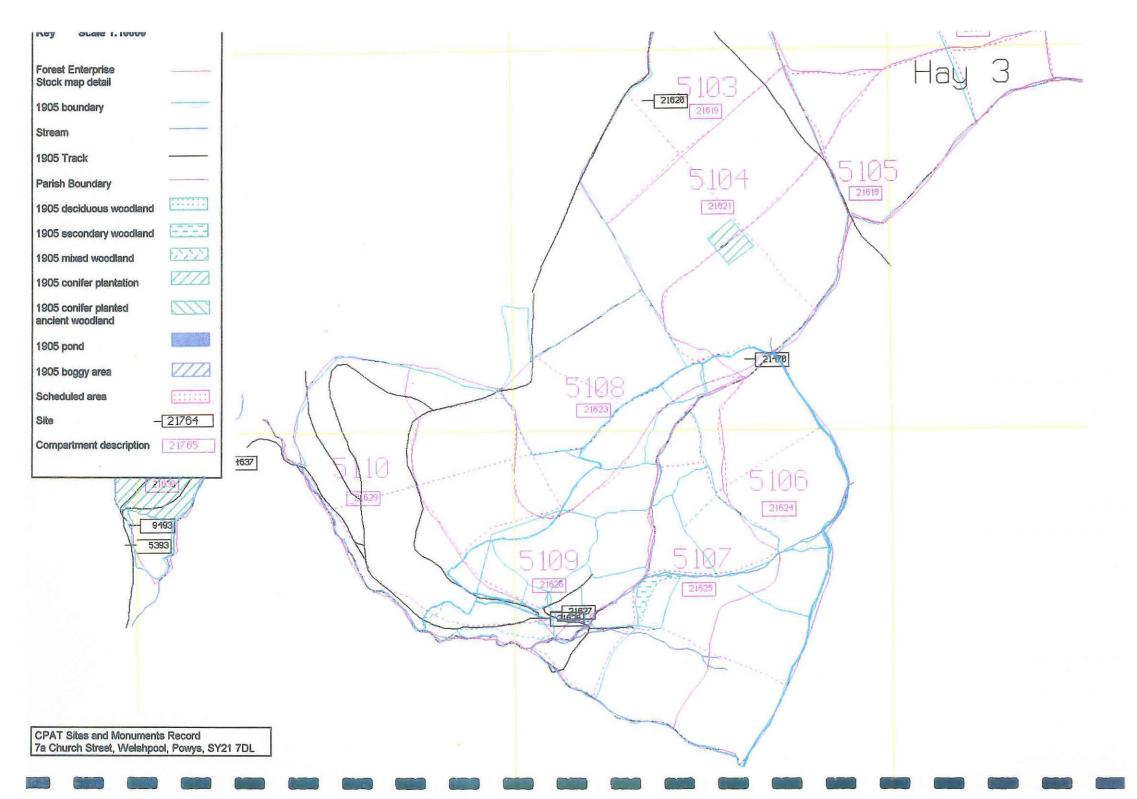
Hay

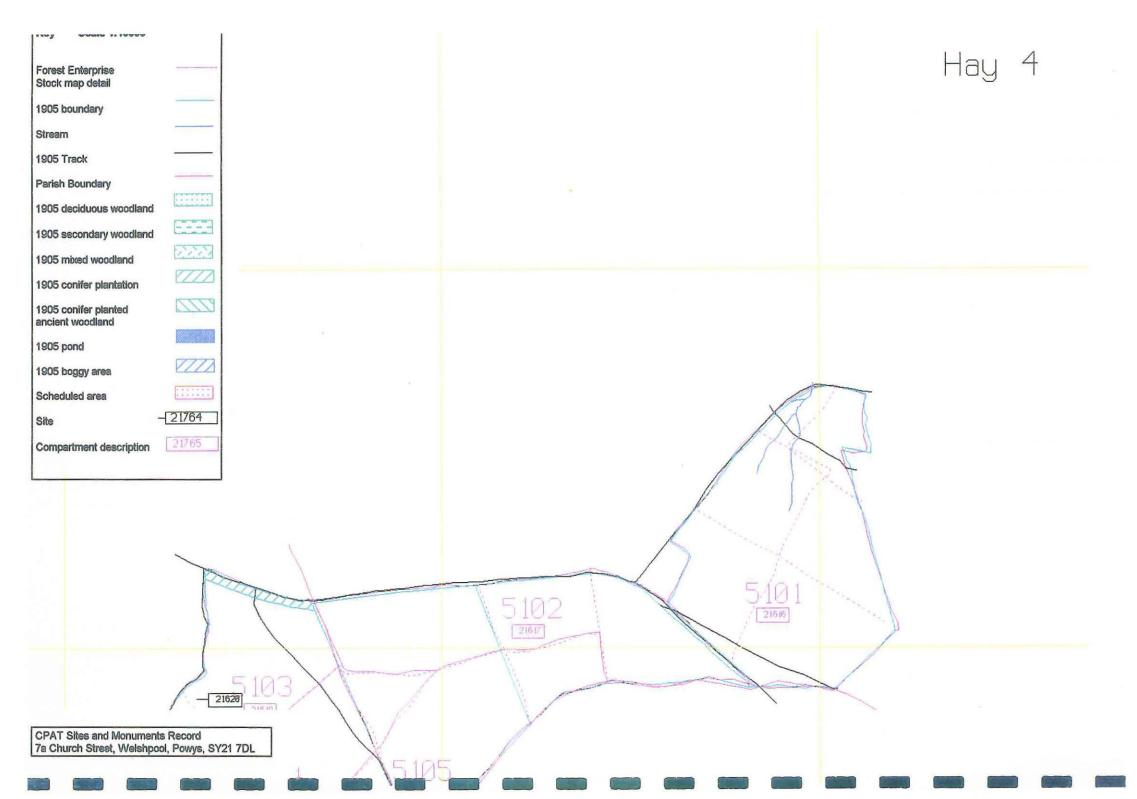


30/07/96 - Report 191, CPAT Sites and Monuments Record 7a Church Street, Welshpool, Powys, SY21 7DL Tel: 01938 553670 Fax: 01938 552179









PRN 21616 Hay compartment 5101 Compartment Multiperiod

Rough pasture and furze enclosed in large regular fields.

Condition: Unknown Management: Management Category: Visited:

PRN 21617 Hay compartment 5102 Compartment Multiperiod

Rough pasture and furze enclosed in large and regular fields. The FE legal boundary follows the parish boundary.

Condition: Unknown Management: Management Category: Visited:

PRN 21619 Hay compartment 5103 Compartment Multiperiod

Rough pasture and furze enclosed in large and regular fields. Conifer shelter belt on the northern edge.

Condition: Unknown Management: Management Category: Visited:

PRN 21620 Hay building 5103 Building Post medieval

Small rectangular building marked as roofed on the 1905 map. Possibly associated with quarries located to the north, outside FE boundary.

Condition: Unknown Management: Management Category: C Visited:

PRN 21621 Hay compartment 5104 Compartment Multiperiod Compartment: 411/1/5104 NGR SO2657539666

Rough pasture and furze enclosed in large fields. A single conifer stand on the southern boundary, bisected by FE road and compartment boundary. A parish boundary crosses the compartment following a field boundary.

Condition: Unknown Management: Management Category: Visited: Compartment: 411/1/5101 NGR SO2789240241

Compartment: 411/1/5102 NGR SO2722440076

Compartment: 411/1/5103 NGR SO2649439905

Compartment: 411/1/5103 NGR SO2635239867

.....

.

PRN 21618 Hay compartment 5105

Multiperiod Compartment

Rough pasture and furze enclosed in large and regular fields. The FE legal boundary follows the parish boundary. Another parish boundary crosses the compartment following a field boundary. A small rectangular stand of conifers stood on the current boundary between 5105 and 5103. Small area of improved pasture in the south of compartment.

Condition: Unknown Management: Management Category: Visited:

PRN 21470 Maerdy Dingle structure Structure Post medieval

Small rectangular structure shown on OS 1905 map. Unlikely to be a house, more likely to be stock pen or trough.

Condition: Unknown Management: Management Category: D Visited:

PRN 21624 Hay compartment 5106 Compartment C Multiperiod

Former rough pasture with deciduous woodland. Some irregular boundaries forming large fields. FE legal boundary lies on former boundary between enclosed and common land.

Condition: Unknown Management: Management Category: Visited:

PRN 21625 Hay compartment 5107 Compartment Multiperiod

Rough grazing with deciduous woodland to the east. Improved pasture enclosed in small and irregular fields to the east.

Condition: Unknown Management: Management Category: Visited:

PRN 21623 Hay compartment 5108 Compartment Multiperiod

Rough pasture and furze to the northwest enclosed in large and regular fields. To the southeast improved pasture enclosed in small irregular fields.

Condition: Unknown Management: Management Category: Visited:

29/07/96 - Report 191, CPAT Sites and Monuments Record 7a Church Street, Welshpool, Powys, SY21 7DL Tel: 01938 553670 Fax 01938 552179

Compartment: 411/1/5107 NGR SO2648338673

411/1/5105 Compartment: NGR SO2661439190

NGR SO2683139621

Compartment:

Compartment:

NGR SO2677038640

Compartment: 411/1/5108 NGR SO2624939085

411/1/5105

411/1/5106

PRN 21626 Hay compartment 5109 Compartment

Multiperiod

Compartment: 411/1/5109 NGR SO2610738680

Rough pasture and furze with isolated trees enclosed in large and regular fields to the northwest. Improved and rough pasture enclosed in small irregular fields to the east.

Condition: Unknown Management: Management Category: Visited:

PRN 21627 Maerdy Farmstead

Post medieval

Compartment: 411/1/5109 NGR SO2609438525

Compartment:

NGR SO2569938736

411/1/5110

411/1/5110

Farmstead marked on OS 1905 map. Survives in ruins. Site consists of former house to the northeast with farmbuildings to the southwest (PRN 21628). Site is bisected by FE road. Includes a mature yew tree. Associated stock pens lie to the west.

Condition:

Structures still visible. Walls survive up to 1m in height. Management: Avoid use of heavy machinery. Remove any trees which threaten stability of site. Do not restock. Management Category: C Visited: 08/04/96

PRN 21629 Hay compartment 5110 Compartment Multiperiod

Small irregular field of improved pasture to the east. The rest of the compartment is rough pasture with deciduous woodland on side of stream, crossed by a number of trackways.

Condition: Unknown Management: Management Category: Visited:

PRN 21628 Maerdy Farm buildings Post medieval Agricultural building

Compartment: NGR SO2606438507

Farm buildings associated with Maerdy Farm (PRN 21627). They lie in elbow of FE road.

Condition: Site visible as low walls Management: Avoid use of heavy machinery. Remove any trees which threaten stability of site. Do not restock. Management Category: C Visited: 08/04/96

PRN 21630 Hay compartment 5111 Compartment Multiperiod

Compartment: 411/1/5111 NGR SO2506438899

Conifer plantation called New Forest plantation to the north. Small area of improved pasture to the south in small irregular field.

Condition: Unknown Management: Management Category: Visited:

PRN 5393 Wern Ddu Stone Standing stone ? Bronze Age ?

Compartment: 411/1/5111 NGR SO2497038710

Trapezoidal stone slab 1.6m long 0.05m thick 1.2m widest end and 0.6m at thinnest. Recumbant. Possiby once erect.

Condition:

Management: Avoid use of heavy machinery. Maintain buffer zone around site. Do not restock. Management Category: B Visited:

PRN 9493 Esgyrn Brook House Site I House Post medieval

Compartment: 411/1/5111 NGR SO2498038763

Derelict house site. Walls and chimney still standing. Now on edge of forestry plantation. Old track runs along Esgryn brook CPAT visit 1980. Small building shown as roofed on 1905 6" series map

Condition:

Management:

Maintain site in safe condition. Prevent regeneration. Avoid use of heavy machinery in vicinity. Management Category: C Visited: 18/09/80

PRN	21637	New Forest plantation limekiln	Compartment: 411/1/5111
Limekiln		Post medieval	NGR SO2520138925

Large single limekiln.

Condition:

Survives intact, but overgrown

Management:

Avoid use of heavy machinery. Remove any trees which threaten stability of site. Do not restock. Management Category: C Visited: 10/04/96

PRN 21631 Hay compartment 5112 Multiperiod Compartment

Former deciduous woodland known as Tack Wood.

Condition: Unknown Management: Management Category: Visited:

NGR SO2445139308

Compartment:

411/1/5112

Hay

PRN 21632 Hay compartment 5113 Compartment

Multiperiod

Compartment: 411/1/5113 NGR SO2414739396

Former rough pasture with isolated trees. The western FE legal boundary lies on the parish boundary, which is marked by a substantial bank.

Condition: Unknown Management: Management Category: Visited:

PRN 21633 Hay compartment 5114 Compartment Multiperiod

Compartment: 411/1/5114 NGR SO2407439966

Formed part of former deciduous woodland called Forest Wood, except in the south which was partly rough pasture.

Condition: Unknown Management: Management Category: Visited:

PRN 21634 Forest Wood quarry I Post medieval Quarry

Former quarry marked on OS 1905 map

Condition: Unknown Management: Management Category: Not evaluated Visited:

PRN 21635 Forest Wood Quarry II Quarry Post medieval

Quarry marked on OS 1905 map

Condition: Unknown Management: Management Category: Not evaluated Visited:

PRN 21636 Forest Wood quarry III Quarry Post medieval

Quarry shown on 1905 OS map.

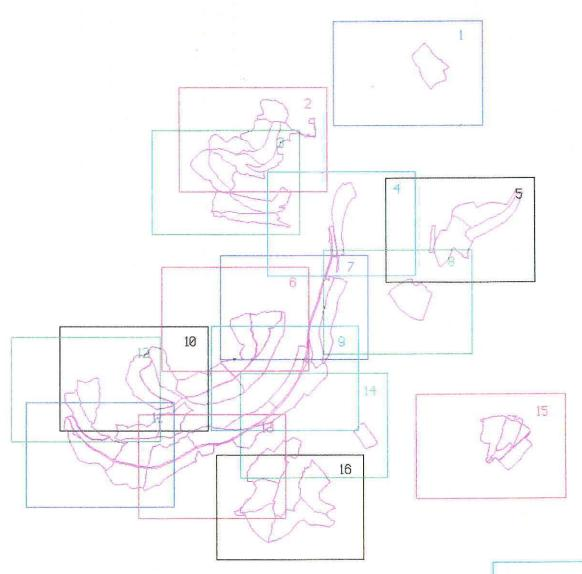
Condition: Unknown Management: Management Category: Not evaluated Visited:

Compartment: 411/1/5114 NGR SO2431339639

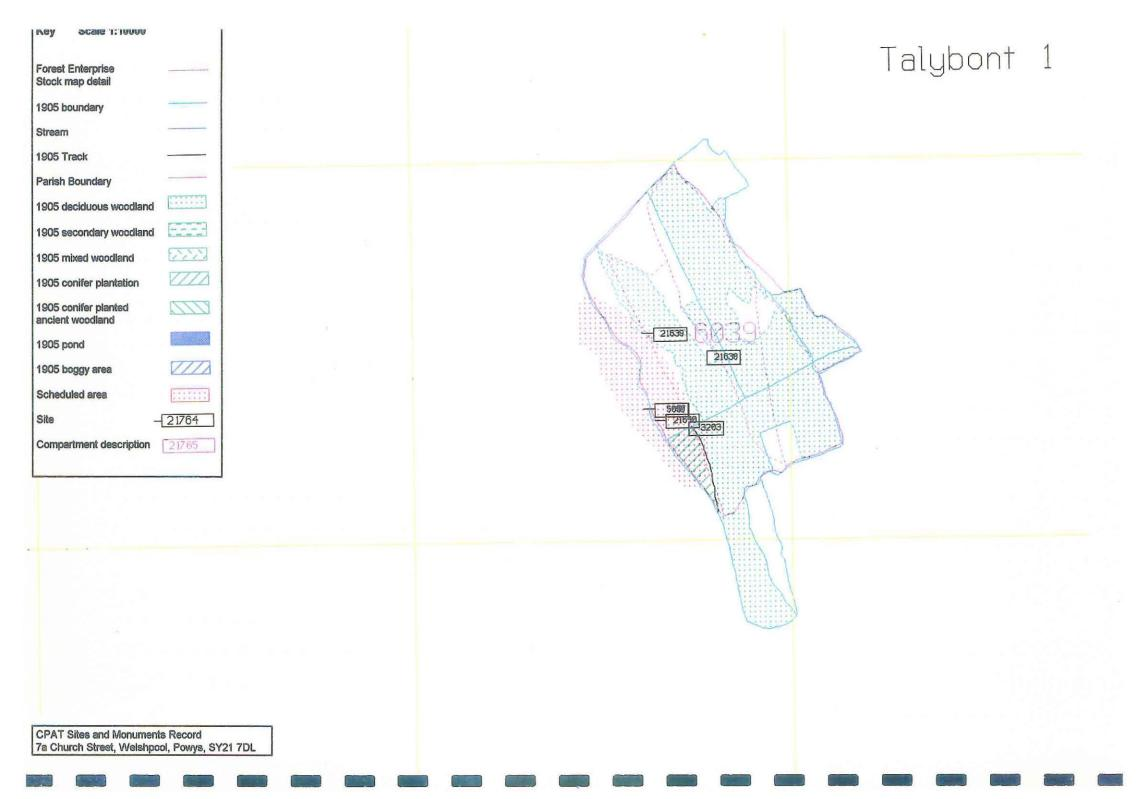
Compartment: 411/1/5114 NGR SO2382740014

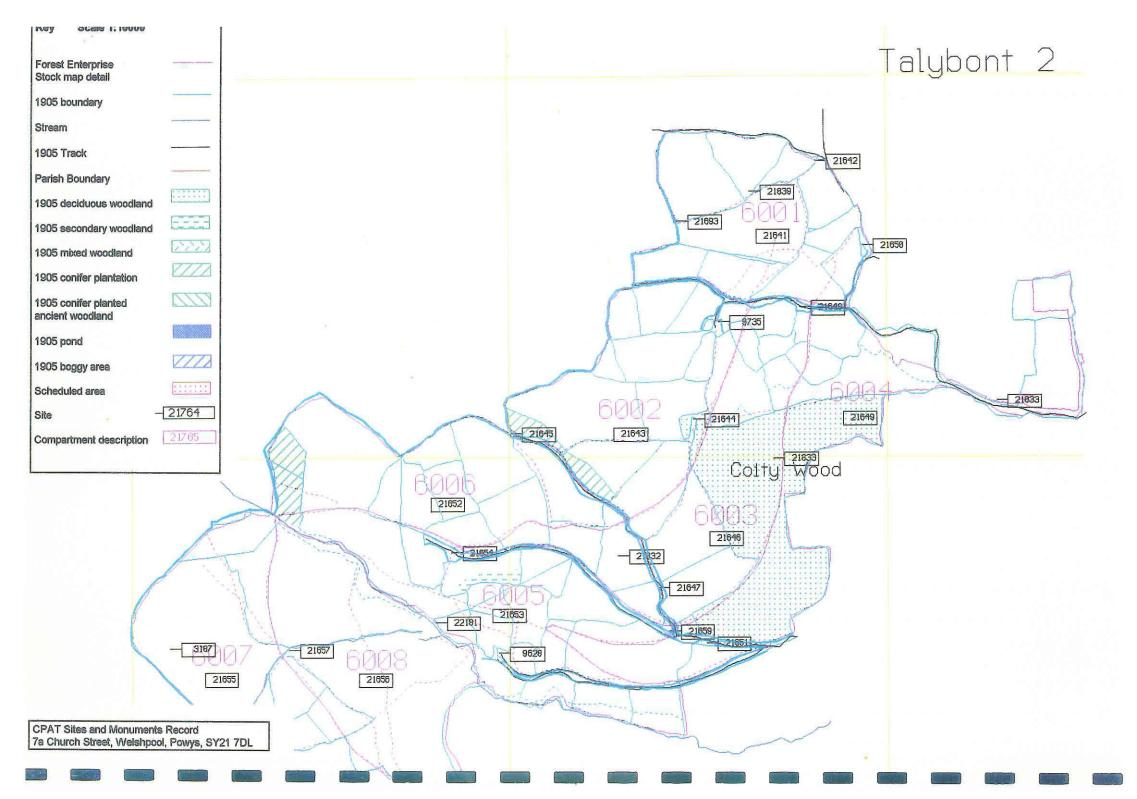
Compartment: 411/1/5114 NGR SO2374640176

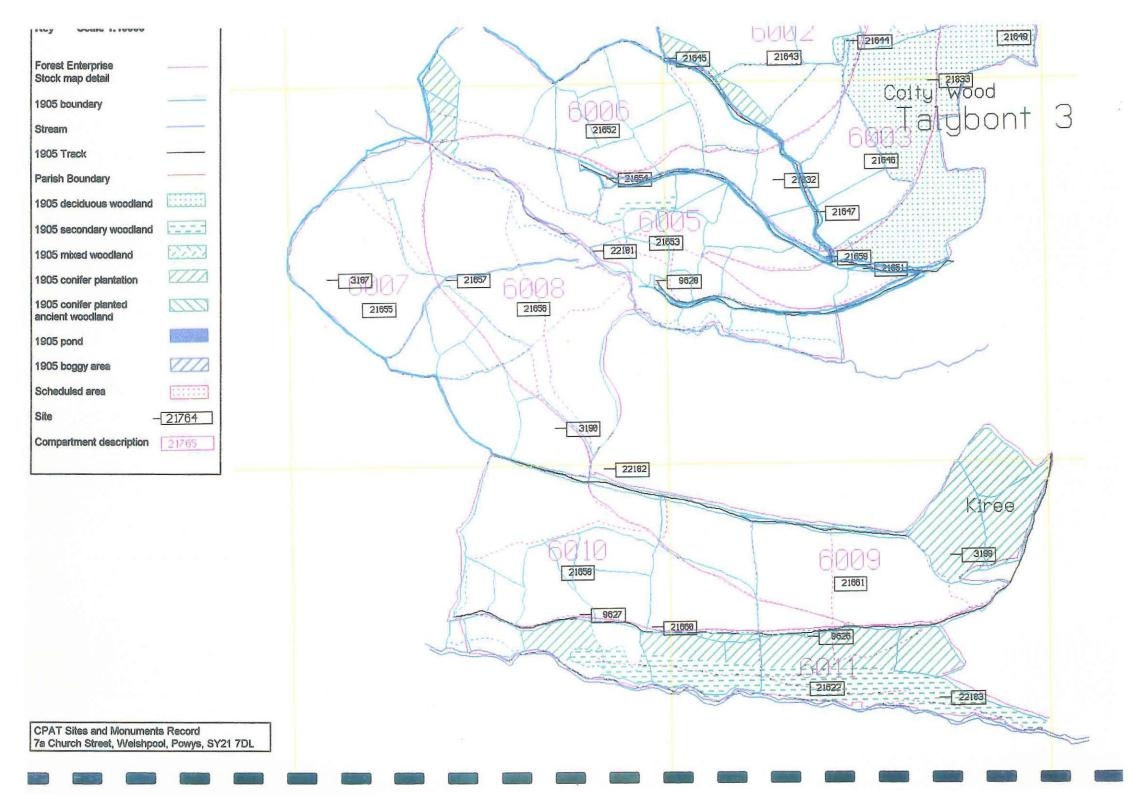
Talybont

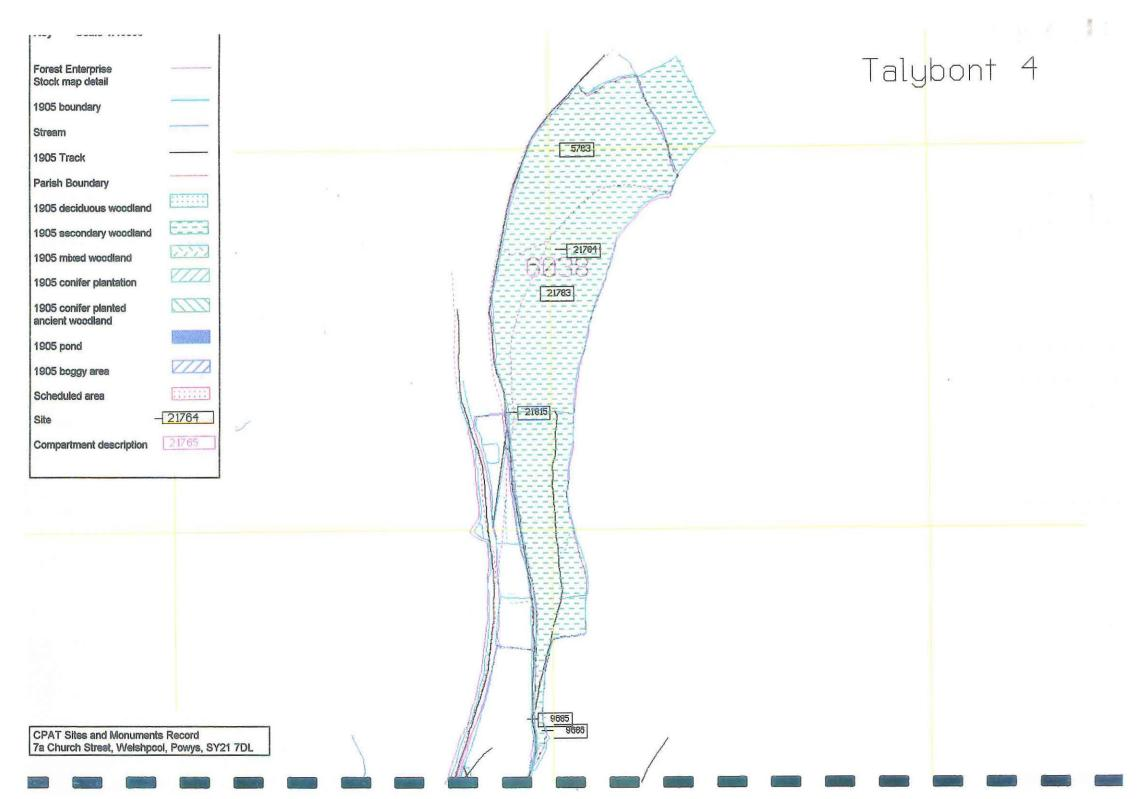


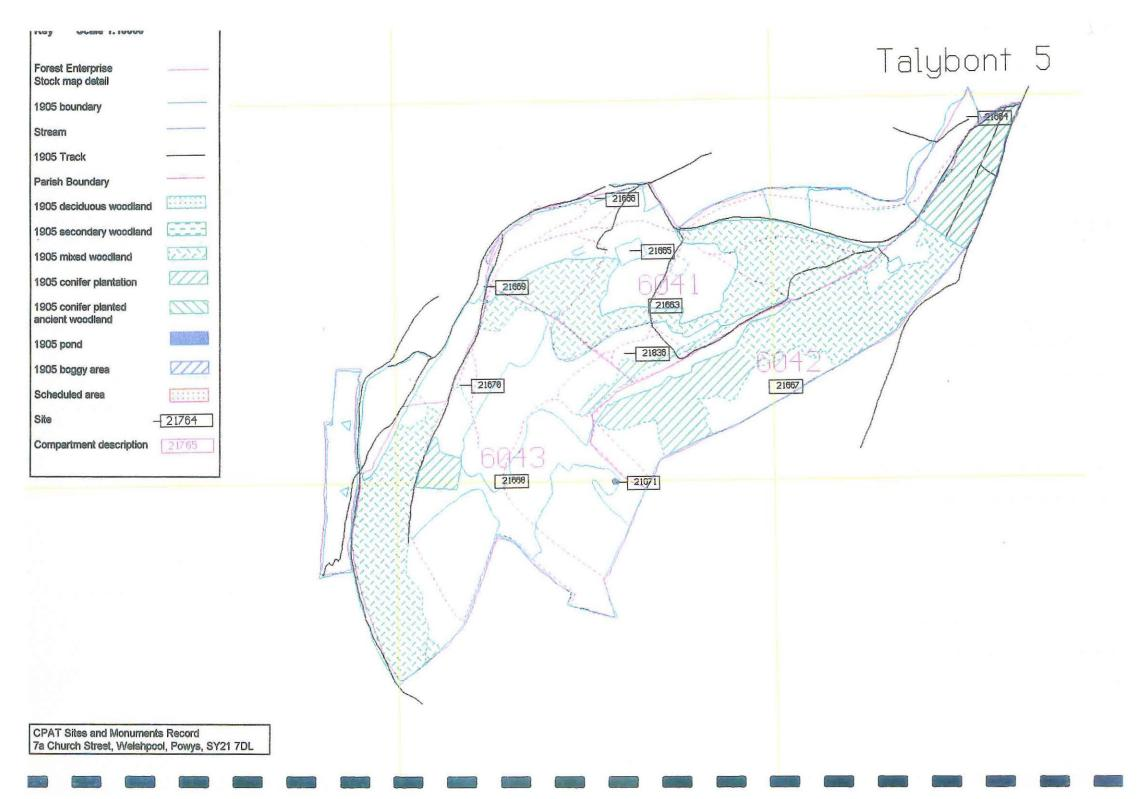
30/07/96 - Report 191, CPAT Sites and Monuments Record 7a Church Street, Welshpool, Powys, SY21 7DL Tel: 01938 553670 Fax: 01938 552179

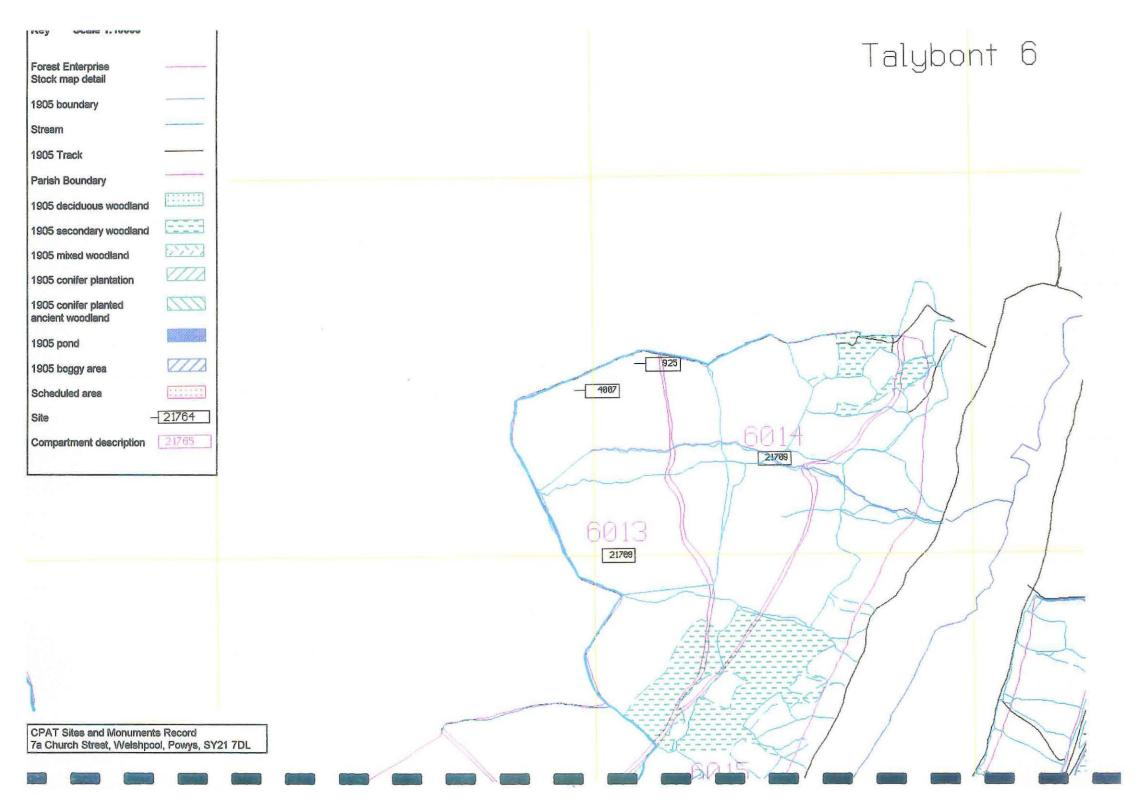


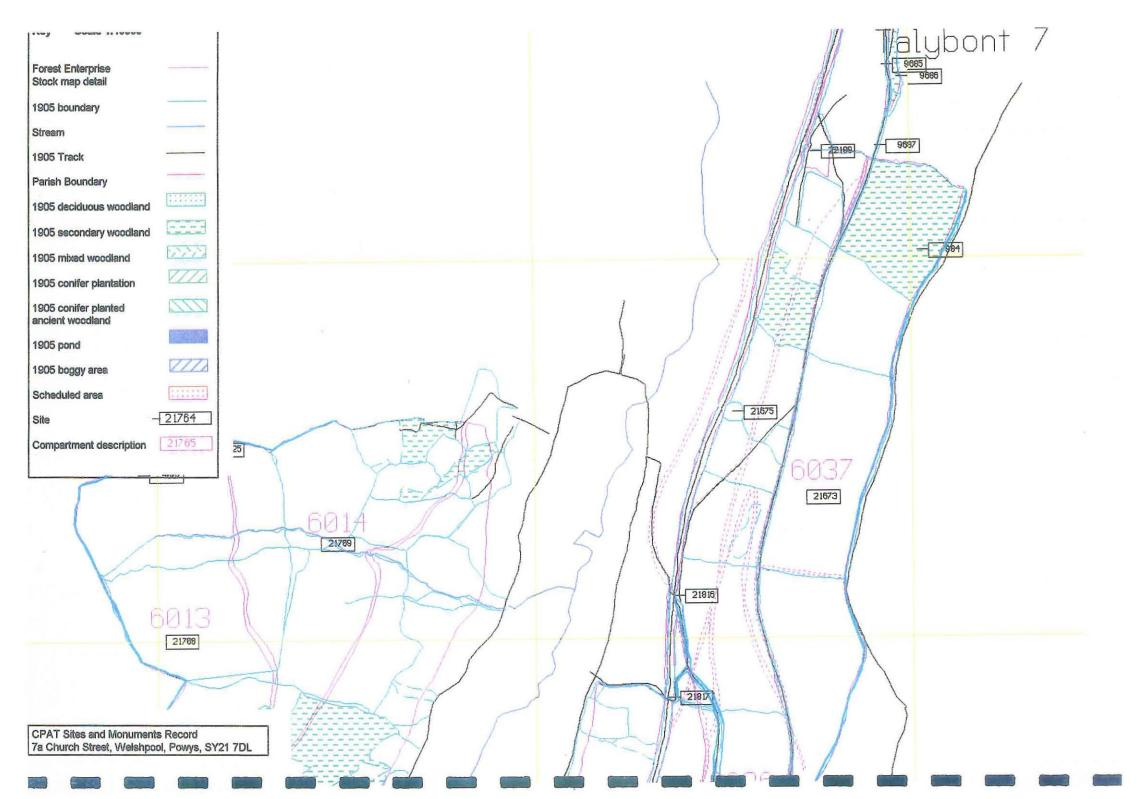


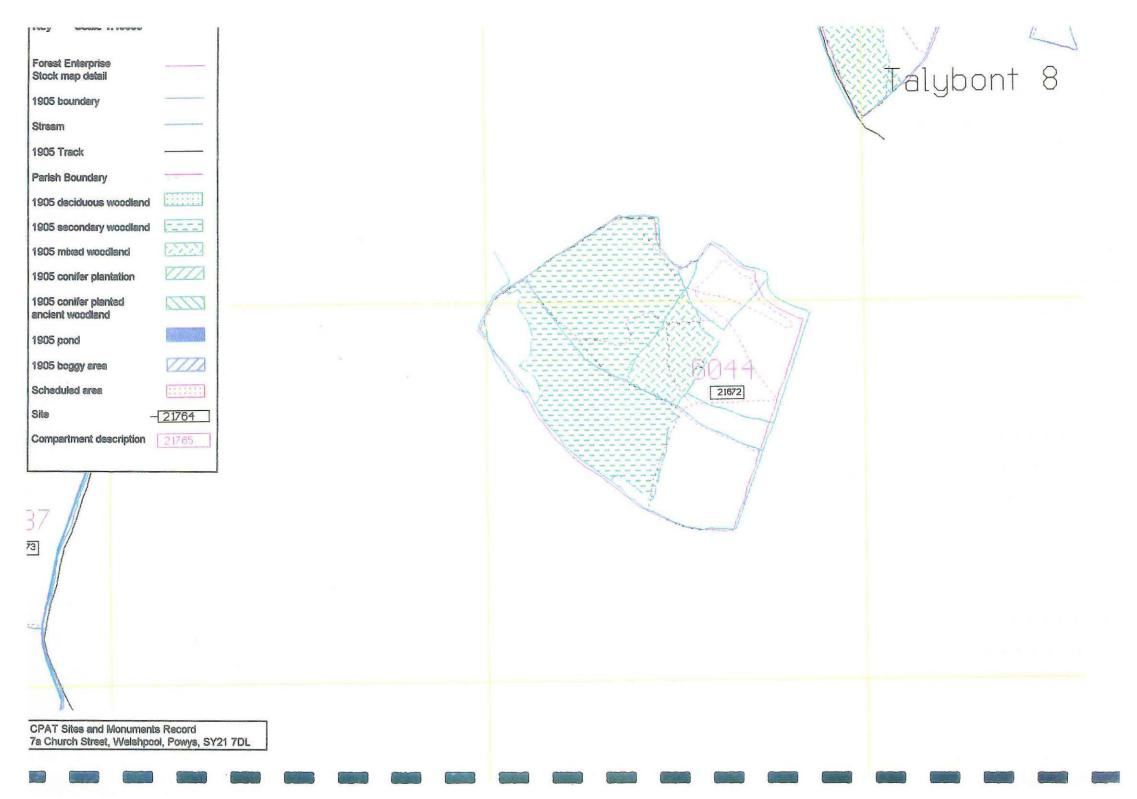


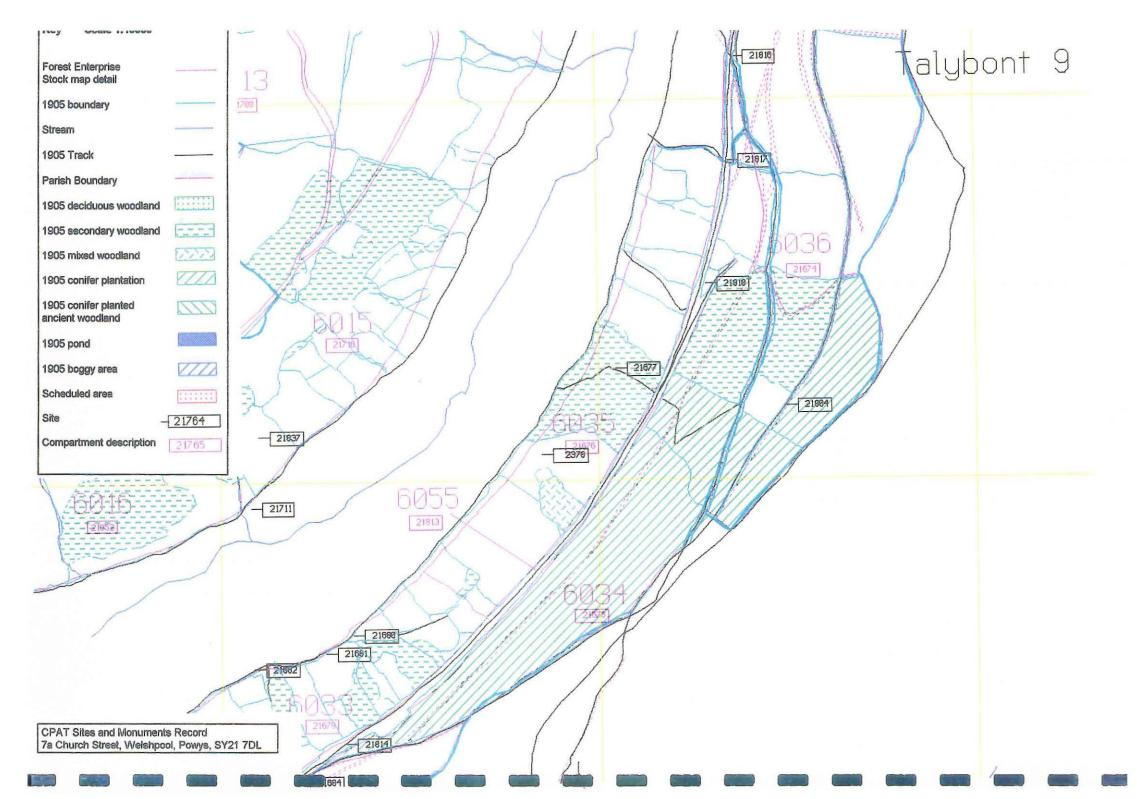


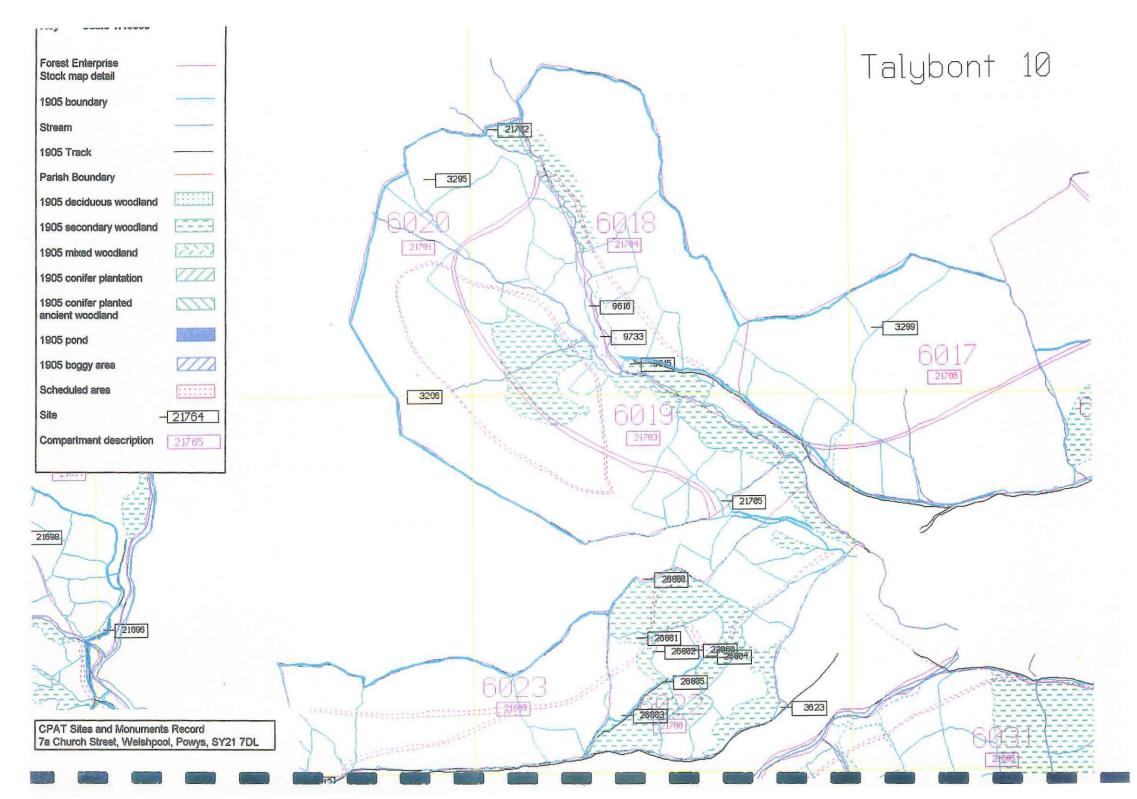


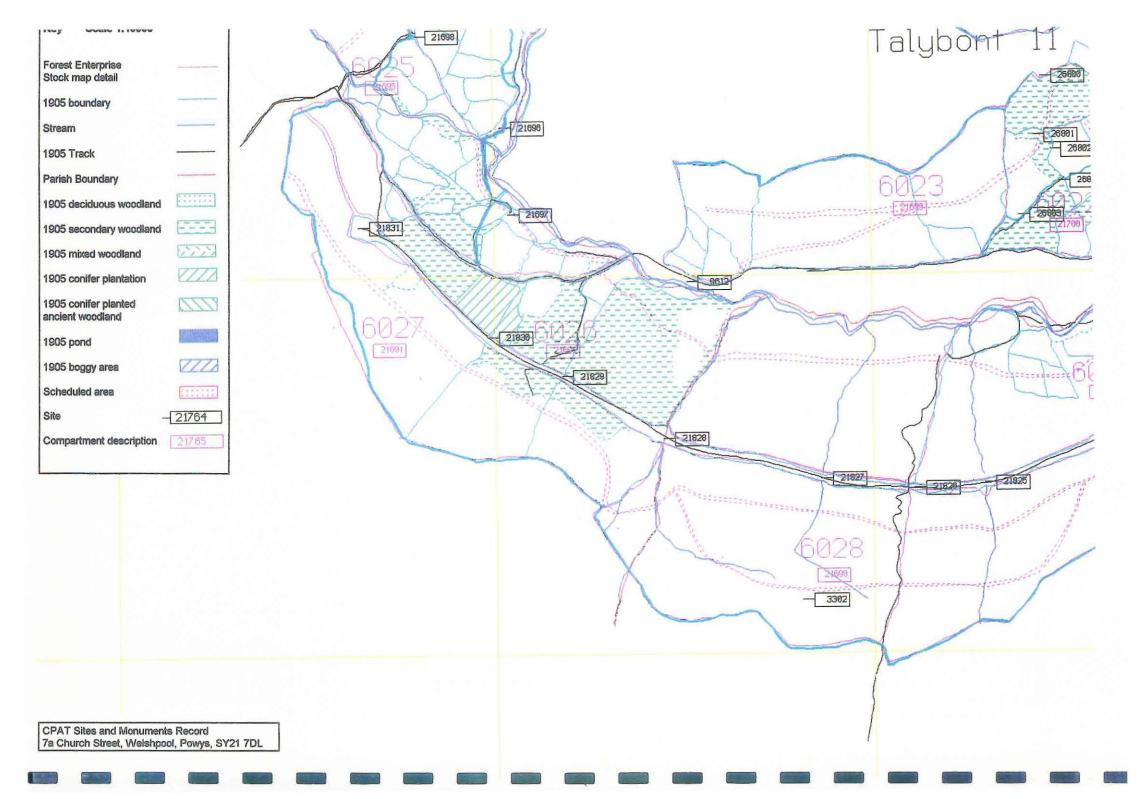


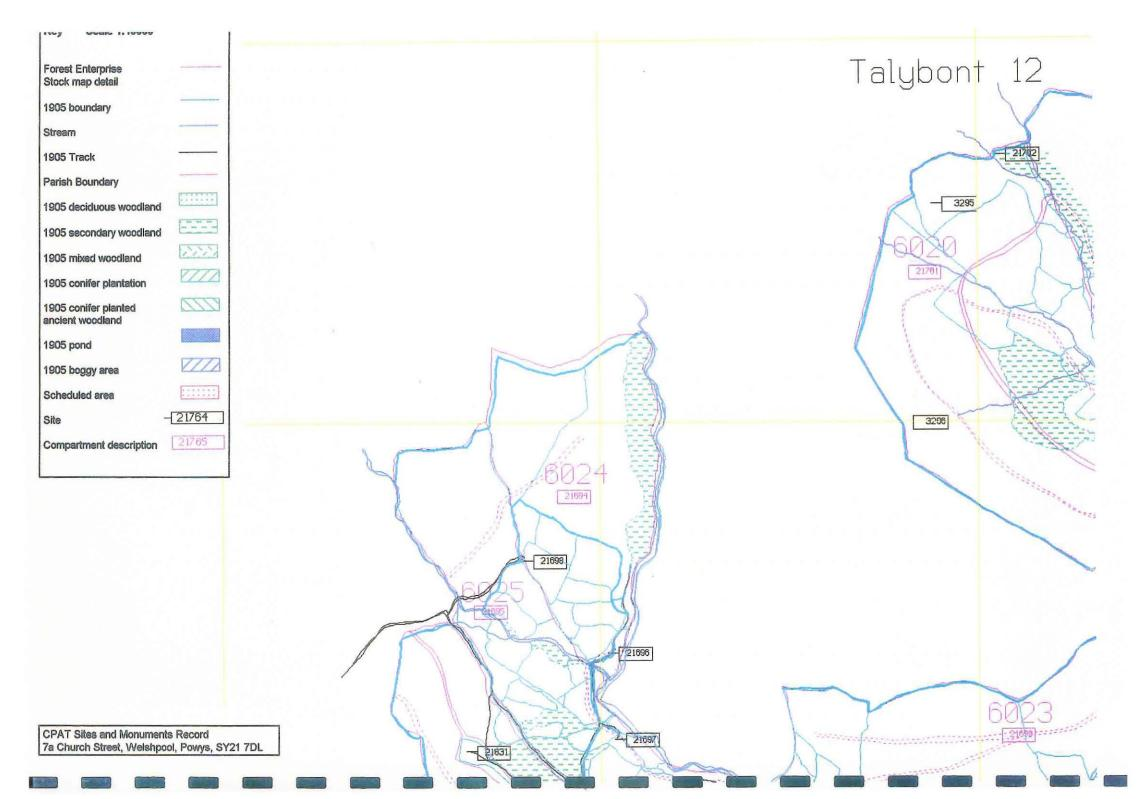


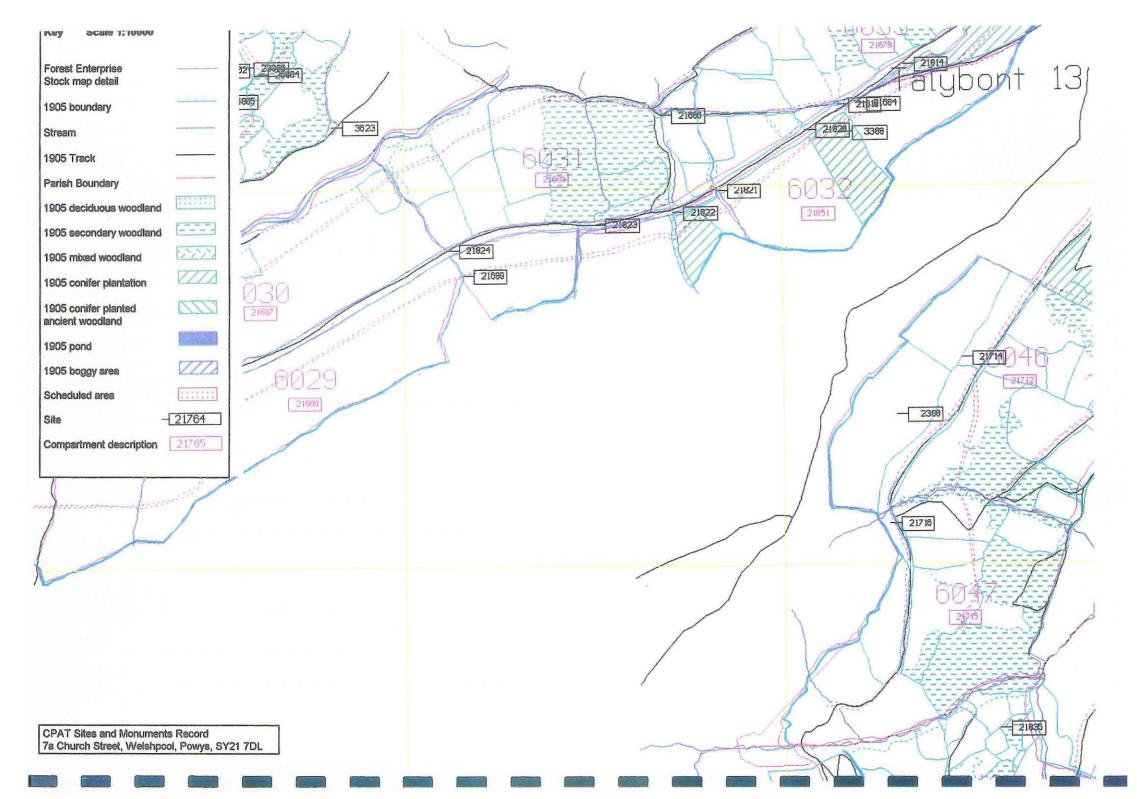


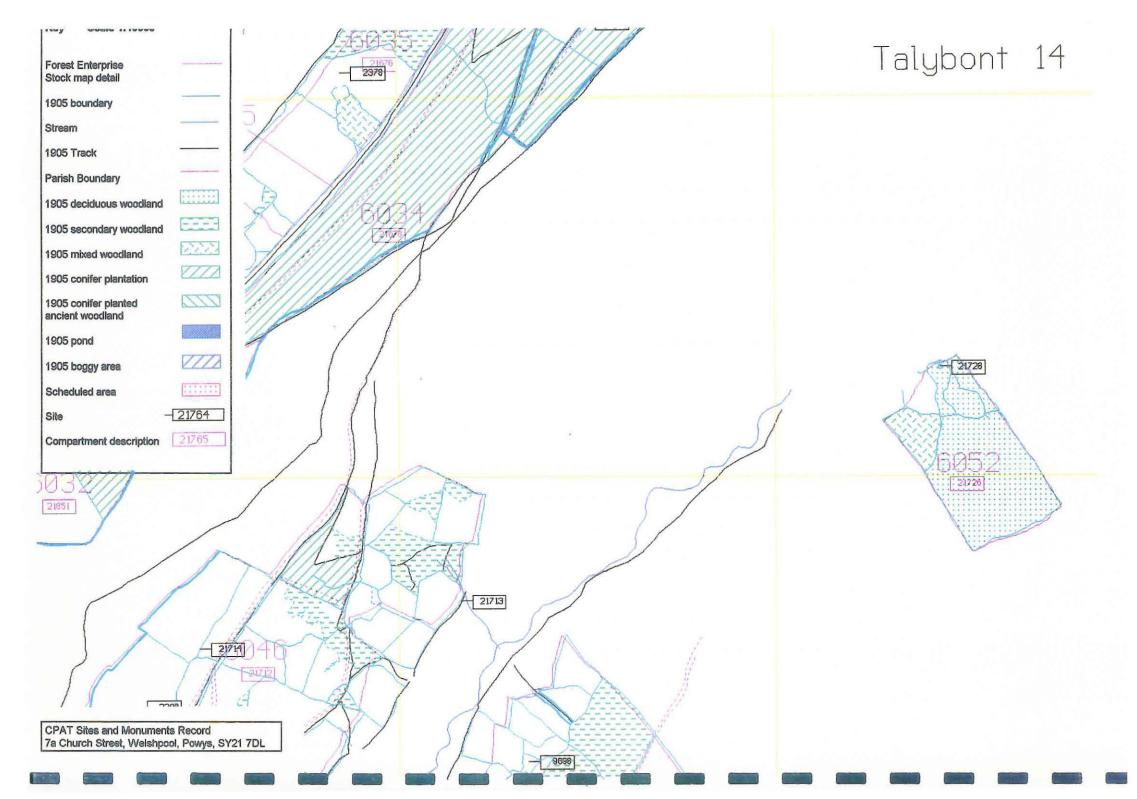


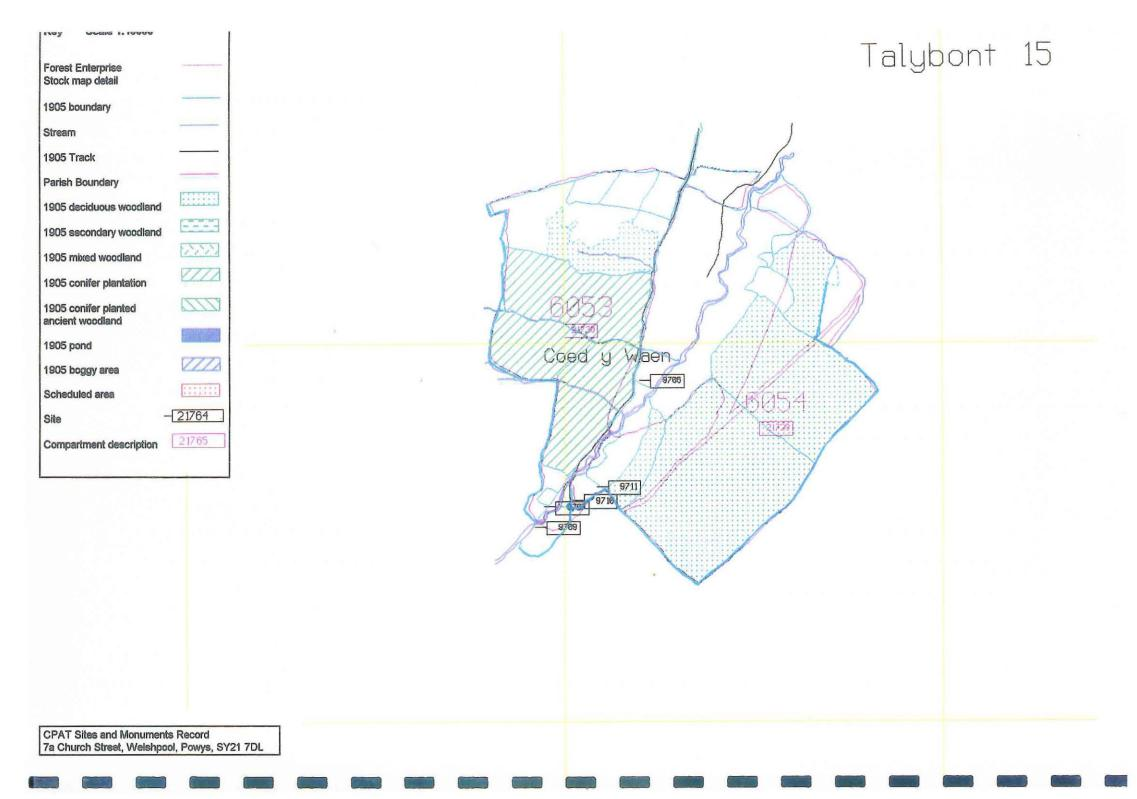


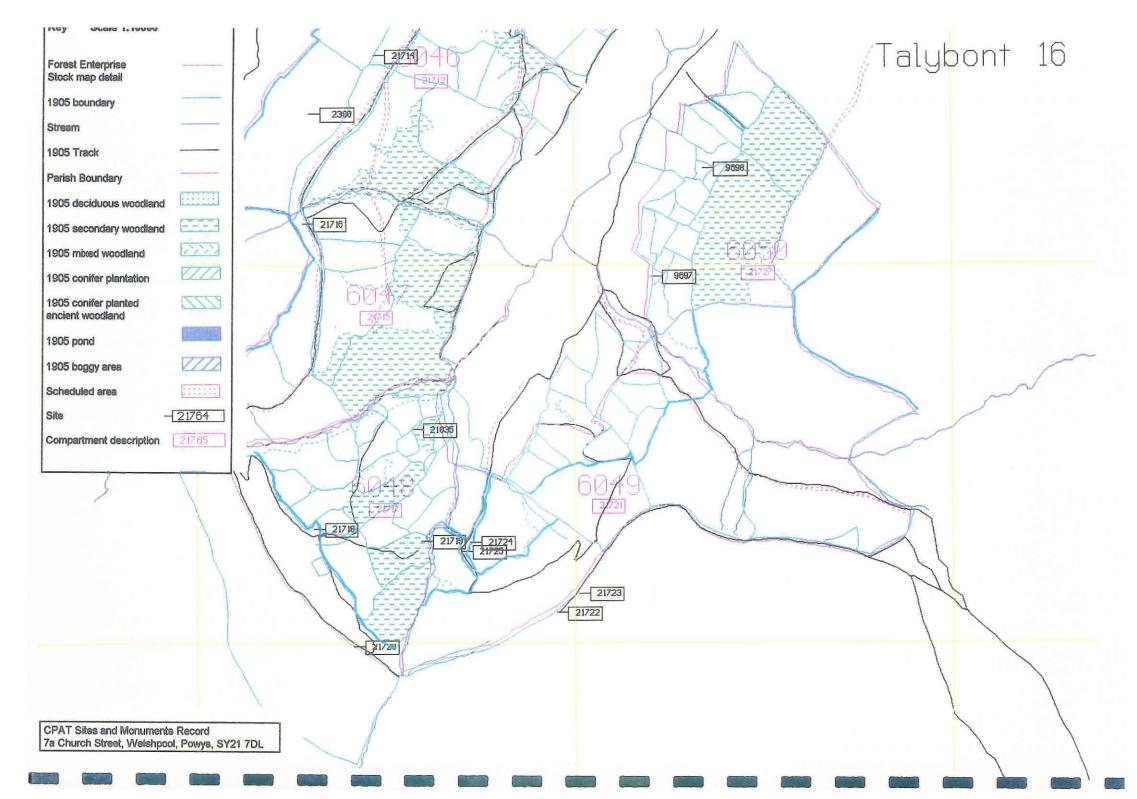


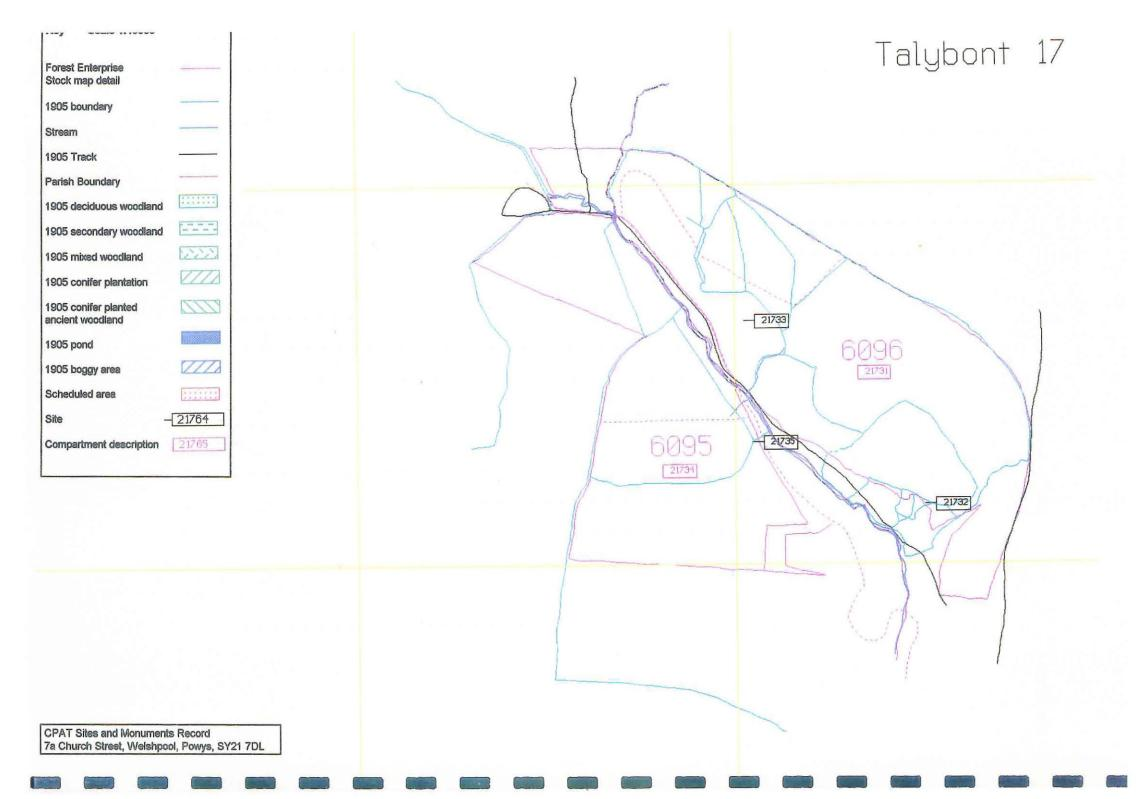












Forest Enterprise Archaeological Survey 1996 Clwyd-Powys Archaeological Trust

PRN 21839 Coity pits Quarry

Series of pits of unknown use, but presumably quarries.

Condition: Survive intact in clear fell area. Management: Management Category: D Visited: 11/04/96

21641 Talybont compartment 6001 PRN Compartment Multiperiod

Rough pasture with isolated trees in small and irregular fields, part of PRN 21832. Improved pasture in the southest associated with Rhiw Farm, which lies just outside FE legal boundary. The western legal boundary lies on the former boundary between enclosed and common land.

Condition: Unknown Management: Management Category: Visited:

PRN 21642 Gethinog Wood building House Post medieval

Small building shown as roofed on 1905 OS map on the southwestern edge of wood, and on the FE legal boundary.

Condition: Unknown Management: Management Category: Not evaluated Visited:

PRN 21650 Rhiw Structure Structure Post medieval

Structure marked on 1841 Tithe map, but not on 1905 OS map. Lies close to Rhiw Farm, and may be an outbuilding.

Condition: Unknown Management: Management Category: Not evaluated Visited:

PRN 21693 Cefn-coity structure Structure Post medieval

Small structure marked on 1905 OS map. Unlikely to be a house, probably a sheepfold or trough.

Condition: Unknown Management: Management Category: Not evaluated Visited:

Compartment: 411/1/6001 NGR SO0963923701

Compartment: 411/1/6001 NGR SO0966823614

Compartment: 411/1/6001 NGR SO0981423779

Compartment: 411/1/6001 NGR SO0944723623

Compartment:

NGR SO0993623557

411/1/6001

Post-medieval

Talybont

PRN 21643 Talybont compartment 6002 Compartment Multiperiod

Compartment: 411/1/6002 NGR SO0937423127

Improved and rough pasture with furze enclosed in small and irregular fields, part of PRN 21832. Small conifer plantations lay on the southwestern edge. The northwestern FE legal boundary lies on the former boundary between rough and common ground. The southwest and the northern compartment boundaries follow the line of double embanked pathways.

Condition: Unknown Management: Management Category; Visited:

PRN 9735 Cefn Coity Farmstead Post r

Post medieval

Compartment: 411/1/6002 NGR SO0955623359

Former site of Cefn-coity farmstead. Two buildings are marked on map, which survives as ruins. Broadleaved trees also mark the site.

Rubble remains of farmhouse and barn. The walls stand up to 1m high and are overgrown by trees and grass. Abandoned c.1940 (CPAT visit 1980)

Condition:

Structure survives as ruins. Walls up to 2m high.

Management:

Remove coniferous trees from site during harvesting and do not restock. Avoid use of heavy machinery. Prevent regeneration.

Management Category: C Visited: 29/05/96

PRN 21644 Coity Wood building I House Post medieval

Compartment: 411/1/6002 NGR SO0948823101

Building shown on 1905 OS map. Just visible in undergrowth as a low ruin.

Condition:

Site of building recognisable. Walls barely visible in undergrowth. They survive to c 0.5m high. Management:

Avoid use of heavy machinery. Remove any trees which threaten stability of site. Do not restock. Management Category: C Visited: 29/05/96

VI3160. 20100/00

PRN 21645 Pen-twyn sheepfold Sheepfold Post medieval

Compartment: 411/1/6002 NGR SO0900623064

Sheepfold at head of walled trackway where it emerges onto common land. The common land boundary forms a funnel at this point to accomodate the fold.

Condition:

Walls survive intact up to c.1m, though it has been superceded by a fenced and corrugated fold. *Management:* Avoid use of heavy machinery. *Management Category:* C *Visited:* 29/05/95

PRN 21646 Talybont compartment 6003 Compartment Multiperiod

Compartment: 411/1/6003 NGR SO0953722798

Former rough and improved pasture enclosed in small and irregular fields, with walled trackways (PRN 21832). Coity wood (PRN 21833), a former deciduous woodland, lay partly in the central part of the compartment. The northern boundary lies a double walled boundary. The southwestern boundary also lies on a trackway, but this has been disturbed by FE road.

Condition: Unknown Management: Management Category: Visited:

PRN 21647 Pen-twyn House

Post medieval

Compartment: 411/1/6003 NGR SO0939422657

House shown on OS 1905 map at the side of a double walled trackway. The walls are constructed of well laid small angular stones.

Condition:

Walls survive to c. 2m high. Small broadleaves are growing in the walls, and are disturbing the stones in places. Management:

Avoid use of heavy machinery. Remove any trees which threaten stability of site. Do not restock. Management Category: C Visited: 29/05/96

PRN 21648 Cefn-coity building

House

Post medieval

Compartment: 411/1/6003 NGR SO0977123396

House marked on 1841 Tithe map, but not on 1905 OS map.

Condition: Unknown Management: Management Category: Not evaluated Visited:

PRN 21649 Talybont compartment 6004 Compartment Multiperiod

Compartment: 411/1/6004 NGR SO0975322934

Largely former deciduous woodland, part of Coity Wood (PRN 21833). The northern part was a mixture of improved and rough pasture enclosed in small irregular boundaries as was the southern, part of PRN 21832. The northern and southern boundaries lie on double walled trackways.

Condition: Unknown Management: Management Category: Visited: PRN 21033 Coity Bach house House Post medieval

A false longhouse of late 17th century date. The partitions to the inner rooms and hall have gone and there is a fireplace stair. The adjoining barn has no access to the house. The present house stands to the north of the old house and is of two storeys with attic and is of late 18th century date.

Condition:

Management: Establish present condition and location. Management Category: C Visited:

PRN 21651 Pen-twyn structure I Structure Post medieval

Structure shown on 1841 tithe map, but not on OS 1905 map.

Condition: Unknown Management: Management Category: Not evaluated Visited:

PRN 21653 Talybont compartment 6005 Compartment Multiperiod

Area of rough pasture and furze enclosed in small and irregular fields, with isolated trees, part of PRN 21832. The northeastern compartment boundary lies on a recent FE road which follows the line of a double walled trackway. A possible leat crosses the fields from SW-NE between Blaen-Cui and Ty'n-y-cwm.

Condition: Unknown Management: Management Category: Visited:

PRN 9628 Ty'n y Cwm House Post medieval

House shown on 1905 6"series. A farmstead with house and associated outbuildings.

Deserted cottage with walls and roof still standing. Used as fence post store (CPAT 1981)

Condition: Survives as a substantial ruin, with walls surviving to roof level. Management: Do not use as store. Maintain in stable condition. Management Category: C Visited: 29/05/96 Compartment: 411/1/6004 NGR SO0952122511

Compartment: 411/1/6005

Compartment: 411/1/6005

NGR SO0894322637

NGR SO0897222486

Compartment: 411/1/6004

NGR SO1029023150

Forest Enterprise Archaeological Survey 1996 Talybont Clwyd-Powys Archaeological Trust						
PRN 21654 Blaen Cui Farmstead Post medieval NGF	Compartment: 411/1/6005 SO0884722752					
Farmstead shown on 1905 OS map. Lies below recent FE road on a level piece of ground. walled trackway from the east.	Approached by a double					
Condition: Site recognisable, but walls only just visible beneath undergrowth. Management: Avoid use of heavy machinery. Remove any trees which threaten stability of site. Do not Management Category: C Visited: 29/05/96	restock.					
PRN 21659 Pen-twyn structure II Building Post medieval NGF	Compartment: 411/1/6005 SO0942422542					
Building shown on 1841 Tithe map, but not on OS 1905 map.						
Condition: Unknown Management: Management Category: Not evaluated Visited:						
PRN22181 Talybont Forest Quarry (dis)QuarryPost medieval ?NGF	Compartment: 411/1/6005 R SO0880522567					
Quarry marked on OS 1994 map						
Condition: Management: Management Category: Not evaluated Visited:						
PRN 21652 Talybont compartment 6006 Compartment Multiperiod NGF	<i>Compartment:</i> 411/1/6006 R SO0881122927					
Former rough pasture and furze with isolated trees in small and irregular fields, part of PR plantations close to the western boundary. Northern and western FE legal boundary lies or between common and enclosed land.	N 21832. Two small conifer n the former boundary					
Condition: Unknown Management: Management Category: Visited:						
PRN21655Talybont compartment 6007CompartmentMultiperiodNGF	Compartment: 411/1/6007 R SO0841222321					

Former rough pasture with isolated trees enclosed in small and irregular fields, part of PRN 21832. The western FE legal boundary lies on the former boundary between common and enclosed land.

Condition: Unknown Management: Management Category: Visited:

30/07/96 - Report 191, CPAT Sites and Monuments Record	

7a Church Street, Welshpool, Powys, SY21 7DL Tel: 01938 553670 Fax 01938 552179

PRN 3187 Bryn Cropmarks Cropmark Unknown

Unclassified cropmarks (OS, 1964). No further detail. Deleted by OS 26/6/80 (CPAT Archive 1980)

Condition: Management: Management Category: E Visited:

PRN 3190 Cwm Cui Circle Enclosure ? Unknown

Unclassified circle (OS, 1964). No further detail. Deleted by OS 26\6\80 (CPAT archive, 1980).

Condition: Management: Management Category: E Visited:

PRN 21656 Talybont compartment 6008 Multiperiod Compartment

Area of rough pasture with occasional trees with no boundaries although it lies within the boundary of enclosed land.

Condition: Unknown Management: Management Category: Visited:

PRN 21657 Cwm Cui Structure Structure Unknown

Small structure marked on OS 1905 map. Sited on a platform close to stream

Condition: Location of site is visible, but no obvious remains above the undergrowth. Management: Management Category: D Visited: 29/05/96

PRN 21661 Talybont compartment 6009 Multiperiod Compartment

Compartment: 411/1/6009 NGR SO0966321692

Area of rough pasture and furze with occasional trees to the west enclosed in small irregular fields. Conifer plantation called Kiree to the east.

Condition: Unknown Management: Management Category: Visited:

411/1/6007 Compartment:

NGR SO0810022500

Compartment:

Compartment: 411/1/6008

Compartment: 411/1/6008

NGR S00870022100

NGR SO0866722468

NGR SO0841522495

Talybont

411/1/6007

PRN 3199 Tyle Clydach Hillfort Hillfort Iron Age

Compartment: 411/1/6009 NGR SO0974021750

Univallate enclosure defined by crescentic bank and ditch on W but with no rampart on E. Towards NE rampart 1.7m high externally and 1.1m internally with outer ditch 1.4m deep. Flat area at S end of interior. Enclosure measures c260m x 180m.

Condition: Unknown Management: Management Category: B Visited: 11/03/81

PRN 22182 Cwm Cwy Quarry (dis) Quarry Post medieval ?

Former quarry.

Condition: Management: Management Category: Not evaluated Visited:

PRN 21658 Talybont compartment 6010 Compartment Multiperiod

Compartment: 411/1/6010 NGR SO0878421723

Compartment: 411/1/6009

NGR SO0882821990

Former area of rough grazing and furze enclosed in small and irregular fields. The northwestern part of the FE legal boundary lies on the former boundary between common and enclosed ground.

Condition: Unknown Management: Management Category: Visited:

PRN 9627 Tarren Tormwnt House Post medieval

Rubble remains of base of wall only (CPAT visit 1981)

Condition: Management: Establish present condition. Management Category: C Visited: 11/03/96

PRN 21660 Tarren Tormwnt structure Structure Post medieval

Structure shown on 1841 Tithe map, but not on OS 1905 map

Condition: Unknown Management: Management Category: Not evaluated Visited: Compartment: 411/1/6010 NGR SO0875921607

Compartment: 411/1/6010 NGR SO0895021571

Forest Enterprise Archaeological Survey 1996 Clwyd-Powys Archaeological Trust	Talybont
PRN21622Talybont compartment 6011CompartmentCompartmentMultiperiodNGRSO09161	
Largely an area of deciduous woodland and underwood on side of stream, with conifer plantations to the irregular field boundaries cross the compartment.	he north. Some
Condition: Unknown Management: Management Category: Visited:	
PRN 9626 Kiree House Site Compartment House Post medieval NGR SO09361	
Partial remains of walls up to 2.5m high (CPAT 1981)	
Condition: Management: Avoid use of machinery across platform. Clear as necessary during harvesting and do not restock. Management Category: C Visited: 11/03/96	
PRN22183Clydach Quarry (dis)CompartmentQuarryPost medieval ?NGRSO09708	
Former quarry.	
Condition: Management: Management Category: Not evaluated Visited:	o.
PRN21708Talybont compartment 6013CompartmentCompartmentMultiperiodNGRSO09134	
Area of enclosed rough pasture with isolated trees. Few field boundaries. The FE legal boundary follow former boundary between enclosed and common land. The southern part contains part of a deciduous Coed Pwll-Ifor.	
Condition: Unknown Management: Management Category: Visited:	
PRN 925 Nant Tarthwyni Hillfort II Compartm Hillfort Iron Age NGR SO09110	<i>ent:</i> 411/1/6013 019510
Univallate hillfort enclosure with sub-circular inner enclosure some 75m diam with bank reduced to so Further outer ditch around uphill side. Entrance in E side. Outer bank to S some 1.5m high with assoc on E facing slope. Second smaller hillfort some 60m to E (PRN 4007)	
Condition: Partially restocked. Management: See detailed recommendations in report 1996. Management Category: B Visited: 18/05/95	

30/07/96 - Report 191, CPAT Sites and Monuments Record 7a Church Street, Welshpool, Powys, SY21 7DL Tel: 01938 553670 Fax 01938 552179

PRN 4007 Nant Tarthwyni Hillfort I Hillfort Iron Age

Compartment: 411/1/6013 NGR SO0895019440

Univallate sub-rectangular hillfort some 63m E-W by 55m N-S. Ramparts much reduced on all sides except on W (slight bank and ditch)and on E (slight ditch). Sited on E facing slope. Second larger hillfort (PRN 925) some 60m to E.

Condition: Partially restocked. Management: See detailed recommendations in report 1996. Management Category: B Visited: 18/05/95

PRN 21709 Talybont compartment 6014 Compartment Multiperiod

Area of enclosed rough pasture with isolated trees and few boundaries towards the west. Improved pasture with deciduous woodland enclosed in small irregular fields towards the east (Part of PRN 21837). The southern part lies partly within the former Coed Pwll-Ifor.

Condition: Unknown Management: Management Category: Visited:

PRN 21710 Talybont compartment 6015 Compartment Multiperiod

Largely an area of improved and rough pasture enclosed in small and irregular fields (Part of PRN 21838). The improved pasture is generally lower down the slope. Part of the former deciduous woodland called Coed Pwll-Ifor lies on the western side near the middle of the compartment.

Condition: Unknown Management: Management Category: Visited:

PRN 21711 Ffynnon-wen Farmstead Post

Post medieval

Compartment: 411/1/6015 NGR SO0908017937

Site of farmstead marked on 1905 OS map. Lies outside FE legal boundary, but there may be associated features within

Condition: Unknown Management: Management Category: Not evaluated Visited: Compartment: 411/1/6014 NGR SO0945019238

Compartment: 411/1/6015 NGR SO0953618740

PRN 21852 Talybont Compartment 6016 Compartment Multiperiod

Area of rough and improved pasture enclosed in small and irregular fields with areas of regenerated woodland.

Condition:	
Unknown	
Management:	
Management	
Visited:	

PRN	21706	Talybont compartment 6017
Compar	tment	Multiperiod

Compartment: 411/1/6017 NGR SO0825218168

Compartment:

NGR SO08671791

Area of enclosed rough pasture. Smaller irregular fields to the west (Part of PRN 21838). The northern FE legal boundary lies on the former boundary between common and enclosed land.

Condition: Unknown Management: Management Category: Visited:

PRN 3299 Allt Lwyd Cropmark III Enclosure ? Unknown

Compartment: 411/1/6017 NGR SO0806018170

Enclosure some 12m square (RAF, AP, 1948). Site falls within area of dense afforestation and no trace could be found by OS 1976

Condition: Unknown Management: Management Category: E Visited:

PRN 21704 Talybont compartment 6018 Compartment Multiperiod

Compartment: 411/1/6018 NGR SO0747118331

Compartment: 411/1/6018

NGR SO0742018080

Area of enclosed rough pasture, with smaller irregular fields towards the west (Part of PRN 21838). The northern and western FE legal boundary follows the former boundary between common and enclosed ground.

Condition: Unknown Management: Management Category: Visited:

PRN 9615 Cwm-y-pentre House Post medieval

House shown on 1905 OS map

Condition:

Site recognisable as platform with low walls surviving beneath undergrowth. Management: Avoid use of machinery across platform. Clear as necessary during harvesting and do not restock. Management Category: C Visited: 11/04/96 411/1/6016

PRN 21703 Talybont compartment 6019 Compartment

Multiperiod

Compartment: 411/1/6019 NGR SO0728818059

An area of rough pasture and deciduous trees and underwood enclosed in small and irregular fields (part of PRN 21838). Some improved pasture close to Cwm-y-Gelenen farm.

Condition: Unknown Management: Management Category: Visited:

PRN	9616	Cwm y Gelenen House Site II	Co	ompartment:	411/1/6019
House		Post medieval	NGR S	50073131823	3

Structure shown on 1905 OS map. Probably an outbuilding associated with Cwm-y-gelenen. Rubble remains only (CPAT visit 1981)

Condition:

Building survives as ruins up to c 2m high. Management: Avoid use of machinery across platform. Clear as necessary during harvesting and do not restock. Management Category: C

Visited: 11/04/96

PRN 9733 Cwm Cefyenen Farmstead

Farmstead

Post medieval

Remains of farm building and house (CPAT visit 1980) Farmstead shown on 1905 OS map. Survives as ruin.

Condition:

Survives as ruin up to c 2m high Management:

Maintain in stable condition. Remove any trees on site during harvesting. Do not restock. Management Category: C Visited: 13/03/81

PRN 21705 Cwm-y-gelenen structure Structure

Post medieval

Compartment: 411/1/6019 NGR SO0765817713

Compartment: 411/1/6019

NGR SO0734218152

Possible site of house. The site is shown as a series of enclosures on the 1905 OS map but not as a house.

Condition: Walls are damaged but survive to c.1.5m Management: Avoid use of heavy machinery. Remove any trees which threaten stability of site. Do not restock. Management Category: C Visited: 14/05/96

PRN 21701 Talybont compartment 6020 Compartment

Multiperiod

Compartment: 411/1/6020 NGR SO0691418134

Area of rough pasture enclosed in large but irregular fields. Smaller irregular fields in the western part (Part of PRN 21838). The western FE legal boundary lies on the former boundary between common and enclosed ground.

Condition: Unknown Management: Management Category: Visited:

PRN 3295 Waen y Gorlan Cropmark I Cropmark Unknown

Compartment: 411/1/6020 NGR SO0688018570

Oval cropmark some 40m by 25m (RAF, AP, 1960). Site falls within area of afforestation and no trace of this feature found by OS, 1976.

Condition: Management: Management Category: E Visited:

PRN 3296 Waen y Gorlan Cropmarks II Bronze Age ? Round barrow ?

Compartment: 411/1/6020 NGR SO0680018000

Two vague circular cropmarks (RAF, AP, 1960). Sites fall within area of afforestation and no trace could be found by OS 1976.

Condition: Management: Management Category: E Visited:

PRN 21702 Cwm-y-gelenen sheepfold Sheepfold Post medieval

Compartment: 411/1/6020 NGR SO0704918700

Sheeplfold marked on 1905 OS map on the boundary between enclosed and common land. It lies on the FE legal boundary.

Condition: Unknown Management: Management Category: Not evaluated Visited:

PRN 21700 Talybont compartment 6022 Multiperiod Compartment

Formerly rough pasture enclosed in small and irregular fields with areas of deciduous woodland and underwood (Part of PRN 21838). The western part of the FE legal boundary lies on the former boundary between rough and enclosed pasture.

Condition: Unknown Management: Management Category: Visited:

411/1/6022 Compartment: NGR SO0764617377

PRN	3623	Capel Glyn	Collwn
Chapel			Medieval

Compartment: 411/1/6022 NGR SO0781017166

Early c 19th century chapel site. Apparently built on medieval foundations. Consolidated walls now stand 0.4m high. Demolished in 1973 (Plaque set into NE wall noted by OS, 1976). Lies just outside FE legal boundary.

Condition: Survives as low ruin Management: Outside FE boundary. Management Category: C Visited: 23/06/96

PRN	23060	0 Abercynafon Neolithic Waterlogged site	
Structure		Neolithic	NO

Compartment: 411/1/6022 NGR SO0757717323

Accidental find by Forest Enterprise in 1994 of worked wood and tree trunks. Dendro dating indicated a structure dated to around 2700BC. Excavation in 1995 revealed horizontally arranged split tree trunks pinned by upright stakes. The site includes a second peat deposit immediately to the north of the FE road.

Condition:

Partly damaged and partly excavated. The peat deposit to the north is undisturbed. Environmental boring shows it to be of similar depth and nature to the organic deposits destroyed by the wildlife pond.

Management:

Site now protected by geotextile and flooding of conservation pond. Regeneration of trees should be prevented for c4m around the edge of the pond. Maintain in stable condition. The northern peat deposit should not be drained or disturbed in any way. The trees on its surface should be removed but tree cover should be maintained on the surrounding ground.

Management Category: B Visited: 19/06/95

PRN 26800 Abercynafon sheepfold

Sheepfold

Post medieval

Compartment: 411/1/6022 NGR SO0745017510

Remains of sheepfold and part of wall now forming boundary between forestry lands and open moorland (CPAT 1995).

Condition: Management: Establish exact location in relation to FE boundary. Management Category: D Visited: 01/05/95

PRN 26801 Abercynafon pond/cistern Pond Post medieval

Compartment: 411/1/6022 NGR SO0743117356

Man-made pond part-way up hillside, probably associated with leats destroyed by forest planting. Now dry and damaged by trees (CPAT 1995).

Condition: Management: Area has been avoided during restocking. Prevent regeneration of trees. Management Category: D Visited: 01/05/95

Talybont

PRN 26802 Abercynafon field boundary Field boundary Medieval

Heap of stones (possible cairn?) now situated in forest area which was replanted in 1995 although area around stones left clear. It lies on former field boundary which has been disturbed by ploughing and later felling operations. The cairn is likely to be a remnant of this boundary.

Condition: Damaged. Management: Management Category: D Visited: 14/05/96

PRN 26803 Abercynafon structure House Post medieval

Stone building situated on steep slope just below spring. Where the spring emerges the bank has been revetted and channelled. The channel flows immediately adjacent to the rectangular building which is now ruinous. (CPAT 1995). Not shown on OS 1905 map, nor on tithe map

Condition: Survives as a substantial ruin. Management: Prevent regeneration on building and adjacent water channel. Do not restock. Management Category: C Visited: 07/10/95

PRN	26804	Abercynafon	boundary wall
Wall			Post medieval

Remains of wall, now ruinous, which runs down the steep hillside following the lower edge of a track which runs past PRN 26803 (possible ruined mill). Part of the wall may have been identified in the excavation of the site at Abercynafon (PRN 23060). (CPAT 1995).

Condition: Management: Management Category: D Visited: 14/05/96

(CPAT 1995).

PRN 26805 Abercynafon track Trackway Post medieval

Remains of track which runs from SO17631732 down the hillside, past PRN 26803 a ruined building, and is then lost in forest: it is shown continuing towards the road opposite the track to the former buildings at Ynys-poste on the tithe map

Condition: Partially damaged by building of conservation pond and, at lower level, by planting. Management: Maintain in present condition. Do not restock. Management Category: C Visited: 14/05/96

Compartment: 411/1/6022 NGR SO0747517319

Compartment: 411/1/6022 NGR SO0739017150

Compartment: 411/1/6022 NGR SO0761417305

411/1/6022

Compartment:

NGR SO0749817238

PRN 21699 Talybont compartment 6023 Compartment Multiperiod

Area of enclosed rough pasture with occasional trees. Smaller and irregular fields of improved pasture towards the southwest (Part of PRN 21838). The northern FE legal boundary follows the former boundary between enclosed and common land.

Condition: Unknown Management: Visited:

PRN 21694 Talybont compartment 6024 Multiperiod Compartment

Rough enclosed pasture with smaller fields towards the south (Part of PRN 21838). The FE legal boundary follows the former boundary between rough and enclosed land.

Condition: Unknown Management: Management Category: Visited:

PRN 21696 Blaen-y-glyn Post medieval Farmstead

Farmstead marked on 1905 OS map. The site survives as a ruin and consists of the house and associated buildings. It lies close to a waterfall popular with visitors.

Condition:

Walls survive up to c. 2m. Management: Avoid use of heavy machinery. Remove any trees which threaten stability of site. Do not restock. Possible site for interpretation board. Management Category: C Visited: 14/05/96

PRN 21695 Talybont compartment 6025

Compartment

Multiperiod

Compartment: 411/1/6025 NGR SO0577017479

Formerly enclosed rough pasture with smaller irregular fields, some of improved pasture, towards the south (part of PRN 21838). The FE legal boundary on the northern side follows the former boundary between enclosed and common land.

Condition: Unknown Management: Management Category: Visited:

Talvbont

411/1/6024

Compartment: 411/1/6023

NGR SO0695217161

Compartment:

NGR SO0598017805

411/1/6024 Compartment: NGR SO0601917390

Management Category:

PRN 21697 Gors Fach House

Post medieval

Compartment: 411/1/6025 NGR SO0603717164

Structure shown as unroofed and abandoned on 1905 OS map, but occupied and named as Gors Fach on the 1841 Tithe map.

Condition:

Site of building visible as platform. Undergrowth obscures any structural remains. *Management:* Avoid use of heavy machinery. Remove any trees which threaten stability of site. Do not restock.

Management Category: C Visited: 14/05/96

PRN 21698 Blaen-y-glyn structure

Structure Post medieval

Compartment: 411/1/6025 NGR SO0579317634

Structure marked on tithe map but not on OS map. Not listed in the apportionment as a house.

Condition: Unknown Management: Management Category: Not evaluated Visited:

PRN 21692 Talybont compartment 6026 Compartment Multiperiod

Compartment: 411/1/6026 NGR SO0610516913

Mixture of deciduous woodland, underwood and conifer plantations enclosed in small irregular fields (part of PRN 21838). The southern boundary is formed by the Brecon-Merthyr railway (PRN 21814).

Condition: Unknown Management: Management Category: Visited:

PRN 9612 Glynderi Uchaf House Site House Post medieval

Ruined house site (CPAT 1981). Lies outside FE boundary

Condition: Management: Lies outside FE boundary. Management Category: Not evaluated Visited: 03/11/81

PRN 21691 Talybont compartment 6027 Compartment Multiperiod Compartment: 411/1/6027 NGR SO0588416746

Largely rough pasture, with patches of deciduous underwood on the northern edge. The southern FE legal boundary lies on the former boundary between enclosed and common land. The northern boundary follows the Brecon-Merthyr railway (PRN 21814) until it enters the tunnel (PRN 21831).

Condition: Unknown Management: Management Category: Visited:

30/07/96 - Report 191, CPAT Sites and Monuments Record 7a Church Street, Welshpool, Powys, SY21 7DL Tel: 01938 553670 Fax 01938 552179 Compartment: 411/1/6026 NGR SO0651116982

PRN Compartm		Talybont com	partment 6028 Multiperiod		NGR	Compartment: SO067101628	411/1/6028 3
Former rol land. The	ugh past northern	ure. The souther compartment bo	n FE legal boun oundary follows t	dary lies on the former bo he Brecon-Merthyr railwa	oundary betwee ay (PRN 21814	en enclosed and).	common
Condition: Unknown Managemo Managemo Visited:	ent:	gory:					
<i>PRN</i> Round bar		Troed y Rhiw	C ropmark Bronze Age		NGR	Compartment: SO068101614	411/1/6028 0
Circular cr found by C			RAF, AP, 1947).	Site falls within area of	afforestation a	nd no trace of thi	s feature
Condition: Managemo Managemo Visited:		gory: E					
PRN Compartm		Talybont com	o artment 6029 Multiperiod		NGF	<i>Compartment:</i> SO077261647	
between e	nclosed	and common lar	nd, while the nor	s. The southern FE legal thern compartment bound th is not marked on 1905	dary lies on the		
Condition:							
Unknowi Manageme							
Managem Visited:		gory:					
PRN Bridge	21689	Troed-y-rhiw b	nidge Modern		NGF	Compartment: SO081541677	411/1/6029 ′3
Bridge lyin	ig benea	th FE ride. Post-	dates 1905 as it	is not shown on OS 190	5 map.		
Managem	ent: se of hea ent Cate	vy machinery. <i>gory:</i> C					
Condition: Survives Managem Avoid us	intact ent: se of hea ent Cate	vy machinery.	uales 1900 as il		5 Шар.		

PRN 21687 Talybont compartment 6030 Compartment Multiperiod

Forest Enterprise Archaeological Survey 1996

Clwvd-Powvs Archaeological Trust

Compartment: 411/1/6030 NGR SO0766716755

Talybont

Largely an area of rough pasture with patchy underwood, with some small irregular fields of improved pasture on the northern edge (Part of PRN 21838). Southern boundary is formed by Brecon-Merthyr railway.

Condition: Unknown Management: Management Category: Visited:

30/07/96 - Report 191, CPAT Sites and Monuments Record 7a Church Street, Welshpool, Powys, SY21 7DL Tel: 01938 553670 Fax 01938 552179

PRN Compartmo		Talybont compartment 6031 Multiperiod		Compartment: SO084721707	411/1/6031 0			
	mproved pasture to the east and west enclosed in small irregular fields (Part of PRN 21838). In the centre an area of deciduous underwood. The southern boundary lies on the line of the Brecon-Merthyr railway (PRN 21814).							
Condition: Unknown Manageme Manageme Visited:	nt:	gory:						
PRN Bridge	21686	Ffynnon-fawr bridge l Post medieval		Compartment: SO086831718				
Position of road.	bridge o	r culvert over stream marked on 1905 OS map. Lies on comp	artment bo	oundary and clos	se to FE			
Condition: Unknown Manageme Manageme Visited:	ent:	gory: Not evaluated						
PRN Compartm		Talybont compartment 6032 Multiperiod		Compartment: SO091871709	411/1/6032 3			
legal bound	dary follo	gh pasture with isolated trees. One conifer plantation. The sou was the former boundary between improved and common land /lerthyr railway (PRN 21814).						
Condition: Unknown Manageme Manageme Visited:	nt:	gory:						
PRN Enclosure '		Ffynnon Fawr Cropmark Unknown		Compartment: SO091601714	411/1/6032 0			
		some 15m diam enclosed by rectangular enclosure (RAF, AP, no trace found by OS 1976.	1948) Site	e lies within area	of			
Condition: Manageme Manageme Visited:		gory: E						

PRN 21684 Ffynnon-fawr quarry Quarry Post medieval

30/07/96 - Report 191, CPAT Sites and Monuments Record

7a Church Street, Welshpool, Powys, SY21 7DL Tel: 01938 553670 Fax 01938 552179

Forest Enterprise Archaeological Survey 1996

Clwyd-Powys Archaeological Trust

Old quarry marked on 1905 OS map.

Condition: Unknown Management: Management Category: Not evaluated Visited: Compartment: 411/1/6032 NGR SO0919917213

Talybont

PRN 21679 Talybont compartment 6033 Compartment Multiperiod

Mixture of rough grazing, deciduous woodland, underwood and improved pasture enclosed in small irregular fields (Part of PRN 21838). The eastern boundary follows the Merthyr-Brecon railway (PRN 21814) while the FE legal boundary follows the line of a former trackway.

Condition: Unknown Management: Management Category: Visited:

PRN 21680 Ffynnon-fawr structure I Structure Post medieval

Small structure marked on OS map of 1905. Could be a small house, but is more likely to have been a stock pen or trough.

Condition: Unknown Management: Management Category: Not evaluated Visited:

PRN 21681 Ffynnon-fawr structure II Structure Post medieval

Small structure marked on OS 1905 map. Unlikely to be a house, probably a stock pen or trough.

Condition: Unknown Management: Management Category: Not evaluated Visited:

PRN 21682 Ffynnon-fawr Post medieval Farmstead

Farmstead shown on 1905 OS map. Appears to lie just outside FE legal boundary, but there may be associated buildings within.

Condition: Unknown Management: Establish location in relation to FE boundary. Management Category: Not evaluated Visited:

Compartment: 411/1/6033 NGR SO0923817429

Compartment: 411/1/6033

NGR SO0934817598

411/1/6033 Compartment:

Compartment:

NGR SO0927617550

411/1/6033

NGR SO0908617511

Talybont

PRN 21678 Talybont compartment 6034 Compartment Multiperiod

Compartment: 411/1/6034 NGR SO1016817963

Generally wooded area, the northern part called Coed Pant-y-rhiw. Probably originally deciduous woodland, but areas replanted with conifers. Also areas of underwood. The eastern FE legal boundary follows the former boundary between common and enclosed land, parts of which lie on a proposed Roman Road. The Bryn-oer tramway (PRN 21804) crosses the compartment from NE-SW, and the western boundary follows the Brecon-Merthyr railway (PRN 21814). An earlier trackway also crosses the compartment.

Condition: Unknown Management: Management Category: Visited:

PRN 21676 Talybont compartment 6035 Compartment Multiperiod Compartment: 411/1/6035 NGR SO0999318132

Former improved pasture with areas of underwood enclosed in small irregular fields (PRN 21838). The eastern edge is defined by the Brecon-Merthyr railway (PRN 21814), and the western by Talybont reservoir.

Condition: Unknown Management: Management Category: Visited:

PRN 2378 Cae Garn Placename I Barrow ? Prehistoric ?

Name suggestive of a cairn or other stones. No further details.

Condition: Unknown Management: Management Category: E Visited:

PRN 21677 Pant-y-rhiw structure Structure Post medieval

Small rectangular structure marked on OS 1905 map as unroofed. In an area of underwood. Could be a house or stock pen.

Condition: Unknown Management: Management Category: Not evaluated Visited: Compartment: 411/1/6035 NGR SO0985018070

Compartment: 411/1/6035 NGR SO1004818301

PRN 21673 Talybont compartment 6037 Compartment Multiperiod

Forest Enterprise Archaeological Survey 1996

Clwvd-Powvs Archaeological Trust

Compartment: 411/1/6037 NGR SO1073319256

Talybont

Area of rough pasture with isolated trees and boundaries running from E to W. Part of PRN 21838. The northern part consisted of underwood. The eastern FE legal boundary lies on the former boundary between enclosed and common land, while the western boundary lies on the Bryn-oer tramway (PRN 21804)

Condition: Unknown Management: Management Category: Visited:

PRN 984 Pant y Wenallt Find Find Bronze Age Compartment: 411/1/6037 NGR SO1101820019

Bronze looped socketed axe found in field NE of Pant-y-wenallt farm buildings at SO125208 in 1936 (Grimes, W.F. 1951). 0.088m long with socket diameters of 0.038m and 0.045m. Now in the National Museum of Wales.

Condition: Management: Management Category: E Visited:

	ise Archaeological Survey 1996 chaeological Trust	Talybont
PRN 9687 Limekiln	Dan y Wenallt Lime Kiln Post medieval	Compartment: 411/1/6037 NGR SO1091020290
Slight remains onl	y (CPAT 1981)	
Condition: Management: Present conditio Management Cate Visited:	n should be checked. egory: D	
PRN 21783 Compartment	Talybont compartment 6038 Multiperiod	Compartment: 411/1/6038 NGR SO1099021575
Largely former de the compartment.	ciduous woodland known as Craig Dan-y-wenallt. The Bryn-oer	tramway (PRN 21804) runs through
Condition: Unknown Management: Management Cate Visited:	egory:	
PRN 5703 Find	Cwmgelynen Lane Find Mesolithic ?	Compartment: 411/1/6038 NGR SO1100022000
Small core of grey detail.	flint with milky white patina found in Cwmgelynen lane, Talybo	ont (Savory, H.N. 1971a). No further
Condition: Management: Management Cate Visited:	egory: E	
PRN 9685 House	Dan y Wenallt House Site I Post medieval	Compartment: 411/1/6038 NGR SO1093020500
Remains of shell of	only (CPAT 1981)	
Condition: Management: Establish preser Management Cate Visited: 13/04/81		
PRN 9686 House	Dan Y Wenallt House Site II Post medieval	Compartment: 411/1/6038 NGR SO1097020470
Remains of outer	wall only (CPAT 1981)	
Condition: Management: Establish preser Management Cate Visited: 13/04/81		

Forest Enterprise Archaeological Survey 1996 Clwyd-Powys Archaeological Trust	Talybont
PRN 21784 Charcoal burning mound Charcoal burning mound Post medieval	Compartment: 411/1/6038 NGR SO1101521736
Platform, c 6.5m across. Soil heavily stained with charcoal. Coppice stoc	ols,some of oak in vicinity.
Condition: Planted over, but otherwise intact. Management: Remove trees during harvesting and do not restock. Avoid use of heav Management Category: C Visited: 29/05/96	y machinery.
PRN 21638 Talybont compartment 6039 Compartment Multiperiod	Compartment: 411/1/6039 NGR SO1281624503
Area of rough pasture with large stands of unenclosed mixed woodland. fields. Allt-yr-Esgair, a large scheduled hillfort, lies partly in the western h	
Condition: Unknown Management: Management Category: Visited:	
PRN 657 Allt yr Esgair Hillfort {S} Hillfort Iron Age	Compartment: 411/1/6039 NGR SO1261024350
Univallate contour fort enclosing south-east end of ridge which runs north linear quarries encircling the ridge and giving the appearance of a large t	
Condition: Management: Scheduled Ancient Monument R153. Management Category: B Visited:	
PRN 3203 Allt yr Esgair Hollow Way Trackway Post medieval	Compartment: 411/1/6039 NGR SO1270024300
Disused hollow way associated with quarries on Allt y Esgair.	
Condition: Management: Management Category: C Visited:	
PRN 5090 Allt yr Esgair Cairn Round barrow Bronze Age	Compartment: 411/1/6039 NGR SO1261024350
Mutillated cairn 11m dia by 0.6m high. Central hole 1m dia by 0.3m dee Esgair within hillfort PRN 657.	o may attest robbing. Lies on summit of Allt-yr
Condition: Management:	

Talvbont

Avoid use of heavy machinery. Maintain buffer zone around site. Do not restock. Management Category: B Visited:

PRN 21639 Allt-yr-Esgair quarry I Quarry Post medieval

Old quarry marked on 1905 OS map.

Condition: Unknown Management: Management Category: Not evaluated Visited:

PRN 21640 Allt-yr-Esgair quarry II Quarry Post medieval

Quarry marked on 1905 OS map

Condition: Unknown Management: Management Category: Not evaluated Visited:

PRN 21663 Talybont compartment 6041 Compartment Multiperiod

Part of Buckland Hill park (PRN 21836). Rough pasture with large stands of coniferous and deciduous trees, some unenclosed. Smaller enclosed conifer plantations also.

Condition: Unknown Management: Management Category: Visited:

PRN 21664 Buckland Hill quarry Quarry Post medieval

Quarry marked on 1905 OS map

Condition: Unknown Management: Management Category: Not evaluated Visited:

PRN 21665 Buckland Hill plantation Plantation Post medieval

Square enclosure marked on 1905 OS map. Not marked as plantation, but is marked as such on tithe map.

Condition: Plantation walls survive to c 1m high. Management: Management Category: C Visited: 14/05/96 Compartment: 411/1/6039 NGR SO1261024550

Compartment: 411/1/6039 NGR SO1264024321

Compartment:

NGR SO1388921563

Compartment: 411/1/6041 NGR SO1452121943

Compartment: 411/1/6041 NGR SO1362721606

411/1/6041

Compartment: 411/1/6041 NGR SO1353521743

Earthwork Unknown

Earthwork of uncertain type shown on OS 1905 6"series. Could be guarry or pond.

Condition: Unknown Management: Management Category: Not evaluated Visited:

PRN 21667 Talybont compartment 6042 Compartment

Multiperiod

Compartment: 411/1/6042 NGR SO1416921405

Compartment: 411/1/6043

NGR SO1322321078

Part of Buckland Hill park (PRN 21836). Large stands of mixed woodland in rough pasture with occasional boundaries. The southeastern FE legal boundary follows the parish boundary.

Condition: Unknown Management: Management Category: Visited:

PRN 21668 Talybont compartment 6043 Multiperiod Compartment

Part of Buckland Hill park (PRN 21836). Large areas of unenclosed mixed woodland and rough pasture, with irregular boundaries. One enclosed conifer plantation, and two smaller triangular stands of conifers which probably represent pheasant hides. FE legal boundary on the eastern side lies on parish boundary.

Condition: Unknown Management: Management Category: Visited:

PRN 21669 Buckland Icehouse Post medieval Icehouse

Compartment: 411/1/6043 NGR SO1323921518

Entrance of icehouse lies outside FE legal boundary, but underground part lies on FE land. Colony of Lesser Horseshoe Bats use the structure as a roost.

Condition: Survives intact Management: See detailed recommendations in report 1996. Note wildlife constraint. Management Category: B Visited: 14/05/96

PRN 21670 Buckland House reservoir Reservoir Post medieval

Stone built covered reservoir associated with Buckland House.

Condition:

Survives intact with arched entrance and sluice.

Management:

Avoid use of heavy machinery. Remove any trees which threaten stability of site. Do not restock. Management Category: C

Visited: 14/05/96

30/07/96 - Report 191, CPAT Sites and Monuments Record

7a Church Street, Welshpool, Powys, SY21 7DL Tel: 01938 553670 Fax 01938 552179

Compartment: 411/1/6043 NGR SO1317121259

PRN 21671 Buckland Hill pond Pond Unknown

Small pond, possibly natural.

Condition: Recently cleaned out by FE. Management: Management Category: D Visited: 14/05/96

PRN 21672 Talybont compartment 6044 Compartment Multiperiod

Former rough pasture with isolated trees and deciduous woodland on steeply sloping valley side. Few boundaries. The FE legal boundary follows the boundary between common and enclosed land on the southwestern side.

Condition: Unknown Management: Management Category: Visited:

PRN 21712 Talybont compartment 6046 Compartment Multiperiod

Mixture of rough and improved pasture, and deciduous woodland and underwood in small and irregular fields (Part of PRN 21835). There is also a snall conifer plantation. The Bryn-oer tramway (PRN 21804) asses through the compartment. The southern part of the northwestern FE legal boundary lies on the former boundary between improved and common land.

Condition: Unknown Management: Management Category: Visited:

PRN 2380 Pen Bwich Glasgwm Pillow Mounds Pillow mound Post medieval

Group of 15 pillow mounds and 1 platform house (RCAHMW archive) Site said to have been levelled by Ordnance Survey (OS, 1981), but in fact it survives in good condition. The platform house and two of the mounds said by RCAHMW archive to be at SO093165.

Condition:

Mounds survive to c. 0.4m. The platform was not located, but is also likely to survive. Management:

Area of pillow mounds and house platform should be clear felled and maintained as open area within forest. See detailed recommendations in report 1996.

Management Category: B Visited: 11/04/96 Compartment: 411/1/6046 NGR SO0970616481

Compartment: 411/1/6043 NGR SO1358120997

Talybont

Compartment: 411/1/6046 NGR SO0930016400

Compartment: 411/1/6044 NGR SO1243819814

PRN 21713 Gelli-bant Farmstead Post medieval Farmstead marked on 1905 OS map. Lies just outside FE legal boundary, but there may be associated features within. Condition: Unknown

Management: Management Category: Not evaluated Visited:

PRN 21714 Glasgwm Structure Structure Post medieval

Small structure marked on 1905 OS map which is probably a trough or small stock pen.

Condition: Unknown Management: Management Category: Not evaluated Visited:

PRN 21715 Talybont compartment 6047 Multiperiod Compartment

Rough and improved pasture enclosed in small and irregular fields (Part of PRN 21835). An area of deciduous woodland and underwood lay across the centre of the compartment. The western FE legal boundary follows the former boundary between enclosed and common land. The Bryn-oer tramway (PRN 21804) crosses the compartment.

Condition: Unknown Management: Management Category: Visited:

PRN 21716 Glascwm-uchaf Farmstead Post medieval

Farmstead shown on 1905 OS map, next to the Bryn-oer tramway.

Condition: Survives in ruins. Walls to c.2m high. Management: Avoid use of heavy machinery. Remove any trees which threaten stability of site. Do not restock. Management Category: C Visited: 14/05/96

PRN 21717 Talybont compartment 6048 Multiperiod Compartment

Improved pasture and deciduous woodland and underwood enclosed in small irregular fields (Part of PRN 21835). Towards the southwest rough pasture with occasional trees. The FE legal boundary on the southwestern side is formed by the Bryn-oer tramway (PRN 21804). The parish boundary follows the stream which forms the eastern boundary of the compartment.

Condition: Unknown Management: Management Category: Visited: 30/07/96 - Report 191, CPAT Sites and Monuments Record 7a Church Street, Welshpool, Powys, SY21 7DL Tel: 01938 553670 Fax 01938 552179

Compartment: 411/1/6047 NGR SO0928116112

Compartment:

NGR SO0945615344

NGR SO1016516676

Talybont

411/1/6046

411/1/6047

411/1/6048

411/1/6046 Compartment:

Forest Enterprise Archaeological Survey 1996 Clwvd-Powvs Archaeological Trust

Compartment:

Compartment:

NGR SO0943815863

NGR SO0947216552

PRN 21718 Dan-y-duren

Farmstead Post medieval

Site of former farmstead shown on OS 1905 map. Appears to have been abandoned when FE took over land, and demolished.

Condition:

Walls survive up to 2m high, but the demolition has obscured many elements. *Management:* Avoid use of heavy machinery. Remove any trees which threaten stability of site. Do not restock. *Management Category:* C

Visited: 15/05/96

PRN 21719 Ysgubor-isaf House Post medieval

Site of house marked on 1905 OS map as abandoned.

Condition:

Site visible and low walls survive in undergrowth. Management: Management Category: D Visited: 14/05/96

PRN	21720	Bryn-oer tramway limekiln	Compartment: 411/1/6048
Limekiln		Post medieval	NGR SO0941414993

Small limekiln built into face of rock at side of Bryn-oer tramway. Lies close to FE legal boundary.

Condition:

Survives intact but partially collapsed.

Management:

Avoid use of heavy machinery. Remove any trees which threaten stability of site. Do not restock. Management Category: C Visited: 14/05/96

PRN 21721 Talybont compartment 6049 Compartment Multiperiod

Compartment: 411/1/6049 NGR SO1004315428

Former area of improved pasture enclosed in small and irregular fields (Part of PRN 21835). The southeastern part was deciduous woodland. The southeastern FE legal boundary lies on the former boundary between enclosed and common land. The parish boundary follows the stream which forms the western edge of the compartment.

Condition: Unknown Management: Management Category: Visited: 411/1/6048

Compartment: 411/1/6048 NGR SO0930915306

Compartment:

NGR SO0959415274

Forest Enterprise Archaeological Survey 1996 Clwyd-Powys Archaeological Trust	Talybont
PRN 21722 Pen-y-waen limekiln l Limekiln Post medieval	Compartment: 411/1/6049 NGR SO0995215083
Limekiln shown on OS 1905 map. Appears to lie just outside FE legal boundary.	
Condition: Partially collapsed but otherwise intact Management: Check exact location in relation to FE boundary. Avoid use of heavy machinery. Remove any trees which threaten stability of site. I Management Category: C Visited: 14/05/96	Do not restock.
PRN 21723 Pen-y-waen limekiln Limekiln Post medieval	Compartment: 411/1/6049 NGR SO1001015135
Limekiln marked on 1905 OS map. Appears to lie just outside FE legal boundary.	
Condition: Partially collapsed but otherwise intact. Management: Check on position in relation to FE boundary. Avoid use of heavy machinery. Remove any trees which threaten stability of site. Management Category: C Visited: 14/05/96	Do not restock.
PRN 21724 Ysgubor-isaf limekiln Limekiln Post medieval	Compartment: 411/1/6049 NGR SO0972215270
Large free-standing limekiln. Channel with sluice gate survives just to the south.	
Condition: Partially collapsed due to mature tree on roof, but otherwise intact. Management: Remove large tree. Management Category: C Visited: 11/04/96	

PRN 21725 Ysgubor limekiln structure Structure

Post medieval

Large structure associated with limekiln (PRN 21724)

Forest Enterprise Archaeological Survey 1996

Condition:

Survives in ruins. Walls up to 3m Management: Avoid use of heavy machinery. Remove any trees which threaten stability of site. Do not restock. Management Category: C Visited: 11/04/96

Compartment: 411/1/6049 NGR SO0969815247

PRN 21727 Talybont compartment 6050 Compartment Multiperiod

Improved pasture enclosed in small irregular fields to the west (Part of PRN 21835). To the east deciduous woodland and underwood known as Coed Craig-ty-bach. On the eastern edge of the compartment rough pasture with isolated trees. The eastern FE legal boundary follows the former boundary between common and enclosed land.

Condition: Unknown Management: Management Category: Visited:

PRN 9697 Pyrgad House Site House Post medieval

Rubble is just discernable through trees (CPAT 1981)

Condition: Management: Establish present condition. Management Category: C Visited: 01/06/81

PRN 9698 Coed Craig Ty Bach House Site House Post medieval

House site

Condition: Management: Management Category: Not evaluated Visited: 01/06/81

PRN 21726 Talybont compartment 6052 Compartment Multiperiod

Largely deciduous woodland and underwood, with small irregular boundaries towards the north.

Condition: Unknown Management: Management Category: Visited:

PRN 21728 Clog-fawr structures Structure Post medieval

Small structures marked on 1905 OS map which probably represent stock pens, but could be a house and associated buildings.

Condition: Unknown Management: Management Category: Not evaluated Visited:

alybont compartment 6052

Compartment: 411/1/6050 NGR SO1020515970

Compartment: 411/1/6050 NGR SO1034316252

Compartment: 411/1/6052 NGR SO1151717058

Compartment: 411/1/6050 NGR SO1043415997

Compartment: 411/1/6052 NGR SO1143517291

PRN 21730 Talybont compartment 6053 Compartment Multiperiod

Compartment: 411/1/6053 NGR SO1406917087

The southern part was largely conifer plantations, probably a replanted deciduous woodland called Coed-y-waen. The northern part was improved pasture in small irregular fields. Between the two was rough pasture with deciduous woodland. The western FE legal boundary lies on the former boundary between enclosed and common ground.

Condition: Unknown Management: Management Category: Visited:

PRN 9706 Blaen y Cwm House Site House Post medieval

Derelict house site. Roof partially removed (CPAT visit 1980)

Condition: Management: Establish present condition. Management Category: C Visited: 18/12/80

PRN 9707 Cae Rhos House Site I House Post medieval

Derelict house site (CPAT visit 1980)

Condition: Management: Establish present condition. Management Category: C Visited: 18/12/80

PRN 9709 Cae Rhos House Site II House Post medieval

Derelict house site (CPAT visit 1980). Appears to lie just outside FE legal boundary

Condition: Management: Establish present condition and exact location in relation to FE boundary. Management Category: C Visited: 18/12/80

PRN 21729 Talybont compartment 6054 Compartment Multiperiod

Compartment: 411/1/6054 NGR SO1448716771

Largely an area of underwood, enclosed in large but irregular fields. Small irregular fields of rough pasture and deciduous woodland to the north and improved pasture to the southwest. The eastern FE legal boundary follows the former boundary between enclosed and common land.

Condition: Unknown Management: Management Category: Visited:

30/07/96 - Report 191, CPAT Sites and Monuments Record 7a Church Street, Welshpool, Powys, SY21 7DL Tel: 01938 553670 Fax 01938 552179 Compartment: 411/1/6053 NGR SO1420016900

Compartment: 411/1/6053 NGR SO1394616567

Compartment: 411/1/6053 NGR SO1392316512

Forest Enterprise Archaeological Survey 1996 Clwyd-Powys Archaeological Trust				
	Compartment: 411/1/6054 SO1402316584			
Derelict house site. Gable ends with low walls in between (CPAT visit 1980)				
Condition: Management: Establish present condition. Management Category: C Visited: 18/12/80				
	Compartment: 411/1/6054 SO1408716621			
Derelict house site, with standing walls (CPAT 1980)				
Condition: Management: Management Category: Not evaluated Visited: 18/12/80				
	Compartment: 411/1/6055 SO0979917720			
The compartment is the main FE road running through the forest on the southeastern side o on the former Brecon-Merthyr railway (PRN 21814).	of Talybont reservoir. It lies			
Condition: Unknown Management: Management Category: Visited:				
	Compartment: 411/1/6055 SO1088221308			
Possible site of bridge or culvert where stream runs beneath the railway (PRN 21814).				
Condition: Unknown Management: Management Category: Not evaluated Visited:				
	Compartment: 411/1/6055 SO1036619113			
Possible site of bridge where stream goes under railway (PRN 21814)				
Condition: Unknown Management: Management Category: Not evaluated Visited:				

Visited:

Clwyd-Powys Archaeological Trust	raybon
PRN 21817 Railway bridge Bridge Modern	Compartment: 411/1/6055 NGR SO1035118842
Possible site of bridge where railway (PRN 21814) passes over stream.	
Condition: Unknown Management: Management Category: Not evaluated Visited:	
PRN 21818 Pant-y-rhiw station Station Modern	Compartment: 411/1/6055 NGR SO1028918519
Former station on Brecon-Merthyr railway (PRN 21814).	
Condition: Restored as used as an outdoor pursuits centre. Management: Management Category: C Visited: 29/05/96	
PRN 21819 Railway Bridge Bridge Modern	Compartment: 411/1/6055 NGR SO0915217210
Possible site of bridge where railway (PRN 21814) goes over stream and former tra	ckway).
Condition: Unknown Management: Management Category: Not evaluated Visited:	
PRN 21820 Railway bridge Bridge Modern	Compartment: 411/1/6055 NGR SO0906417146
Possible site of bridge where railway (PRN 21814) goes over stream.	
Condition: Unknown Management: Management Category: Not evaluated Visited:	
PRN 21821 Railway bridge Bridge Modern	Compartment: 411/1/6055 NGR SO0882816992
Possible site of bridge where railway (PRN 21814) goes over stream.	
Condition: Unknown Management: Management Category: Not evaluated Visited:	

Talybont

Forest Enterprise Archaeological Survey 1996

Forest Enterprise Archaeological Survey 1996	
Clwyd-Powys Archaeological Trust	

PRN	21822	Railway bridge
Bridge		Modern

Possible site of bridge where railway (PRN 21814) goes over stream

Condition: Unknown Management: Management Category: Not evaluated Visited:

PRN 21823 Railway bridge Bridge Modern

Possible bridge where railway (PRN 21814) goes over stream

Condition: Unknown Management: Management Category: Not evaluated Visited:

PRN 21824 Railway bridge Bridge Modern

Possible site of bridge where railway (PRN 21814) goes over stream.

Condition: Unknown Management: Management Category: Not evaluated Visited:

PRN 21825 Railway bridge Bridge Modern

Possible site of bridge where railway (PRN 21814) goes over stream

Condition: Unknown Management: Management Category: Not evaluated Visited:

PRN 21826 Railway bridge Bridge Modern

Possible site of bridge where railway (PRN 218140 goes over stream

Condition: Unknown Management: Management Category: Not evaluated Visited: Compartment: 411/1/6055 NGR SO0871216935

Compartment: 411/1/6055 NGR SO0850516904

Compartment: 411/1/6055 NGR SO0811616840

Compartment: 411/1/6055 NGR SO0729316447

Compartment: 411/1/6055 NGR SO0710816435

Forest Enterprise Archaeological Survey 199	96
Clwyd-Powys Archaeological Trust	

Ciwyd-Powys Archaeological Trust	
PRN 21827 Railway bridge Bridge Modern	Compartment: 411/1/6055 NGR SO0686316461
Possible site of bridge where railway (PRN 21814) goes over stream	
Condition: Unknown Management: Management Category: Not evaluated Visited:	
PRN 21828 Railway bridge Bridge Modern	Compartment: 411/1/6055 NGR SO0644616569
Possible site of bridge where railway goes over stream.	
Condition: Unknown Management: Management Category: Not evaluated Visited:	
PRN 21829 Railway bridge Bridge Modern	<i>Compartment:</i> 411/1/6055 NGR SO0617716738
Possible site of bridge where railway (PRN 21814) goes over stream	
Condition: Unknown Management: Management Category: Not evaluated Visited:	
PRN 21830 Railway bridge Bridge Modern	Compartment: 411/1/6055 NGR SO0598116842
Possible site of bridge where railway (PRN 21814) goes over stream	
Condition: Unknown Management: Management Category: Not evaluated Visited:	
PRN 21831 Talybont tunnel Tunnel Modern	Compartment: 411/1/6055 NGR SO0564117133
Tunnel on Brecon-Merthyr railawy (PRN 21814). Stone built. Only entrance on Taly top of Taf Fechan valley.	bont side seen. Tunnel comes out at

Condition: Survives intact Management: Management Category: C Visited:

Talybont

PRN 21734 Talybont compartment 6095 Compartment Multiperiod

Rough pasture enclosed in large but irregular fields.

Condition: Unknown Management: Management Category: Visited:

PRN 21735 Cwm Carn-eilw structure II Structure Post medieval

Small structure marked on 1905 OS map. Could be a small stock pen or trough

Condition: Unknown Management: Management Category: Not evaluated Visited:

21731 Talybont compartment 6096 PRN Compartment Multiperiod

Area of rough and improved pasture enclosed in large but irregular fields.

Condition: Unknown Management: Management Category: Visited:

PRN 21732 Carno structure Structure Post medieval

Structure marked on 1905 OS map. Lies on or close to FE legal boundary.

Condition: Unknown Management: Management Category: Not evaluated Visited:

PRN 21733 Cwm-carn-eilw structure Structure Post medieval

Small structure marked on 1905 OS map. Could be a small stock pen or trough.

Condition: Unknown Management: Management Category: Not evaluated Visited:

Compartment: 411/1/6095 NGR SO1604513327

Compartment: 411/1/6096 NGR SO1637613465

Compartment: 411/1/6096 NGR SO1650013159

411/1/6096 Compartment: NGR SO1602413647

Compartment: 411/1/6095 NGR SO1581413504

PRN 21804 Bryn-oer tramway

Tramway

Post-medieval

Compartment: Multiple NGR SO1050118199

Tramway which runs from Talybont-on-Usk to the limestone quarries above Dyffryn Crawnon. Constructed c.1800. It runs through the Talybont valley and across the ridge into Dyffryn Crawnon.

Condition:

Variable, but it is well preserved in a number of stretches. Management: Management Category: B Visited: 11/04/96

PRN 21814 Brecon-Merthyr Railway Railway Modern

Compartment: Multiple NGR SO0532617210

The railway was opened in 1863. There are a number of bridges and culverts along its length. Where bridges are predicted they have seperate PRN's. More probably survive however.

Condition:

Main FE road lies on top of the railway in the Talybont forest. Management: Management Category: C Visited: 29/05/96

PRN 21832 Coity field system Landscape Multiperiod

System of small and irregular fields with walled boundaries and embanked and hedged lanes. The lanes lead onto the common land from the lowlands. Towards the edge of the common land the tracks are funnels shaped. The pattern of fields suggests a medieval date.

Condition:

Largely survives in good condition, though in clear fell areas the boundaries are less well preserved Management: Landscape requires field evaluation. Management Category: A Visited:

PRN 21833 Coity Wood Managed Woodland Unknown

Managed woodland. Close to canal, so could have charcoal burning platforms surviving.

Condition: Planted with conifers Management: Landscape requires field evaluation. Management Category: A Visited: NGR SO0928822742

Multiple

Compartment: Multiple NGR SO0969922997

Compartment:

Multiple

PRN 21835 Dyffryn Crawnon field systems Landscape

Multiperiod

Compartment: Multiple NGR SO0956815568

Small irregular fields. The ppatterns suggests that the fields are at least medieval in date. An unseen map of the 16th century apparently shows a similar field system to the present one. The Bryn-oer tramway (PRN 21804) cuts across the top of the fields.

Condition:

Variable, but generally in good condition. Part of the area is not planted. Management: Landscape requires field evaluation. Management Category: A Visited:

PRN 21836 Buckland Hill Park Landscape Multiperiod

Former parkland belonging to Buckland House. In 1905 it was a mixture of conifer stands, areas of open deciduous woodland and rough grazing.

Condition:

Replanted with conifers. Many of the elements still survive, such as the plantation enclosing walls. Management: Landscape requires field evaluation. Management Category: A

Visited: 11/04/96

PRN 21837 Talybont Valley Field Systems Multiperiod Landscape

Multiple Compartment: NGR SO0910118124

Compartment:

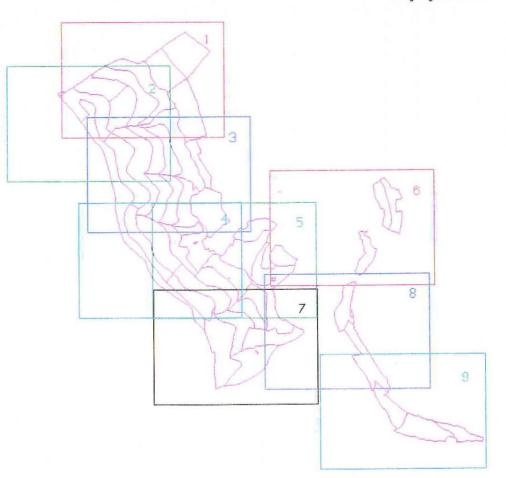
NGR SO1360821337

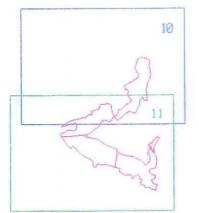
Small and irregular fields which run up the Talybont valley. Their pattern suggest that they are of medieval date if not earlier. Generally smaller fields towards the bottom of the valley and larger ones towards the ridges. Common land boundaries are irregular. 1905 map suggests that many of the fields were redundant as there had been secondary woodland growth.

Condition:

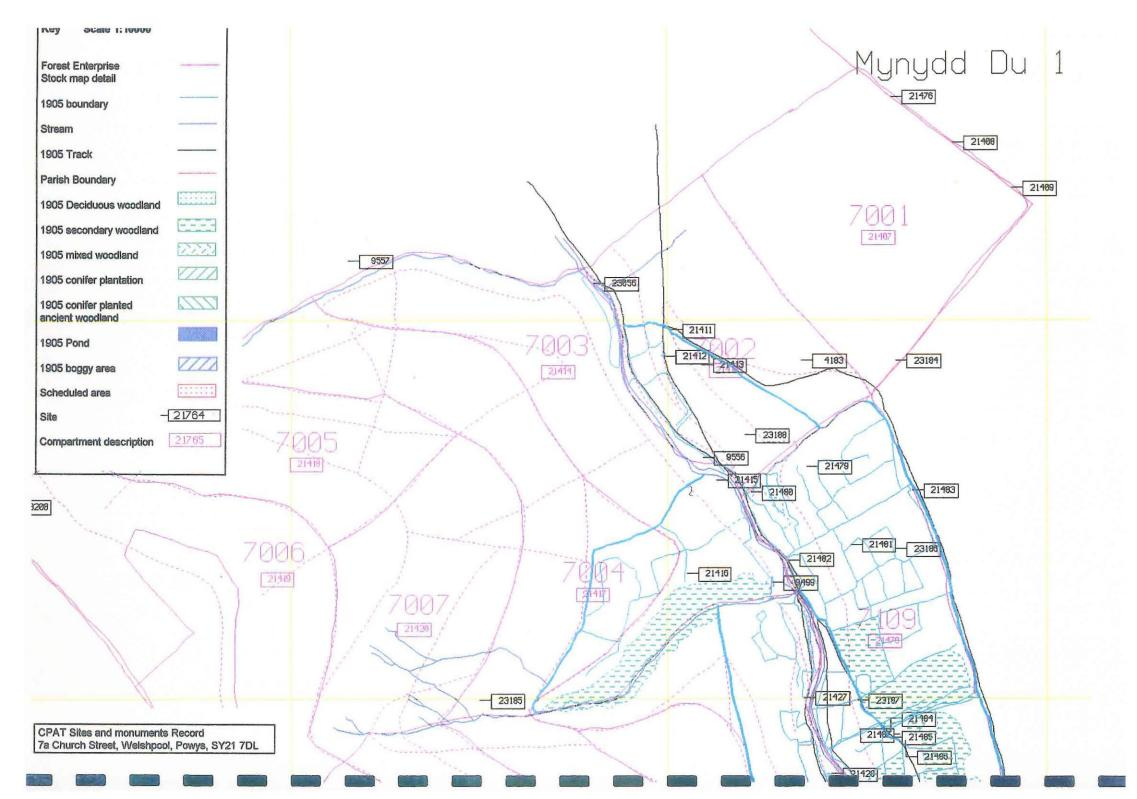
Variable. Much of the valley is planted with conifers. Management: Landscape requires field evaluation. Management Category: A Visited: 14/05/96

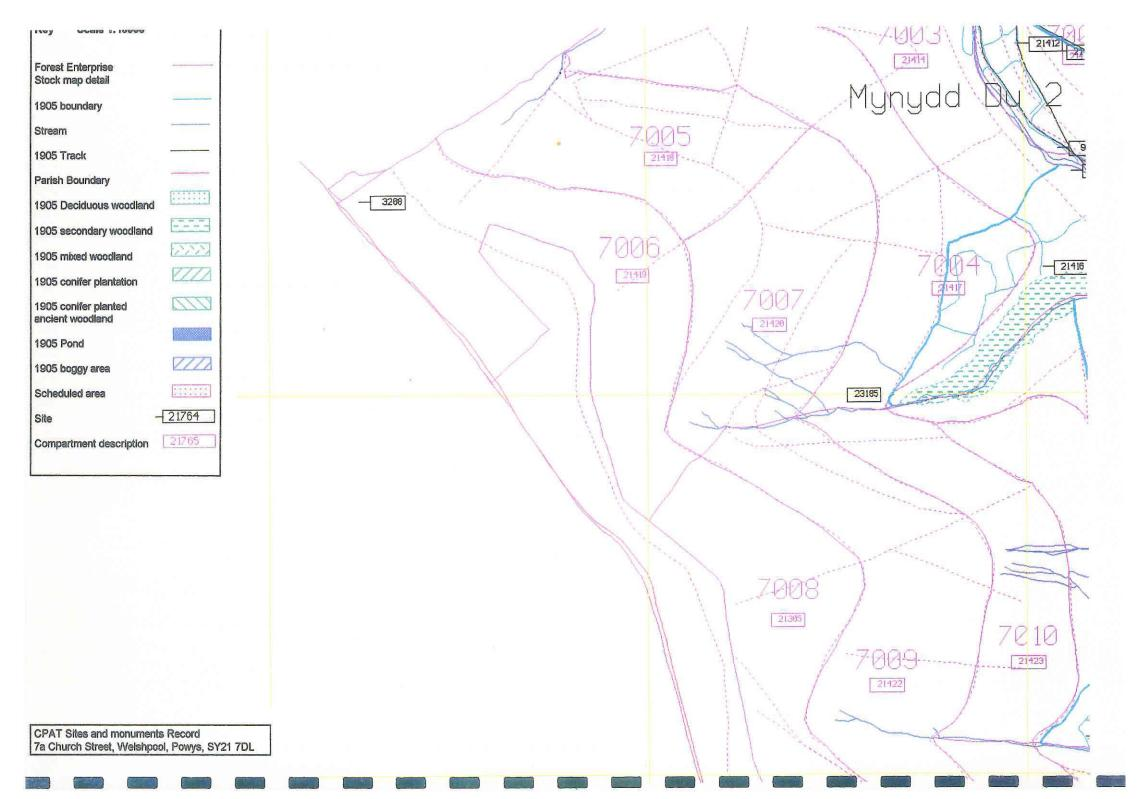
Mynydd Du

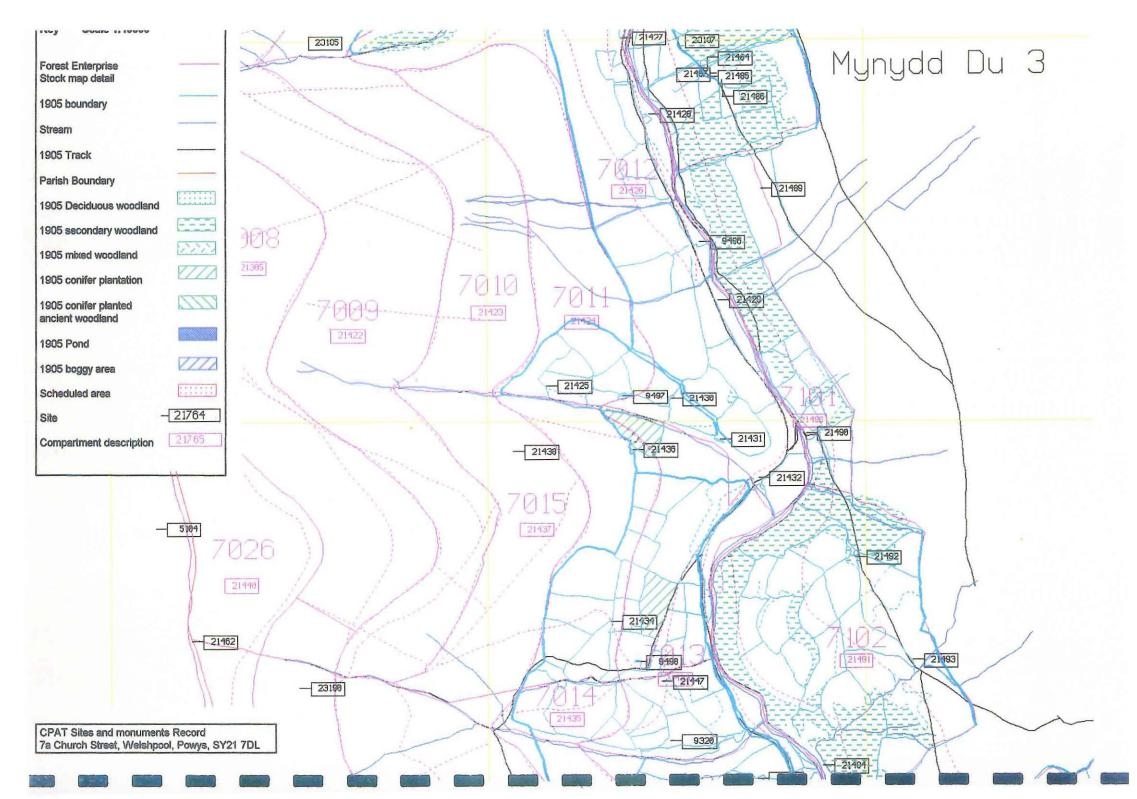


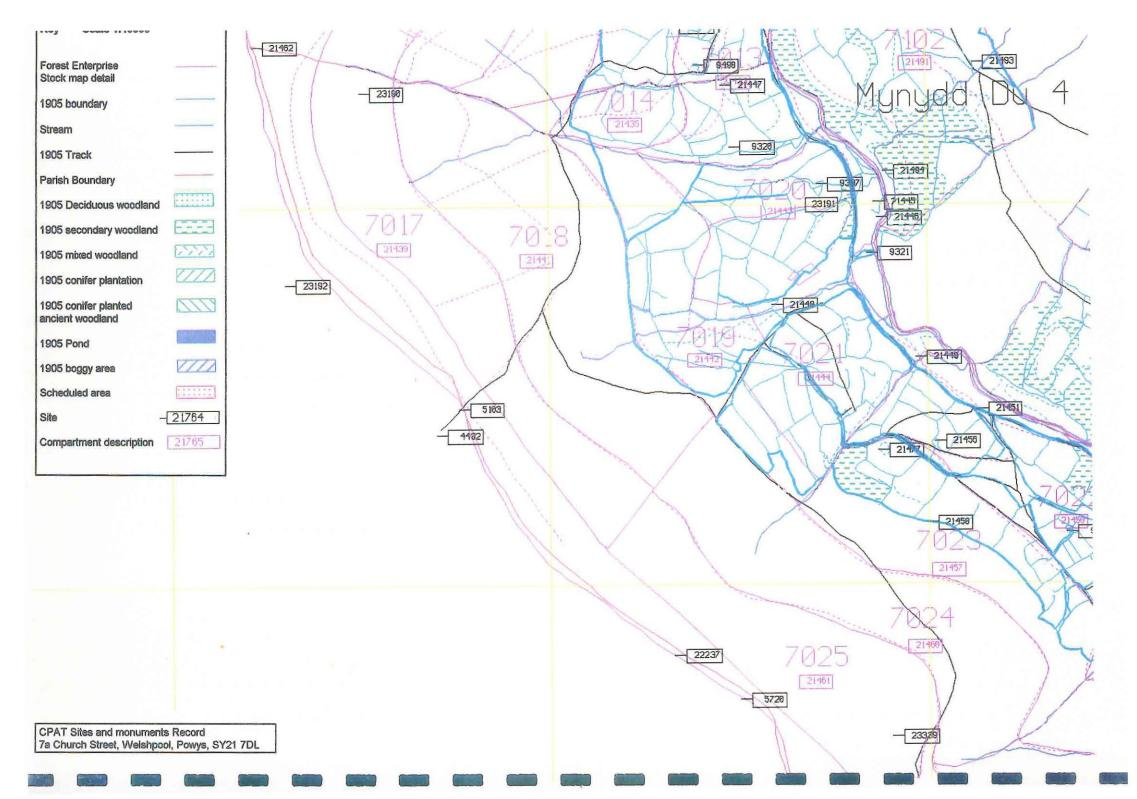


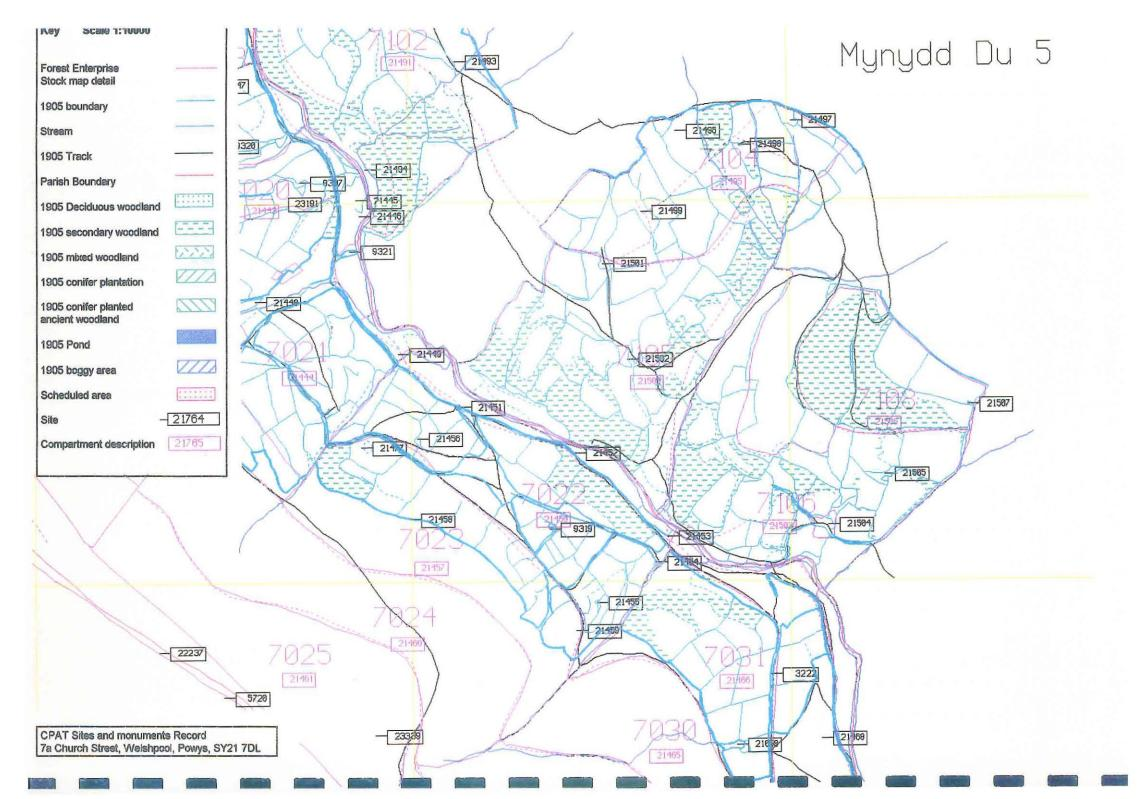
30/07/96 - Report 191, CPAT Sites and Monuments Record 7a Church Street, Welshpool, Powys, SY21 7DL Tel: 01938 553670 Fax: 01938 552179

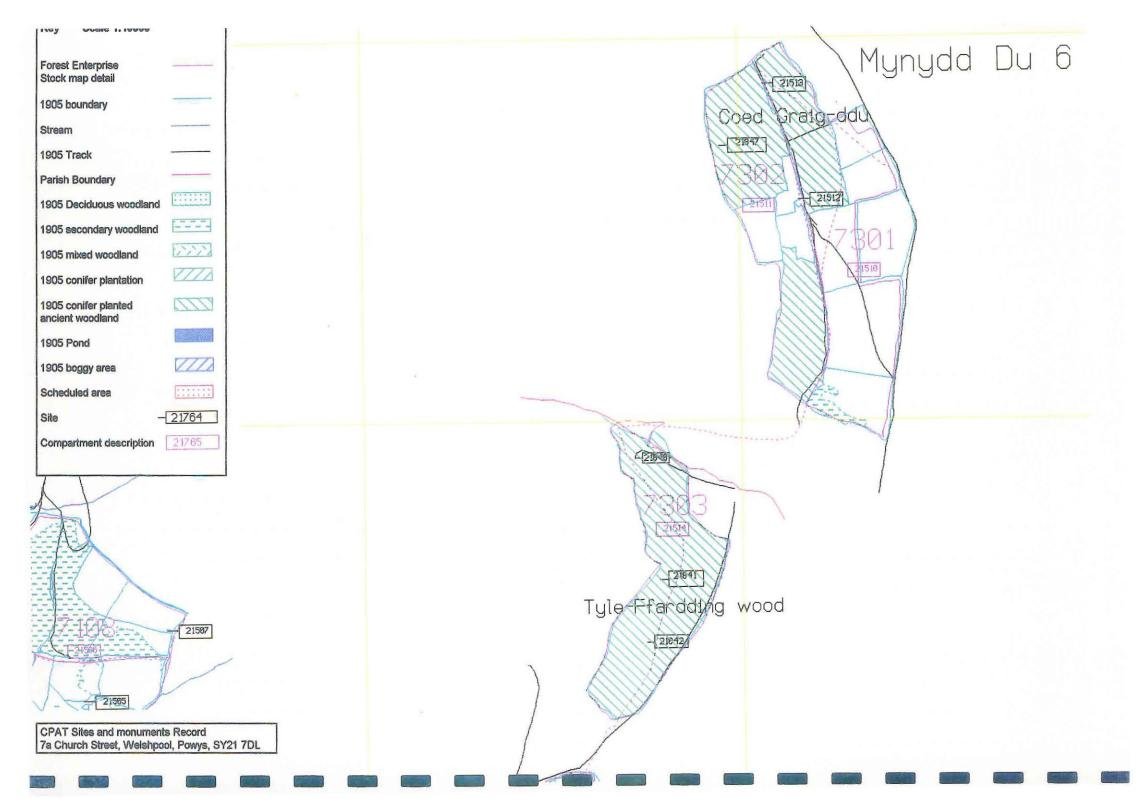


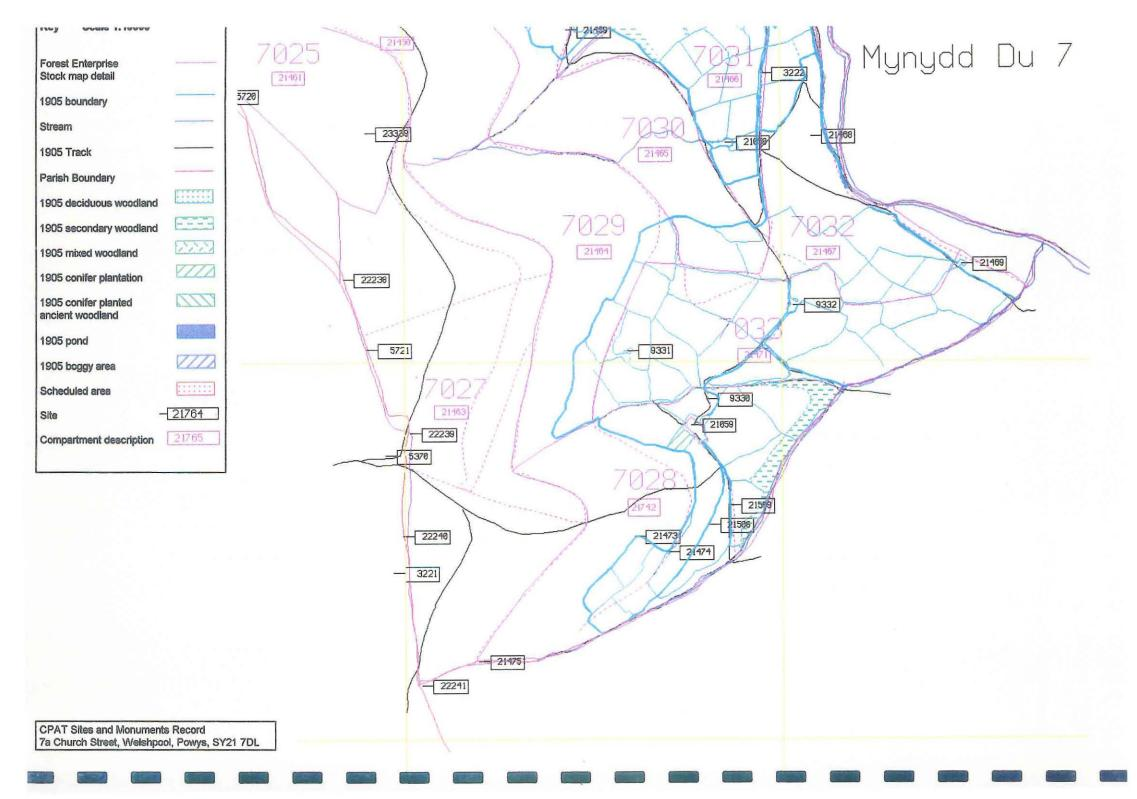


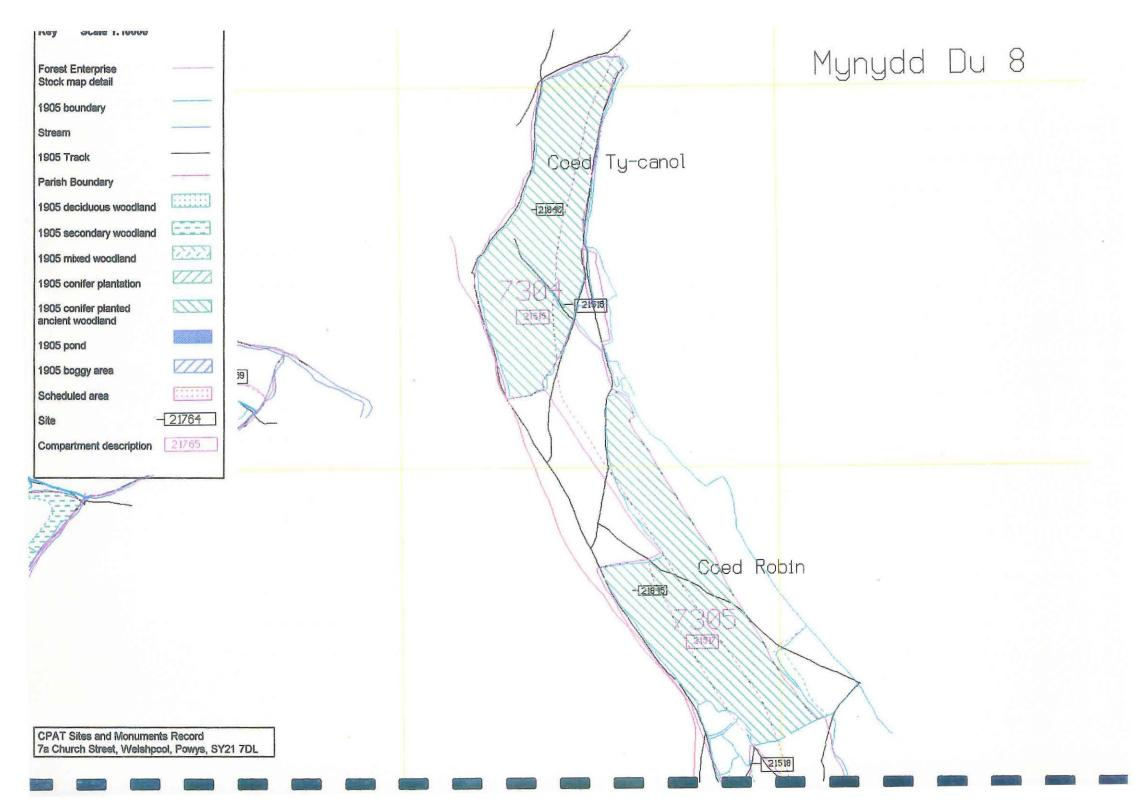


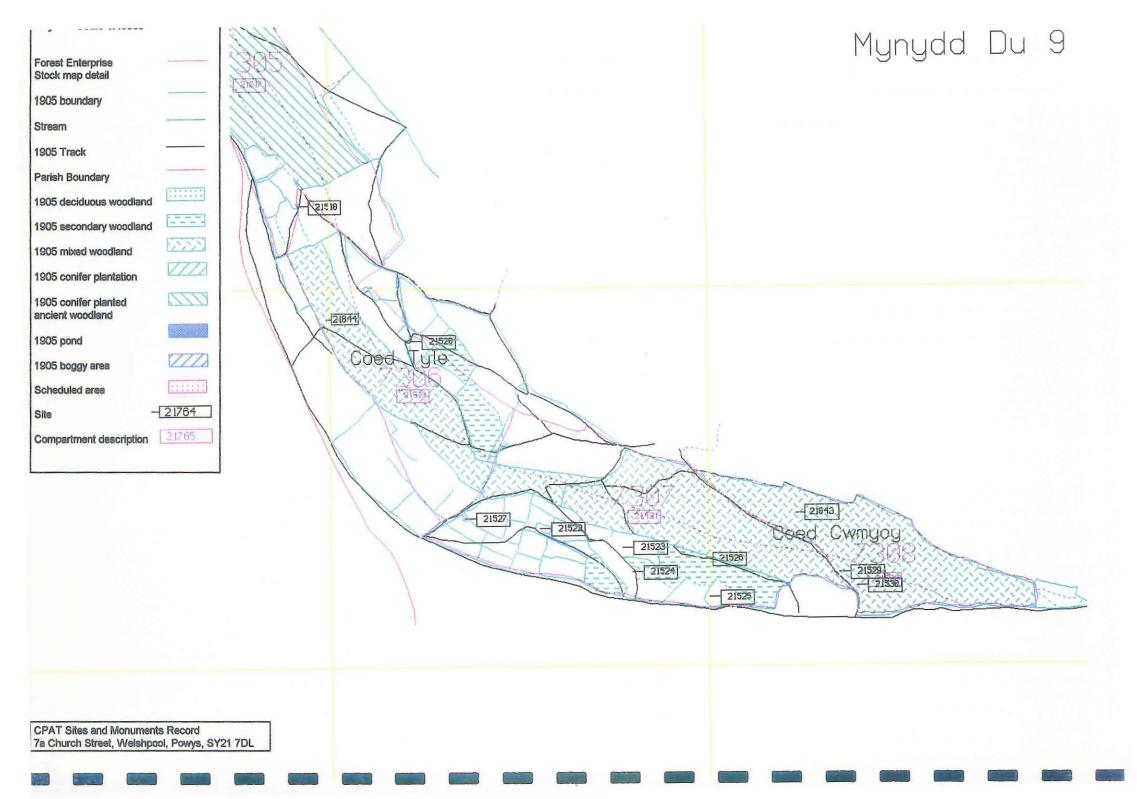


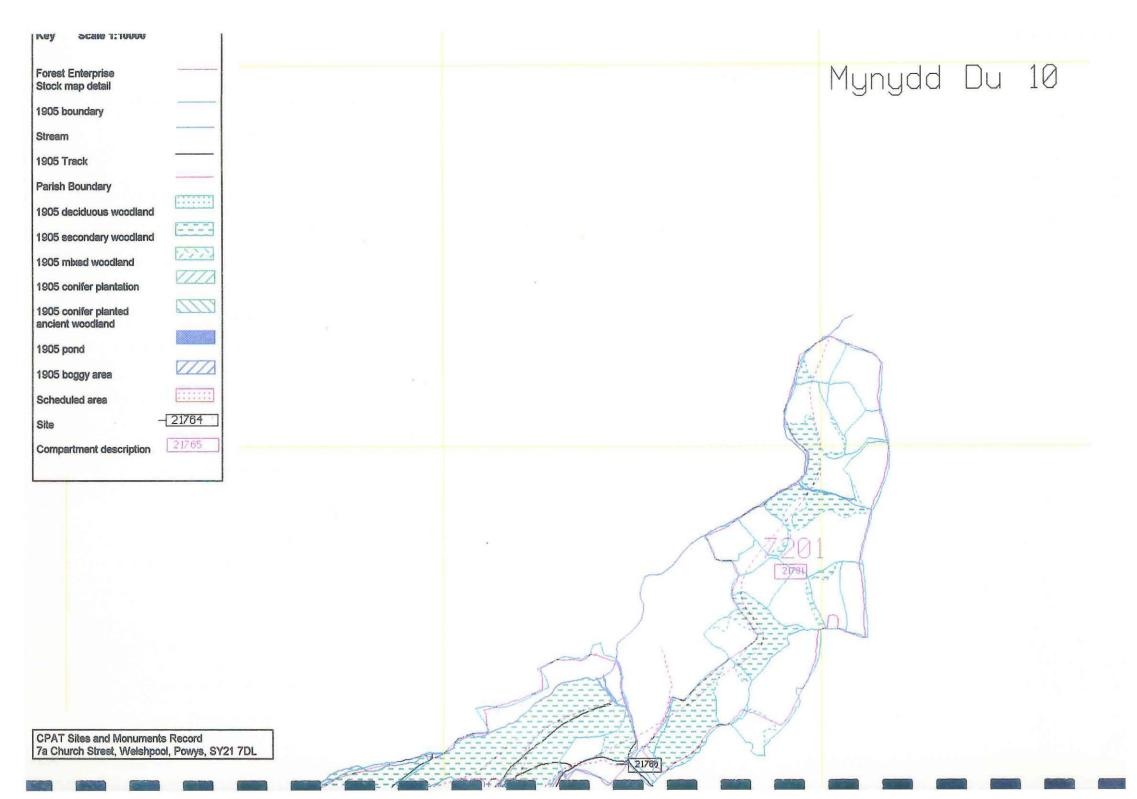


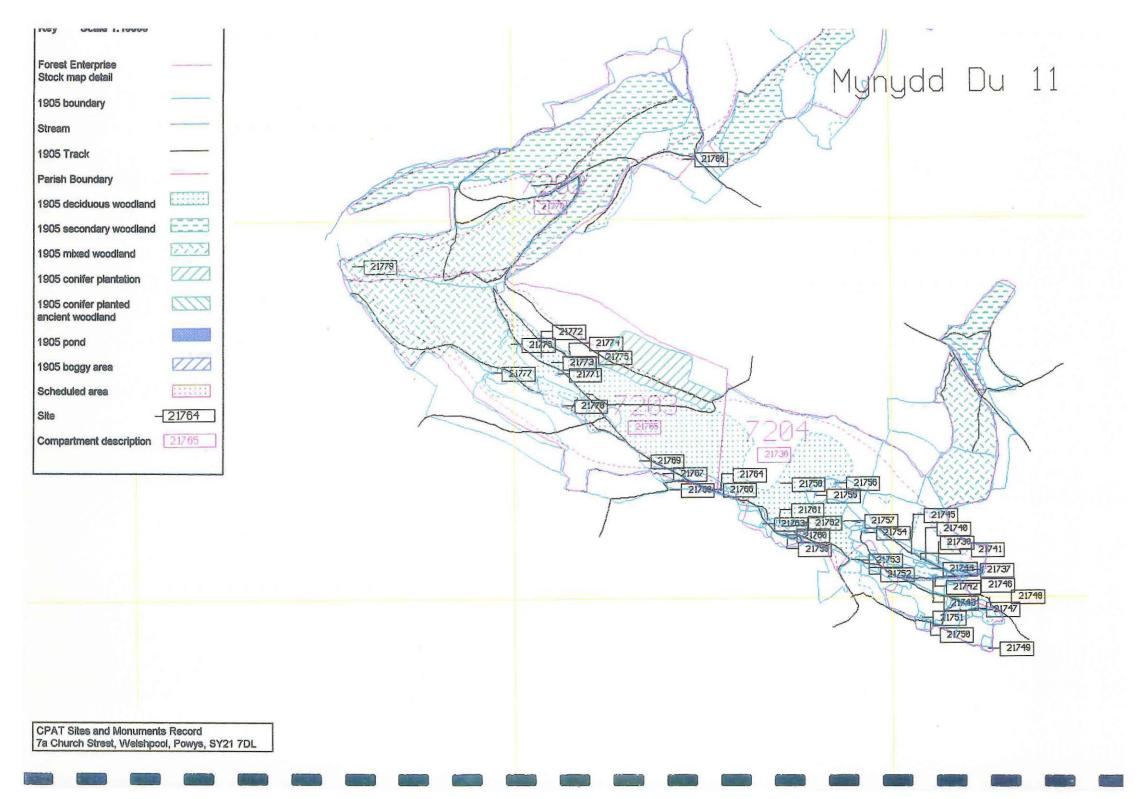












Clwyd-Powys Archaeological Trust				
PRN 21407 Mynydd Du compartment 7001 Compartment C Multiperiod	Compartment: 411/1/7001 NGR SO2552429287			
Area of open rough grazing. The northeast and southeast boundaries lie on a parish	boundary.			
Condition: Unknown Management: Management Category: Visited:				
PRN 21408 Chwarel y Fan Boundary Stone II Boundary marker Post medieval	Compartment: 411/1/7001 NGR SO2575229466			
Boundary marker shown on OS 1905 map. Lies on or close to FE legal boundary.				
Condition: Unknown Management: Management Category: Not evaluated Visited:				
PRN 21409 Chwarel y Fan Boundary Stone III Boundary marker Post medieval	Compartment: 411/1/7001 NGR SO2590829349			
Boundary stone marked on OS 1905 map. Lies on or close to FE legal boundary.				
Condition: Unknown Management: Management Category: Not evaluated Visited:				
PRN 21476 Chwarel y Fan Boundary Stone I Boundary marker Post medieval	Compartment: 411/1/7001 NGR SO2559029587			
Position of boundary marker.				
Condition: Unknown Management: Management Category: Not evaluated Visited:				
PRN 23184 Mynydd Du flint find I Find Prehistoric	Compartment: 411/1/7001 NGR SO2560028900			
Collection of flints made by Ken Palmer, Forest Enterprise. All are surface finds often from near footpaths. The flint is generally of poor quality with a high percentage of flakes (Burns, E 1995).				
Condition: Management: Management Category: E Visited:				

Mynydd Du

Forest Enterprise Archaeological Survey 1996

Mynydd Du

PRN 21410 Mynydd Du Compartment 7002 Compartment

Multiperiod

Compartment: 411/1/7002 NGR SO2513728942

The northeastern part of the compartment consisted of open rough grazing on steeply sloping ground, while the southwestern lies in the valley and is characterised by enclosed rough grazing with occasional trees.

Condition: Unknown Management: Management Category: Visited:

PRN 4183 Blaen y Cwm Find Roman ? Find

Compartment: 411/1/7002 NGR SO2535028900

Upper and lower (broken) stones of a rotary quern with grinding surfaces in contact when found in 1980 (CPAT archive, 1980). Stone coarse conglomerate See also PRN 1059

Condition: Management: Management Category: E Visited:

PRN 9556 Cwm Trethiw Sheepfold Structure Post medieval

Site of structure, probably a former building, shown on 1905 OS map.

Condition: Concrete base survives in picnic area. Management: Management Category: D Visited: 21/06/96

PRN 21411 Cwm Trethiw Structure I Structure Post medieval

Structure shown on OS 1905 map, but now presumed destroyed by FE road.

Condition: Destroyed Management: Management Category: D Visited:

PRN 21412 Cwm Trethiw Structure II Structure Post medieval

Compartment: 411/1/7002 NGR SO2498828911

Structure shown on OS 1905 map. Little evidence on ground, but it may correspond to a slight platform at the side of ride.

Condition: A slight platform may relate to its former position. Management: Management Category: D Visited:

Compartment: 411/1/7002 NGR SO2509028640

NGR SO2500628979

411/1/7002

Compartment:

Mynydd Du

411/1/7002

PRN 21413 Cwm Trethiw Structure III Structure Post medieval

Site of structure marked on OS 6"series.

Condition:

Only platform visible, but dense undergrowth may hide structural remains. Management: Area should be examined prior to felling.

Management Category: D Visited: 21/06/96

PRN	23056	Blaen-y-Cwm	village
Settlement		-	Modern

Compartment: 411/1/7002 NGR SO2480029100

Compartment:

NGR SO2508728889

Former village of Blaen-y-Cwm built to house the workers building the reservoir of Grwyne Fawr. The village and building works were served by a railway which joined the GWR at Abergavenny.

Condition:

Several house platforms survive. Management: Extent of settlement should be established before any detailed management plans are established. Management Category: C Visited: 20/06/96

PRN 23188 Mynydd Du flint find V Find

Prehistoric

Compartment: 411/1/7002 NGR SO2520028700

Collection of flints made by Ken Palmer, Forest Enterprise. All are surface finds often from near footpaths. The flint is generally of poor quality with a high percentage of flakes (Burns, E 1995).

Condition: Management: Management Category: E Visited:

PRN 21414 Mynydd Du compartment 7003 Compartment Multiperiod

Compartment: 411/1/7003 NGR SO2488428671

The northern part was unenclosed rough grazing on steeply sloping valley side, while the south was rough pasture enclosed in small fields (PRN 21840) associated with an unnamed structure.

Condition: Unknown Management: Management Category: Visited:

PRN 9499 Cwm yr Ham House Site House Post medieval

Structure marked on 1905 OS map. Elongated and aligned N-S.

Condition: Unknown Management: Management Category: Not evaluated Visited: 29/10/80

Compartment: 411/1/7003 NGR SO2527428310

PRN 9557 Nant y Gader Fawr Farm Farmstead ?

Partially grassed over wall and possible ruin found. Several banks between 12 and 18 inches deep (CPAT visit 1980)

Condition: Management: Management Category: C Visited:

PRN 21415 Grwyne Fawr House I Structure

Site of structure marked on 1905 OS map. Lies close to stream.

Condition: Unknown Management: Management Category: Not evaluated Visited:

PRN 21416 Cwn-yr-Hom Structure. Structure Post medieval

Site of structure, probably a house site shown on 1905 OS map.

Condition: Unknown Management: Management Category: Not evaluated Visited:

PRN 21417 Mynydd-Du compartment 7004 Multiperiod Compartment

Largely unenclosed rough pasture on steeply sloping valley side. The southeastern part was also rough pasture, enclosed in small irregular fields.

Condition: Unknown Management: Management Category: Visited:

PRN 23185 Mynydd Du flint find II Prehistoric Find

Collection of flints made by Ken Palmer, Forest Enterprise. All are surface finds often from near footpaths. The flint is generally of poor quality with a high percentage of flakes (Burns, E 1995).

Condition: Management: Management Category: E Visited:

Compartment: 411/1/7003 NGR SO2504828333

Compartment: 411/1/7004

NGR SO2467828592

NGR SO2415029160

Mynydd Du

411/1/7003

Compartment: 411/1/7004 NGR SO2450028000

Compartment: 411/1/7003

Post medieval

Post medieval

Compartment:

NGR SO2512628580

Compartment	Multiperiod	NGR	SO2396428673			
Unenclosed rough pasture on steeply sloping river valley.						
Condition: Unknown Management: Management Category: Visited:						
PRN 21419 Mynydd Du co Compartment	mpartment 7006 Multiperiod		Compartment: 411/1/7006 SO2378128465			
Former unenclosed rough pasture.	The southwestern boundary lies on the parish bou	indary.				
Condition: Unknown Management: Management Category: Visited:						
PRN 3208 Gader Fawr Fi	i nd Neolithic		Compartment: 411/1/7006 SO2324028510			
Reworked polished stone axe head museum. No further details.	l (probably group XXI)Found in Mynydd Du forest i	n 1963	(NMW). Now in Brecon			
Condition: Management: Management Category: E Visited:						
PRN 21420 Mynydd Du co Compartment	mpartment 7007 Multiperiod		Compartment: 411/1/7007 SO2435128231			
Former unenclosed rough pasture	lying on steeply sloping valley side.					
Condition: Unknown Management: Management Category: Visited:						
PRN 21305 Mynydd Du co Compartment	mpartment 7008 Multiperiod		Compartment: 411/1/7008 SO2437027067			
Former area of rough unenclosed r	rough pasture on steeply sloping valley side.					
Condition: Unknown Management:						

PRN

21418 Mynydd Du compartment 7005

Management Category:

Visited:

Compartment: 411/1/7005 NGR SO2396428673

PRN 21422 Mynydd Du compartment 7009 Compartment Multiperiod

Area of unenclosed rough pasture on steeply sloping valley side.

Condition: Unknown Management: Management Category: Visited:

PRN 21423 Mynydd Du compartment 7010 Compartment Multiperiod

Former area of unenclosed rough pasture on steeply sloping valley side.

Condition: Unknown Management: Management Category: Visited:

PRN 21424 Mynydd Du compartment 7011 Multiperiod Compartment

The northern part was former unenclosed rough pasture. The southern part was rough pasture enclosed in small irregular fields (part of PRN 21840). The outer limit of these irregular fields was the former boundary between enclosed and common land.

Condition: Unknown Management: Management Category: Visited:

PRN 9497 Nant y Bedd House Site House Post medieval

411/1/7011 Compartment: NGR SO2535627068

Site of former building marked on 1905 OS map. It is shown as unroofed. Probably a house or farmstead. Associated fields survive.

Condition. Stone walls survive to c.1m Management: Avoid use of heavy machinery. Remove trees that may damage integrity of site and do not restock. Management Category: C Visited: 21/06/96

PRN 21425 Nant y Bedd structure II Building Post medieval

Structure marked on 1905 OS map as unroofed. Probably a former house.

Condition: Survives as stone ruin. Walls up to 2m high. Management: Avoid use of heavy machinery. Remove any trees on site during harvesting. Do not restock. Management Category: C Visited:

30/07/96 - Report 191, CPAT Sites and Monuments Record 7a Church Street, Welshpool, Powys, SY21 7DL Tel: 01938 553670 Fax 01938 552179 Mynydd Du

Compartment: 411/1/7009 NGR SO2461527118

Compartment: 411/1/7010 NGR SO2498527597

Compartment: 411/1/7011

NGR SO2515627096

NGR SO2520427490

Compartment:

411/1/7011

PRN 21426 Mynydd Du compartment 7012 Compartment

Multiperiod

Compartment: 411/1/7012 NGR SO2541527570

Compartment lies on the southeast side of Grwyne Fawr and consisted of former enclosed rough and improved pasture with a number of trees enclosed in small and irregular fields (part of PRN 21840).

Condition: Unknown Management: Management Category: Visited:

PRN 9496 Cae Capel House Site House Post medieval

Compartment: 411/1/7012 NGR SO2556227472

House still standing in neglected state (CPAT visit 1980). Former site of house marked as unroofed on 1905 OS map.

Condition: Unknown Management: Management Category: C Visited: 29/10/80

PRN 21427 Grwyne Fawr Structure II Structure Post medieval

Compartment: 411/1/7012 NGR SO2535928008

Compartment: 411/1/7012

NGR SO2543227805

Site of small rectangular structure marked as unroofed on 1905 OS map. Probably a small stock pen or trough

Condition: Unknown Management: Management Category: Not evaluated Visited:

PRN 21428 Grwyne Fawr Structure III Structure Unknown

Structure marked as unroofed on 1905 OS map. It is unclear whether it represents a house or animal pens. May be associated with a sheep wash as it lies close to the stream.

Condition: Unknown Management: Management Category: Not evaluated Visited:

PRN 21429 Ty-Isaf House Structure Post medieval

Site of former house, shown as roofed on 1905 OS map.

Condition: Unknown Management: Management Category: Not evaluated Visited:

411/1/7012 Compartment: NGR SO2561227320

Clwyd-Powys Archaeological Trust						
PRN Structure	21430	Nant-y-Bedd S	tructure III Post medieval		Compartment: SO254862706 ⁻	
Small squa	re enclo	sure marked on	OS 1905 map. Unclear whether it marks former h	ouse	or simply a stock	pen.
Condition: Unknown Manageme Manageme Visited:	nt:	<i>gory:</i> Not evalua	ated			
PRN Structure	21431	Nant-y-Bedd S	tructure IV Post medieval		Compartment: SO2561526952	
Site of stru	cture on	1905 OS map.	Unclear whether it represents a house or stock per	1.		
Condition: Unknown Manageme Manageme Visited:	nt:	gory: C				
PRN House	21432	Nant-y-Bedd	Post medieval		Compartment: SO257162685	411/1/7012)
Site of hou	se. Still	roofed in 1905, a	and was still used until recently as a house.			
Condition: Damageo Manageme Maintain Manageme Visited: 21	<i>nt:</i> in safe o <i>nt Cate</i> g					
PRN Compartme		Mynydd Du co	mpartment 7013 Multiperiod		Compartment: SO254792653	411/1/7013 5
Compartment lies on southwestern side of stream. Consisted of enclosed rough and improved pasture in small irregular fields with occasional trees and stands of conifers (part of PRN 21840). A trackway leads through the compartment along the side of the stream.						
Condition: Unknown Manageme Manageme Visited:	nt:	gory:				

PRN 9320 Ty Hen House Site House Post medieval

Forest Enterprise Archaeological Survey 1996

Compartment: 411/1/7013 NGR SO2548126155

Mynydd Du

Former site of house. Shown as unroofed on 1905 OS map. Not located in 1980.

Condition: Unknown Management: Management Category: Not evaluated Visited: 29/10/80

PRN 9498 Cwm Ddaunant House Site House Post medieval

Structure shown on 1905 OS map. Unclear whether it is a house or stock pen.

Condition: Unknown Management: Management Category: Not evaluated Visited: 29/10/80

PRN 21447 Cwm Dduanant Structure III Structure Unknown

Structure shown on tithe map

Condition: Management: Management Category: Not evaluated Visited:

PRN 21435 Mynydd Du compartment 7014 Compartment Multiperiod

Former area of rough pasture enclosed in small and irregular fields (part of PRN 21840), apart from the northwestern part which was unenclosed. Occasional trees are also shown. The former boundary between common and enclosed land forms the southern part of the western boundary of the compartment.

Condition: Unknown Management: Management Category: Visited:

PRN 21434 Cwm Ddaunant Structure I Structure Post medieval

A small enclosure in the corner of a field. Probably a former stock pen.

Condition: Unknown Management: Management Category: Not evaluated Visited:

PRN 21436 Nant-y-Bedd Structure V Structure Post medieval

Site of structure shown on 1905 OS map.

Condition: Position of site indicated by a platform, but no structural remains. Management: Management Category: D Visited: Mynydd Du

Compartment: 411/1/7013 NGR SO2538926367

Compartment: 411/1/7013 NGR SO2545926314

Compartment: 411/1/7014

NGR SO2529426617

Compartment: 411/1/7014 NGR SO2532526473

Compartment: 411/1/7014 NGR SO2538426925

PRN 21437 Mynydd Du compartment 7015 Compartment Multiperiod	Compartment: 411/1/7015 NGR SO2510126648
Former area of unenclosed rough pasture.	
Condition: Unknown Management: Management Category: Visited:	
PRN 21438 Nant-y-Bedd Structure VI Structure Post medieval	Compartment: 411/1/7015 NGR SO2506826921
Remains of structure shown on 1905 OS map. Lies in former unenclosed rough pasture	
Condition: Remains of the walls survive up to c1m high. Management: Avoid use of heavy machinery. Remove any trees which threaten stability of site and do not restock. Management Category: C Visited:	
PRN 21439 Mynydd Du compartment 7017 Compartment Multiperiod Former area of unenclosed rough pasture on steeply sloping side of valley.	Compartment: 411/1/7017 NGR SO2458525991
Condition: Unknown Management: Management Category: Visited:	
PRN 23190 Mynydd Du flint find VII Find Prehistoric	Compartment: 411/1/7017 NGR SO2450026300
Collection of flints made by Ken Palmer, Forest Enterprise. All are surface finds oft generally of poor quality with a high percentage of flakes (Burns, E 1995).	en from near footpaths. The flint is
Condition: Management: Management Category: E Visited:	
PRN 21441 Mynydd Du compartment 7018 Compartment Multiperiod	Compartment: 411/1/7018 NGR SO2502925746
Former area of rough unenclosed pasture. Crossed by two trackways.	
Condition: Unknown Management: Management Category: Visited:	

Mynydd Du

Mynydd Du

PRN 21442 Mynydd Du compartment 7019 Compartment

Multiperiod

Compartment: 411/1/7019 NGR SO2531825811

Area of enclosed rough and improved pasture. Fields are small and irregular, part of 21840. Most of the southwestern boundary lies on the former boundary between common and enclosed land.

Condition: Unknown Management: Management Category: Visited:

PRN 21443 Mynydd Du compartment 7020 Multiperiod Compartment

Compartment: 411/1/7020 NGR SO2557426043

411/1/7020

Former area of rough and improved pasture enclosed in small and irregular fields (part of PRN 21840). A possible leat runs down the hill towards Pen-twyn (PRN 9337).

Condition: Unknown Management: Management Category: Visited:

PRN 9337 Pen-twyn House Site House Post medieval

Site of house shown on OS 1905 map as unroofed. Not located in 1980.

Condition: Unknown Management: Management Category: Not evaluated Visited: 29/10/80

PRN 21444 Mynydd Du compartment 7021 Compartment Multiperiod

411/1/7021 Compartment: NGR SO2570725692

Compartment: NGR SO2571126056

Area of improved pasture enclosed in small irregular fields, part of PRN 21840.

Condition: Unknown Management: Management Category: Visited:

PRN 9321 Ty Hir House Site House

Post medieval

Compartment: 411/1/7021 NGR SO2584025875

House standing in ruined state (CPAT site visit 1980). House shown on 1905 OS map. Since renovated.

Condition: Occupied and used by Scouts. Management: Management Category: C Visited: 21/06/96

Forest Enterprise Archaeological Survey 1996 Clwyd-Powys Archaeological Trust	Mynydd Du
PRN 21445 Ty Hir Structure I Structure Post medieval	Compartment: 411/1/7021 NGR SO2585926008
Structure shown on Tithe map.	
Condition: Unknown Management: Management Category: Not evaluated Visited:	
PRN 21446 Ty Hir Structure II Structure Post medieval	Compartment: 411/1/7021 NGR SO2586725967
Structure shown on tithe map.	
Condition: Unknown Management: Management Category: Not evaluated Visited:	
PRN 21448 Ffawydden Structure Structure Post medieval	Compartment: 411/1/7021 NGR SO2559025742
Structure shown on 1841 tithe map.	
Condition: Unknown Management: Management Category: Not evaluated Visited:	
PRN 21449 Ty issha Structure Post medieval	Compartment: 411/1/7021 NGR SO2596825604
Structure shown and named on tithe map.	
Condition: Unknown Management: Management Category: Not evaluated Visited:	

PRN 23191 Mynydd Du flint find VIII Find Prehistoric Compartment: 411/1/7021 NGR SO2580026000

Collection of flints made by Ken Palmer, Forest Enterprise. All are surface finds often from near footpaths. The flint is generally of poor quality with a high percentage of flakes (Burns, E 1995).

Condition: Management: Management Category: E Visited:

Clwyd-Powys Archaeological Trust	
PRN 21450 Mynydd Du compartment 7022 Compartment Multiperiod	Compartment: 411/1/7022 NGR SO2631625249
Area of former rough and improved grazing enclosed in small and irregular fields, run across the compartment.	part of PRN 21840. Trackways also
Condition: Unknown Management: Management Category: Visited:	
PRN 9319 Pen Wyrlod House Site House Post medieval	Compartment: 411/1/7022 NGR SO2636525138
House shown as unroofed on 1905 OS map.	
Condition: Unknown Management: Management Category: Not evaluated Visited:	
PRN 21451 Ty issha Structure I Structure Post medieval	Compartment: 411/1/7022 NGR SO2613025463
Structure shown as unroofed on OS 1905 map.	
Condition: Unknown Management: Management Category: Not evaluated Visited:	
PRN 21452 Ty issha Structure II Structure Post medieval	Compartment: 411/1/7022 NGR SO2643225338
Structure shown on OS 1905 map.	
Condition: Unknown Management: Management Category: Not evaluated Visited:	
PRN 21453 Pont Cadwgan Structure I Structure Post medieval	Compartment: 411/1/7022 NGR SO2667625117
Structure shown on 1905 OS map	
Condition: Unknown Management: Management Category: Not evaluated Visited:	

Forest Enterprise Archaeological Survey 1996

Forest Enterprise Archaeological Survey 19	96
Clwyd-Powys Archaeological Trust	

PRN 21454 Pont Cadwgan Structure II Structure Unknown

Structure shown on 1905 OS map.

Condition: Unknown Management: Management Category: Not evaluated Visited:

PRN 21455 Cwrly Bwby Structure Post medieval

Structure shown on 1905 OS map and named as Cwrly Bwby on 1841 tithe map.

Condition: Unknown Management: Management Category: Not evaluated Visited:

PRN 21456 Pen wyrlod Structure I Post medieval Structure

Structure shown on 1905 OS map

Condition: Unknown Management: Management Category: Not evaluated Visited:

PRN 21457 Mynydd Du compartment 7023 Multiperiod Compartment

The southwestern part of the compartment was unenclosed rough pasture. The former boundary between enclosed and common land runs from SE to NW across the compartment, to the northeast of which the land was a mixture of rough and improved pasture enclosed in small irregular fields, part of PRN 21840.

Condition: Unknown Management: Management Category: Visited:

PRN 21458 Cwm Nandy Structure I 411/1/7023 Compartment: Structure Post medieval NGR SO2599525166

Small structure marked on OS 1905 map. Probably too small to be a house site. Could be a stock pen or trough. Lies on boundary between common and enclosed land.

Condition: Unknown Management: Management Category: Not evaluated Visited:

Compartment: 411/1/7022 NGR SO2664525049

Compartment: 411/1/7022 NGR SO2648924945

Compartment: 411/1/7022 NGR SO2601725379

Compartment:

NGR SO2613425075

411/1/7023

PRN 21459 Cwm Nandy Structure II Structure

Site of structure shown on 1905 OS map.

Condition: Little to show location of site apart from possible platform. Management: Management Category: D Visited: 21/06/96

PRN 21477 Pen wyrlod Structure II Structure Post medieval

Structure shown on tithe map.

Condition: Unknown Management: Management Category: Not evaluated Visited:

PRN Multiperiod Compartment

Former area of rough unenclosed pasture, with occasional trees.

Condition: Unknown

PRN 21461 Mynydd Du compartment 7025 Multiperiod Compartment

Former area of unenclosed rough pasture on steeply sloping side of valley with occasional isolated trees.

Condition: Unknown Management: Management Category: Visited:

PRN 23339 Mynydd Du flints Find scatter Prehistoric

Flints from Dunn collection.

Condition: Management: Management Category: E Visited:

Compartment: 411/1/7023 NGR SO2586825356

Compartment: 411/1/7024 NGR SO2584324959

Compartment:

NGR SO2559524823

411/1/7025

411/1/7025 Compartment: NGR SO2590024600

Mynydd Du

Compartment: 411/1/7023 NGR SO2643424870

Post medieval

21460 Mynydd Du compartment 7024

Management: Management Category: Visited:

Mynydd Du

PRN 21440 Mynydd Du compartment 7026 Compartment

Multiperiod

Compartment: 411/1/7026 NGR SO2448225867

The compartment runs along the western edge of the forest on former unenclosed rough grazing. The legal western boundary follows the parish boundary.

Condition: Unknown Management: Management Category: Visited:

PRN 4482 Nant yr Ychen Finds Neolithic ? Find

Compartment: 411/1/7026 NGR SO2470025400

Flint finds of 2 flakes and 1 nodule found SE of Pen-y-gader fawr at about SO 247254 (Jones, P M, 1977).

Condition: Management: Management Category: E Visited:

PRN 5103 Nant yr Ychen Cairn Round barrow ? Bronze Age

Cairn (OS, 1916; OS, 1977). Lies on or close to FE boundary.

Condition: Unknown Management: Establish exact location in relation to FE boundary. Management Category: B Visited:

PRN 5104 Pen Twyn Mawr Cairn Round barrow ? Bronze Age

Cairn (OS, 1916; OS, 1977).

Condition: Management: Establish exact location in relation to FE boundary. Management Category: B Visited:

5720 Disgwilfa Cairn II PRN Round barrow ? Bronze Age

Cairn some 10m dia with a deep hollow in its centre (Jones, P M, 1979). Lies on or close to FE legal boundary.

Condition: Management: Establish precise location in relation to FE boundary. Management Category: B Visited:

411/1/7026 Compartment: NGR SO2476025470

Compartment: 411/1/7026 NGR SO2412026720

Compartment: 411/1/7026 NGR SO2550024700

Forest Enterprise Archaeological Survey 1996 Clwyd-Powys Archaeological Trust	Mynydd Du
PRN 21462 Cwm Ddaunant boundary Stones Boundary marker Post medieval	Compartment: 411/1/7026 NGR SO2421626424
Three boundary stones marked on OS 1905 map on parish boundary. Lie on or close	se to FE legal boundary.
Condition: Unknown Management: Management Category: Not evaluated Visited:	
PRN22237Pen Gwyllt Meirch StonesBoundary stonePost medieval ?	Compartment: 411/1/7026 NGR SO2532824818
Lies on or close to FE legal boundary.	
Condition: Unknown Management: Management Category: Not evaluated Visited:	
PRN 22238 Nant Y Gwartheg Stones Quarry Post medieval ?	Compartment: 411/1/7026 NGR SO2583924217
Former quarry	
Condition: Management: Management Category: Not evaluated Visited:	
PRN 23192 Mynydd Du flint find IX Find Prehistoric	Compartment: 411/1/7026 NGR SO2430025800
Collection of flints made by Ken Palmer, Forest Enterprise. All are surface finds ofte generally of poor quality with a high percentage of flakes (Burns, E 1995).	en from near footpaths. The flint is
Condition: Management: Management Category: E Visited:	

PRN 21463 Mynydd Du compartment 7027 Compartment Multiperiod Compartment: 411/1/7027 NGR SO2613523912

Area of former rough grazing. The legal boundary lies on the parish boundary around the southern and western sides.

Condition: Unknown Management: Management Category: Visited:

Forest Enterprise Archaeological Survey 1996	
Clwyd-Powys Archaeological Trust	

ennya i ennye nienaesiegiean maet			
PRN 3221 Disgwylfa Cairn I Round barrow Bronze Age	Compartment: 411/1/7027 NGR SO2597023440		
Remains of round cairn some 10.8m N-S by 11.5m E-W and 0.9m high. Centre mu superimposed on rim in SW corner.	utilated. Modern cairn		
Condition: Management: Avoid use of heavy machinery. Maintain buffer zone around site. Do not restock. Management Category: B Visited: 21/06/96			
PRN 5370 Disgwylfa Dyke Linear earthwork ? Dark Age ?	Compartment: 411/1/7027 NGR SO2595023750		
Apparent double bank (each some 1.2m high) 10m wide, running across neck of rid dyke or C19th estate boundary (CPAT site visit, 1980), though may be an elaborate			
Lies on edge (possibly outside) FE legal boundary.			
Condition: Management: Establish exact location in relation to FE boundary and, if possible, establish age and precise nature of site. Management Category: B Visited: 21/06/96			
PRN 5721 Disgwylfa Cairn III Cairn Bronze Age	Compartment: 411/1/7027 NGR SO2590124033		
A low stone built cairn lying on or close to FE legal boundary. Described as pile of s	tone and turf by OS 1905 map.		
Condition: In danger of erosion by walkers, 4-wheel drive vehicles etc. Modern walkers cairn mound. Management:	constructed just off centre of		
Establish precise location in relation to FE boundary. Management Category: C* Visited:			
PRN 22239 Nant Y Ffin Stones Boundary stone Post medieval ?	Compartment: 411/1/7027 NGR SO2601623809		
Three boundary stones: 1:Macnamara 1824; 2:Crickhowell M; 3: Bailey B 1847. The boundary.	ey lie close to or on the FE legal		
Condition: All intact with inscriptions partly legible. Management: Establish exact location in relation to FE boundary. Management Category: D			

Visited: 21/06/96

PRN 22240 Disgwylfa Stones Boundary stone Post

Post medieval ?

Compartment: 411/1/7027 NGR SO2599623539

Series of 3 boundary stones shown on OS 1905 map lying on or close to the FE legal boundary.

Condition: Intact Management: Establish exact location in relation to FE boundary. Management Category: D Visited: 21/06/96	
PRN 21472 Mynydd Du compartment 7028 Compartment Multiperiod	Compartment: 411/1/7028 NGR SO2679023658
Unenclosed and rough pasture to the west. Mixture of improved and rough pasture of fields to the east, part of PRN 21840. Parish boundary runs along the boundary to the	
Condition: Unknown Management: Management Category: Visited:	
PRN 9330 Ffordd Las Fawr House Site I House Post medieval	Compartment: 411/1/7028 NGR SO2680023900
House site on stream bank (CPAT visit 1980).	
Condition: Management: Management Category: C Visited: 12/01/80	
PRN21059Ffordd Las Fawr houseHousePost medieval	Compartment: 411/1/7028 NGR SO2676023830
A longhouse derivative, built in the 17th century, but now derelict. It is two stories h	igh and has an ornate doorhead.
Condition: Not visited. Management: The present condition must be identified before management advice can be given Management Category: C Visited:	
PRN 21473 Ffordd-las-fawr structure I Structure Post medieval	Compartment: 411/1/7028 NGR SO2660823537
Small structure on the boundary between enclosed and common land shown on 19 be house so likely to be stock pen or trough.	05 OS map. Appears too small to
Condition:	

Unknown Management: Management Category: Not evaluated Visited:

PRN 21474 Ffordd-las-fawr structure II

Structure Po

Post medieval

Compartment: 411/1/7028 NGR SO2669723494

Small structure lying on the boundary between enclosed and common land shown on OS 1905 map. Appears to be too small to be house, so it is likely to be a stock pen or trough.

Condition: Unknown Management: Management Category: Not evaluated Visited:

PRN 21475 Disgwylfa Boundary stone Boundary marker Post medieval

Compartment: 411/1/7028 NGR SO2619523207

Boundary marker, c 0.5m high lying on or close to FE legal boundary. Marked DINAS

Condition: Inscription still partly legible. Management: Avoid damage during fencing. Management Category: C Visited: 21/06/96

PRN 21508 Ffordd-las-fawr leat Leat Post medieval

Leat supplying water to Ffordd-las-fawr house

Condition: Intact and currently in clear fell area. Management: Maintain in present condition. Management Category: C Visited: 10/04/96

PRN 21509 Ffordd-las-fawr holloway Road Medieval

Embanked holloway leading from Ffordd-las-fawr. Traces of former metalling. Lined by small leaved lime.

Condition:

Intact, but clear fell of surrounding stock has caused some lime trees to be blown over, also damaging the earthwork. *Management:*

Remove windblown trees from trackway. Avoid use of heavy machinery on or across track. Management Category: C*

Visited: 21/06/96

PRN 22241 Disgwylfa boundary stones Boundary stone Post medieval ? Compartment: 411/1/7028 NGR SO2604423144

Series of 4 boundary stones marked on OS 1905 map, but only 3 located lying on or close to the FE legal boundary. 1:D.of B. C.M; 2:Only date, 1825 legible; 3: Crickhowell M

Condition: All three are intact but only part legible. 1 is lying down. Management: Establish exact location in relation to FE boundary. Management Category: D Visited: 21/06/96 30/07/96 - Report 191, CPAT Sites and Monuments Record 7a Church Street, Welshpool, Powys, SY21 7DL Tel: 01938 553670 Fax 01938 552179 Compartment: 411/1/7028 NGR SO2680523567

Compartment:

NGR SO2686123618

411/1/7028

PRN 21464 Mynydd Du compartment 7029 Compartment

Multiperiod

Compartment: 411/1/7029 NGR SO2650524255

Largely unenclosed rough grazing apart from the east which was a mixture of rough and improved pasture enclosed in small and irregular fields, part of PRN 21840.

Condition: Unknown Management: Management Category: Visited:

PRN 21465 Mynydd Du compartment 7030 Compartment Multiperiod

Compartment: 411/1/7030 NGR SO2669024556

Largely unenclosed rough grazing apart from the southern part which was a mixture of rough and improved pasture enclosed in small and irregular fields

Condition: Unknown Management: Management Category: Visited:

PRN 21466 Mynydd Du compartment 7031 Compartment Multiperiod

Compartment: 411/1/7031 NGR SO2682624792

Small irregular fields of rough and improved pasture, part of PRN 21840. Patchy deciduous woodland in the north close to the stream.

Condition: Unknown Management: Management Category: Visited:

PRN 3222 Ffordlas Fawr Road Road Medieval ?

Compartment: 411/1/7031 NGR SO2694924751

Part of the line of the former road from Cardiff to Hay, Ludlow and Hereford (Thomas 1904). Note name Ffordd-lasfawr (Big green road) at SO26752381 which lies on the line of this road (OS, 1975 citing OS, 1964).

Condition: Management: Management Category: D Visited:

PRN 21058 Llwyn-celyn House House Post medieval

Compartment: 411/1/7031 NGR SO2685524571

A regional house with a chimney backing on the entry and an outside cross passage. Dated 1688.

Condition: Survives in ruins up to 2m high. Management: Remove any coniferous trees on site during harvesting. Do not restock. Management Category: C Visited: 29/05/96

PRN 21467 Mynydd Du compartment 7032 Compartment

compartment lies in the stream valley.

Condition: Unknown Management: Multiperiod

A mixture of improved and rough grazing enclosed in small and irregular fields, with trees, part of PRN 21840. The

Compartment: 411/1/7032

NGR SO2706024521

Mynydd Du

PRN 21469 Ffordd-las-isaf House Post medieval

House shown on OS 1905 map. Lies on or close to FE boundary

Condition: Unknown Management: Management Category: Not evaluated Visited:

PRN 21488 Mynydd Du compartment 7101 Compartment Multiperiod

Former rough pasture, improved pasture and deciduous woodland enclosed in small and irregular fields on eastern side of stream (part of PRN 21840).

Condition: Unknown Management: Management Category: Visited:

PRN 21489 Cefn-coed Euas structure
Structure Post medieval

Small structure close to FE legal boundary shown on 1905 OS map. More likely to be a stock pen or trough than a house.

Condition: Unknown Management: Management Category: Not evaluated Visited:

PRN 21490 Cefn-coed Farmstead Post medieval

Ruined farmstead

Condition: Survives as a substantial ruin. Management: Avoid use of heavy machinery. Remove any trees which threaten stability of site. Do not restock. Management Category: C Visited: 21/06/96

PRN 21491 Mynydd Du compartment 7102 Compartment Multiperiod Compartment: 411/1/7102 NGR SO2591226412

Mixture of rough and improved pasture with deciduous woodland close to stream enclosed in small and irregular fields (part of PRN 21840).

Condition: Unknown Management: Management Category: Visited:

30/07/96 - Report 191, CPAT Sites and Monuments Record 7a Church Street, Welshpool, Powys, SY21 7DL Tel: 01938 553670 Fax 01938 552179 Compartment: 411/1/7033 NGR SO2747724252

Compartment: 411/1/7101 NGR SO2572627612

Compartment: 411/1/7101 NGR SO2584326967

NGR SO2576827224

Compartment:

Mynydd Du

411/1/7101

PRN 21492 Ffawydd struc Structure	ture Post medieval	Compartment: 411/1/7102 NGR SO2597326639	
Small structure marked on OS 190)5 map. Likely to be a stock pen as it lies at the he	ead of a double walled trackway.	
Condition: Unknown Management: Management Category: Not evalu Visited:	ated		
PRN 21493 Ffawydd Farm Farmstead	nstead Post medieval	Compartment: 411/1/7102 NGR SO2612326370	
Former farmstead marked on 1905	5 OS map.		
Condition: Site has recently been severely of Management: Do not remove any more materia Management Category: C* Visited: 21/06/96	lamaged by removal of stone. al from site. Leave any loose material in situ.		
PRN 21494 Ty Hen Mill Mill	Post medieval	Compartment: 411/1/7102 NGR SO2588526089	
Site of former mill, alongside mill r	ace.		
Condition: Site survives as ruins. Walls up f Management: Avoid use of heavy machinery. R recommendations in report 1996 Management Category: B Visited: 21/06/96	Remove any trees which threaten stability of site. I	Do not restock. See detailed	
<i>PRN</i> 21495 Mynydd Du co Compartment	mpartment 7104 Multiperiod	Compartment: 411/1/7104 NGR SO2682926089	
Former improved pasture with some rough pasture and deciduous woodland enclosed in small and irregular fields, part of PRN 21840.			
Condition: Unknown Management: Management Category: Visited:			
PRN 21496 Ffawyddog-fae Farmstead	ch Farmstead Post medieval	Compartment: 411/1/7104 NGR SO2670626183	
Former farmstead marked on 1905	5 OS map.		
Condition: Unknown Management: Management Category: Not evalua Visited:	ated		

ennya z ennye za	onacciogical mac	
<i>PRN</i> 21497 House	Picau Post medieval	Compartment: 411/1/7104 NGR SO2701326207
Former site of hou	ise marked on 1905 OS map.	
Condition: Survives as ruin. Management: Avoid use of hea Management Cate Visited: 21/06/96	avy machinery. Remove any trees which threaten stability of site. D	o not restock.
PRN 21498 House	Picau Structure Post medieval	Compartment: 411/1/7104 NGR SO2687626145
Site of structure m	arked on 1905 OS map. It is marked as unroofed, but was re-occu	pied in living memory.
Condition: Survives as a low Management: Avoid use of hea Management Cate Visited: 21/06/96	avy machinery. Remove any trees which threaten stability of site. D	o not restock.
PRN 21499 House	Pen-y-cae house Post medieval	Compartment: 411/1/7104 NGR SO2661325974
Site of house mark	ked on 1905 OS map.	
Management:	d used by Portway School, Bristol.	
PRN 21500 Compartment	Mynydd Du compartment 7105 Multiperiod	Compartment: 411/1/7105 NGR SO2657625638
Former area of im	proved pasture and deciduous woodland enclosed in small irregula	ar fields, part of PRN 21480.
Condition: Unknown Management: Management Cate Visited:	ogory:	
PRN 21501 House	Pen-y-cae Post medieval	Compartment: 411/1/7105 NGR SO2651025838
Structure marked	on 1905 OS map, but unnamed. Named on tithe map.	
Condition: Survives as low Management: Avoid use of hea Management Cate Visited: 21/06/96	wy machinery. Remove any trees which threaten stability of site. D	o not restock.

PRN 21502 Neuadd Compartment: Farmstead Post medieval NGR SO2657425587 Site of farmstead shown on 1905 OS map. Condition: Unknown Management: Management Category: C Visited: PRN 21503 Mynydd Du compartment 7106 Compartment Multiperiod NGR SO2689625195 Formerly improved pasture and deciduous woodland enclosed in small irregular fields, part of PRN 21840. Condition: Unknown Management: Management Category: Visited: 21504 Cadwgan Compartment: 411/1/7106 PRN Unknown NGR SO2710325147 Farmstead Site of farmstead shown on 1905 OS map Condition: Still occupied Management: Management Category: Not evaluated Visited: PRN 21505 Cadwgan Structure I 411/1/7106 Compartment: House Post medieval NGR SO2725125277 Structures marked on 1905 OS map, but not named. Condition: Unknown Management: Management Category: Not evaluated Visited:

Largely former deciduous woodland with some improved pasture. Enclosed in small irregular fields, part of PRN 21840. Northeastern and southeastern boundaries lie on the former boundary between common and enclosed land.

Condition: Unknown Management: Management Category: Visited:

PRN

Forest Enterprise Archaeological Survey 1996 Clwyd-Powys Archaeological Trust

21506 Mynydd Du compartment 7108 Multiperiod Compartment

Compartment: 411/1/7108 NGR SO2723225553

Mynydd Du

411/1/7105

Compartment: 411/1/7106

Mynydd Du

PRN 21507 Cadwgan Structure II Structure Post medieval

Compartment: 411/1/7108 NGR SO2747425463

Small structure shown on 1905 OS map. Appears too small to be a house, so likely to be a stock pen or trough.

Condition: Unknown Management: Management Category: Not evaluated Visited:

PRN 21478 Mynydd Du compartment 7109 Compartment Multiperiod Compartment: 411/1/7109 NGR SO2558828229

Rough pasture and deciduous woodland enclosed in small and irregular fields (Part of PRN 21840), with improved pasture closer to the stream. The parish boundary runs along the stream on the northern boundary of the compartment and the boundary of former enclosed and common land lies on the eastern FE legal boundary.

Condition: Unknown Management: Management Category: Visited:

PRN 21479 Upper House Structure I Structure Post medieval

Small rectangular structure shown as unroofed on 1905 OS map.

Condition: Unknown Management: Management Category: Not evaluated Visited:

PRN 21480 Upper House House Post medieval

House shown on 1905 OS map.

Condition: Unknown Management: Management Category: Not evaluated Visited:

PRN 21481 Upper House Structure II Structure Post medieval

Small structure shown on OS 1905 map. Appears too small to be a house so is more likely to be a stock pen or trough.

Condition: Unknown Management: Management Category: Not evaluated Visited: Compartment: 411/1/7109 NGR SO2536528616

Compartment: 411/1/7109 NGR SO2521728549

Compartment: 411/1/7109 NGR SO2548228411

PRN House Post medieval

House shown on 1905 OS map.

Condition: Still lived in and not owned by FE Management: Management Category: Not evaluated Visited: 21/06/96

PRN 21483 Upper House Structure II Structure Post medieval

Small structure shown on OS 1905 map on boundary between common and enclosed land, which now lies on or close to FE legal boundary. Appears to be too small to be a house, so is probably a stock pen or trough.

Condition: Unknown Management: Management Category: D Visited:

PRN 21484 Cefn-coed Euas Agricultural building Post medieval Agricultural building

Large animal shed which formed part of substantial farm, now abandoned.

Condition:

Survives as substantial ruin, with gables surviving to c. 2.5m high. Management:

Avoid use of heavy machinery. Remove any trees which threaten stability of site. Do not restock. Management Category: C Visited: 21/06/96

PRN 21485 Cefn-coed Euas House House Post medieval

Former farmhouse.

Condition:

Survives as a substantial ruin. Walls up to 2m high. Management: Avoid use of heavy machinery. Remove any trees which threaten stability of site. Do not restock. Management Category: C Visited: 21/06/96

PRN 21486 Cefn-coed Euas Barn Post medieval Barn

Large barn.

Condition: Survives as substantial ruin. Walls up to 3m high. Management: Avoid use of heavy machinery. Remove any trees which threaten stability of site. Do not restock. Management Category: C Visited: 21/06/96

Mynydd Du

Compartment: 411/1/7109 NGR SO2533928322

Compartment: 411/1/7109 NGR SO2564528555

Compartment: 411/1/7109 NGR SO2558427923

Compartment: 411/1/7109 NGR SO2558727903

Compartment: 411/1/7109 NGR SO2562427889

21482 Blaen-y-cwm

21487 Cefn-coed Euas

PRN

Farmstead

Condition:

PRN

Find

Management:

NGR SO2560827913 Post medieval Abandoned farmstead comprising animal shed (PRN 21484), house (PRN 21485) and barn (PRN 21486). Approached by walled trackway, and site includes a pollarded ash. Site is abandoned but survives as ruins. Avoid use of heavy machinery. Remove any trees which threaten stability of site. Do not restock. Management Category: C Visited: 21/06/96 Compartment: 23186 Mynydd Du flint find III 411/1/7109 NGR SO2560028400 Prehistoric Collection of flints made by Ken Palmer, Forest Enterprise. All are surface finds often from near footpaths. The flint is generally of poor quality with a high percentage of flakes (Burns, E 1995).

PRN 23187 Mynydd Du flint find IV Find

411/1/7109 Compartment: NGR SO2550028000

Collection of flints made by Ken Palmer, Forest Enterprise. All are surface finds often from near footpaths. The flint is generally of poor quality with a high percentage of flakes (Burns, E 1995).

Condition: Management: Management Category: E Visited:

PRN 21781 Mynydd Du compartment 7201 Compartment Multiperiod

Compartment: 411/1/7201 NGR SO2595917670

Mixture of deciduous woodland, improved and rough pasture enclosed in small and irregular fields.

Condition: Unknown Management: Management Category: Visited:

PRN 21778 Mynydd Du compartment 7202 Compartment Multiperiod

Compartment: 411/1/7202 NGR SO2511117104

Area of largely mixed woodland, which is probably replanted deciduous woodland. Some improved pasture enclosed in small and irregular fields on the western and northeastern sides.

Condition: Unknown Management: Management Category: Visited:

Compartment:

Mynydd Du

411/1/7109

Prehistoric

Condition: Management: Management Category: E Visited:

Mynydd Du

PRN 21779 Graig Quarry III Quarry Post

Post medieval

Compartment: 411/1/7202 NGR SO2457716884

Site of quarry marked on 1905 OS map. Probably not associated with Graig settlement (PRN 21739)

Condition: Unknown Management: Management Category: Not evaluated Visited:

PRN 21780 Cwm Gwenffrwd Structure II

Structure Post medieval

Small structure marked on 1905 OS map. Probably too small to be a house, more likely to be a small stock pen or trough

Condition: Unknown Management: Management Category: Not evaluated Visited:

PRN 21765 Mynydd Du compartment 7203 Compartment Multiperiod

Area of deciduous woodland known as the Graig. Mixed woodland to the west. The compartment contains part of the Graig settlement PRN 21739

Condition: Unknown Management: Management Category: Visited:

PRN 21766 Graig building XXIV House Post medieval Compartment: 411/1/7203 NGR SO2552616291

Building shown as unroofed by OS 1905. Not shown on 1842 Tithe map at all. Part of the Graig settlement PRN 21739

Condition: Survives as a low ruin c. 1m high Management: See detailed management recommendations in report 1996. Management Category: B Visited: 20/06/96

PRN 21767 Graig building XXV House Post me

Post medieval

Compartment: 411/1/7203 NGR SO2539516333

Building shown as roofed on 1905 OS map, but unoccupied by 1842 Tithe survey. Part of the Graig settlement PRN 21739

Condition: Survives as a low ruin. Walls survive to c 1m high Management: See detailed management recommendations in report 1996. Management Category: B Visited: 20/06/96

30/07/96 - Report 191, CPAT Sites and Monuments Record 7a Church Street, Welshpool, Powys, SY21 7DL Tel: 01938 553670 Fax 01938 552179 Compartment: 411/1/7202 NGR SO2545817160

Compartment: 411/1/7203 NGR SO2508216613

Mynydd Du

PRN 21768 Graig building XXVI Structure

Post medieval

Compartment: 411/1/7203 NGR SO2541516291

Roofed structure shown on 1905 OS map, but not on tithe. Possibly too small to be a house. Part of the Graig settlement PRN 21739. Lies outside FE legal boundary

Condition: Unknown Management: Management Category: Not evaluated Visited:

PRN 21769 Graig building XXVII Structure Post medieval

Compartment: 411/1/7203 NGR SO2533516367

Compartment:

NGR SO2513316513

411/1/7203

Small structure shown on 1842 Tithe map. Probably too small to be a house. Part of the Graig settlement PRN 21739

Condition:

Survives as low ruin c.0.5m high Management: See detailed management recommendations in report 1996. Management Category: B Visited: 20/06/96

PRN 21770 Graig building XXVIII House Post medieval

Building shown as unroofed on 1905 OS map and unoccupied by 1842 tithe survey. Cut into hillside. Part of the Graig settlement PRN 21739

Condition:

Survives as a substantial ruin. Gables survive to c. 3m high Management: See detailed management recommendations in report 1996. Management Category: B Visited: 20/06/96

PRN 21771 Graig building XXIX House Post medieval

Compartment: 411/1/7203 NGR SO2512016598

Shown as unroofed on 1905 OS map and unoccupied by the Tithe survey of 1842. A substantial building. Part of the Graig settlement PRN 21739

Condition: Walls survive to c2m high Management: See detailed management recommendations in report 1996. Management Category: B Visited: 20/06/96

Compartment: 411/1/7203

NGR SO2507516643

NGR SO2510316630

PRN 21772 Graig building XXX House Post medieval

Shown as unoccupied on 1842 tithe survey, and not shown on 1905 OS map. Part of the Graig settlement PRN 21739

Condition:

Survives as a substantial ruin. Walls c2m high on S side Management:

See detailed management recommendations in report 1996. Management Category: B

Visited: 20/06/96

PRN 21773 Graig building XXXI Structure

outbuilding associated with PRN 21772

Post medieval

Small structure marked on 1842 tithe survey but not on 1905 OS map. Possibly too small to be a house, and may be

Condition:

Walls survive to c 1m in undergrowth. Management: See detailed management recommendations in report 1996. Management Category: B Visited: 20/06/96

PRN 21774 Graig Quarry II Quarry

Post medieval

Quarry marked on 1905 OS map. Approached from the west by an embanked trackway. Double limekiln PRN 21775 within quarry. Possibly associated with the Graig settlement PRN 21739

Condition: Overgrown Management: See detailed management recommendations in report 1996. Management Category: B Visited: 20/06/96

PRN 21775 Graig Quarry limekiln Limekiln Post medieval

Limekiln unmarked on 1905 OS map of 1842 tithe map. Lies within quarry PRN 21774. Probable double pot. Possibly associated with Graig settlement PRN 21739

Condition: Partially collapsed on S side and overgrown. Management: See detailed management recommendations in report 1996. Management Category: B Visited: 20/06/96

Compartment: 411/1/7203 NGR SO2515116649

Compartment: 411/1/7203 NGR SO2514616643

Compartment: 411/1/7203

Post medieval

Shown as unroofed on 1905 OS map. Not shown on tithe map.

Condition:

Survives as a substantial ruin. Walls up to 2m high. Management: See detailed management recommendations in report 1996. Management Category: B Visited: 20/06/96

PRN 21777 Graig Building XXXIII House Post medieval

Compartment: 411/1/7203 NGR SO2494116602

Compartment:

NGR SO2499516678

Structure marked on tithe map of 1842, but unoccupied. Only shown as a small enclosure on 1905 OS map. Not clear whether it represents a house.

Condition: Unknown Management: Management Category: Not evaluated Visited:

PRN 21736 Mynydd Du compartment 7204 Compartment Multiperiod

Compartment: 411/1/7204 NGR SO2603016237

Largely an area of deciduous woodland. On the upper slope rough pasture, with improved pasture enclosed in small and irregular fields in the northeast. Contains a large part of the Graig settlement (PRN 21739).

Condition: Unknown Management: Management Category: Visited:

PRN 21737 Graig building I House Post medieval Compartment: 411/1/7204 NGR SO2618516071

A stone built building surviving as a ruin. Shown as roofed on 1905 OS map and 1842 Tithe map. Slots for 1st floor joists visible in wall and chimney block survives. Part of the Graig settlement (PRN 21739)

Condition: Walls survive to c.2.5m Management: See detailed management recommendations in report 1996. Management Category: B Visited: 20/06/96 411/1/7203

Mynydd Du

PRN 21738 Graig building II House

Post medieval

Compartment: 411/1/7204 NGR SO2612416088

Small house, with sunken floors. Shown as unroofed on 1905 OS map, but roofed and occupied on 1842 Tithe map. Part of the Graig settlement (PRN 21739)

Condition: Survives as a ruin Management: See detailed management recommendations in report 1996. Management Category: B Visited: 20/06/96

PRN 21740 Graig building III House

Post medieval

Compartment: 411/1/7204 NGR SO2608916093

Structure shown as roofed on 1905 OS map and occupied by the 1842 Tithe survey. Survives as a substantial ruin. A bread oven with elaborate flue and fireplace survive in the eastern gable wall. Together with PRN 21741 only building to have 'kitchen facilities' in the Graig settlement PRN 21739

Condition:

Walls survive to first floor level. Management: See detailed management recommendations in report 1996. Management Category: B Visited: 20/06/96

PRN 21741 Graig building IV House

Post medieval

411/1/7204 Compartment: NGR SO2607516099

Structure surviving to first floor level. Joist hole for first floor visible. Two ovens in the west wall, and a stone shelf in the northeast corner. Remains of plaster work on ground floor walls. Stops at level of joist holes. With PRN 21740 the only building to have `kitchen facilities' in the Graig settlement (PRN 21739).

Condition:

Walls survive to c.3m high Features such as ovens still visible. Management: See detailed management recommendations in report 1996. Management Category: B Visited: 20/06/96

PRN 21742 Graig building V House

Post medieval

Compartment: 411/1/7204 NGR SO2611716056

Structure shown as unroofed on 1905 OS map and not shown at all on the 1842 Tithe map. A small house, attached to PRN 21743. Part of the Graig settlement (PRN 21739)

Condition: Walls survive as a low ruin. Management: See detailed management recommendations in report 1996. Management Category: B Visited: 20/06/96

Mynydd Du

Clwyd-Powys Archaeological Trust	
PRN 21743 Graig building VI House Post medieval	Compartment: 411/1/7204 NGR SO2610816055
Shown as unroofed on OS 1905 map, and not at all on 1842 Tithe map. Attached settlement PRN 21739	to PRN 21742. Part of the Graig
Condition: Survives as a low ruin with walls to c.0.7m Management: See detailed management recommendations in report 1996. Management Category: B Visited: 20/06/96	
PRN 21744 Graig structure VII House Post medieval	Compartment: 411/1/7204 NGR SO2610416076
Shown on 1905 OS map as unroofed. Not shown at all on 1842 OS map. Part of the	he Graig settlement (PRN 21739).
Condition: Survives in ruins Management: See detailed management recommendations in report 1996. Management Category: B Visited: 20/06/96	
PRN 21745 Graig toilet Toilet Post medieval	Compartment: 411/1/7204 NGR SO2605216115
Small outside toilet. Not shown on 1905 OS or 1842 Tithe maps. Part of the Graig	settlement PRN 21739
Condition: Survives in good condition, still with roof. Toilet seat still in place until recently! Management: See detailed management recommendations in report 1996. Management Category: B Visited: 20/06/96	
PRN 21746 Graig building VIII House Post medieval	Compartment: 411/1/7204 NGR SO2617916036
Building shown as occupied on Tithe map of 1842, but not shown at all on OS 190 PRN 21739	15 map. Part of the Graig settlement
Condition: Unknown Management: Management Category: Not evaluated Visited:	
PRN 21747 Graig building IX House Post medieval	Compartment: 411/1/7204 NGR SO2621815970
Building shown as roofed on 1905 OS map and occupied by the 1842 Tithe survey 21739	Part of the Graig settlement PRN

Condition: Unknown Management: Management Category: Not evaluated Visited: 30/07/96 - Report 191, CPAT Sites and Monuments Record 7a Church Street, Welshpool, Powys, SY21 7DL Tel: 01938 553670 Fax 01938 552179

PRN	21748	Graig	building	Х	
Structure				Post	ĩ

medieval

Compartment: 411/1/7204 NGR SO2625815977

Small structure marked on 1842 tithe survey, but not on 1905 OS map. Probably structure, possibly a toilet associated with PRN 21747. Part of Graig settlement PRN 21739

Condition: Unknown Management: Management Category: Not evaluated Visited:

PRN 21749 Graig building XI Structure Post medieval

Compartment: 411/1/7204 NGR SO2625315867

Structure shown on 1842 tithe map as occupied, but only shown as an enclosure on 1905 OS map. Part the Graig settlement PRN 21739

Condition: Unknown Management: Management Category: Not evaluated Visited:

PRN 21750 Graig building XII House

Site shown as roofed on 1905 OS map and occupied by the 1842 Tithe survey. Part of the Graig settlement PRN 21739

Condition: Unknown Management: Management Category: Not evaluated Visited:

PRN 21751 Graig building XIII Structure Post medieval

Compartment: 411/1/7204 NGR SO2607815948

Small building shown as unroofed on 1905 OS map, but roofed on 1842 Tithe map. May be seperate house or outbuilding associated with PRN 21750. Part of the Graig settlement PRN 21739

Condition: Unknown Management: Management Category: Not evaluated Visited:

PRN 21752 Graig building XIV House Post medieval

Compartment: 411/1/7204 NGR SO2593916080

Still occupied and in good repair. Lies just outside FE boundary. Part of The Graig settlement PRN 21739

Condition: Management: See detailed management recommendations in report 1996. Management Category: B Visited: 20/06/96

30/07/96 - Report 191, CPAT Sites and Monuments Record 7a Church Street, Welshpool, Powys, SY21 7DL Tel: 01938 553670 Fax 01938 552179

Compartment: 411/1/7204 NGR SO2610015937 Post medieval

Mynydd Du

PRN 21753 Graig building XV

House

Post medieval

Compartment: 411/1/7204 NGR SO2591016099

Still used as workshop by current occupant of PRN 21752. Part of The Graig settlement (PRN 21739). Lies outside FE boundary

Condition: In good repair Management: See detailed management recommendations in report 1996. Management Category: B Visited: 20/06/96

PRN 21754 Graig building XVI Building Post medieval Compartment: 411/1/7204 NGR SO2592916179

Series of unroofed structures marked on 1905 OS map, associated with large quarry. One part to the southeast shown as occupied by 1842 tithe survey. Part of The Graig settlement (PRN 21739)

Condition:

Walls survive to c 1m Management: See detailed management recommendations in report 1996. Management Category: B Visited: 20/06/96

PRN 21755 Graig building XVII

House

Post medieval

Compartment: 411/1/7204 NGR SO2580016274

Structure shown on 1905 OS map as unroofed, but not shown at all on 1842 Tithe map. Survives as ruin. Garden area to the southeast with gateway. Part of the Graig settlement PRN 21739

Condition: Walls stand to c.2m high Management: See detailed management recommendations in report 1996. Management Category: B Visited: 20/06/96

PRN 21756 Graig building XVIII

House

Post medieval

Compartment: 411/1/7204 NGR SO2585216306

Shown as unroofed on 1905 OS map, and occupied by 1842 tithe survey. A substantial building. Part of the Graig settlement PRN 21739

Condition:

Substantial ruin with walls surviving to c 3m high Management: See detailed management recommendations in report 1996. Management Category: B Visited: 20/06/96

Mynydd Du

PRN 21757 Graig quarry I Quarry Po

Post medieval

Compartment: 411/1/7204 NGR SO2589916206

Large quarry associated with the Graig settlement PRN 21739, and with buildings PRN 21754. A trackway leads in to the quarry.

Condition: Overgrown, but otherwise intact. Management: Management Category: D Visited: 20/06/96

PRN 21758 Graig Scree structures Structure Post medieval

Compartment: 411/1/7204 NGR SO2570816305

A series of structures, not shown on 1905 or tithe maps. They lie in an area of scree, and include small roofed structures and stones stood on end. Purpose of the structures is unclear. Part of the Graig settlement 21739

Condition:

All survive in good condition. Management: See detailed management recommendations in report 1996. Management Category: B Visited: 20/06/96

PRN 21759 Graig building XIX House Post medieval Compartment: 411/1/7204 NGR SO2572416156

Large house shown as roofed on 1905 OS map, and occupied by 1842 tithe survey. Date stone survives on northwest corner: PE WE 1746. Part of the Graig settlement PRN 21739

Condition:

Walls survive toc 2.5m in places. In other places only to about 1m Management: See detailed management recommendations in report 1996. Management Category: B Visited: 20/06/96

PRN 21760 Graig Building XX Structure Post medieval

Small structure marked on 1842 Tithe map but not on 1905 OS map. Probably an outbuilding associated with PRN 21759. Part of the Graig settlement 21739

Condition: Walls remain to c 1.5m Management: See detailed management recommendations in report 1996. Management Category: B Visited: 20/06/96 Compartment: 411/1/7204 NGR SO2571916168

Mynydd Du

PRN 217 House	61 Graig building XXI Post medieval	Compartment: 411/1/7204 NGR SO2570516200		
Shown as roofe settlement PRN		vey. Survives as a substantial ruin. Part of the Graig		
Management:				
PRN 217 Pigsty	62 Graig conical pigcot Post medieval	Compartment: 411/1/7204 NGR SO2571216193		
	of a conical pig cot. Stone built with conical roof. c. art of the Graig settlement PRN 21739	3m diameter. 1.5m high. Associated with house		
Condition: Intact though overgrown Management: See detailed management recommendations in report 1996. Management Category: B Visited: 20/06/96				
PRN 217 House	63 Graig building XXII Post medieval	Compartment: 411/1/7204 NGR SO2566016199		
Building shown	as roofed by OS 1905 and occupied by 1842 Tithe	survey. Part of the Graig settlement PRN 21739		
Management:				
PRN 217 House	64 Graig building XXIII Post medieval	Compartment: 411/1/7204 NGR SO2555116286		
Shown as unro	ofed by OS 1905 map, but occupied by 1842 tithe s	urvey. Part of the Graig settlement PRN 21739		
Management:				

PRN 21510 Mynydd Du compartment 7301 Compartment

Multiperiod

Compartment: 411/1/7301 NGR SO2928726460

Enclosed improved pasture in small but regular fields to the south and east. Mixed deciduous and conifer woodland to the north and west known as Coed Graig-ddu (PRN 21847) which looks like replanted deciduous woodland.

Condition:	
Unknown	
Management:	
Management Category:	
Visited:	

21511 Mynydd Du compartment 7302 PRN Compartment Multiperiod

Compartment: 411/1/7302 NGR SO2912126492

Mixed deciduous and conifer woodland to the north, part of Coed Graig-ddu (PRN 21847). Conifer woodland to the south known as Graig Ddu Fawr. Both appear to be replanted deciduous woodland. Two areas of woodland seperated by improved pasture associated with Graig-ddu.

Condition: Unknown Management: Management Category: Visited:

PRN 21512 Graig-ddu Post medieval House

Site of house marked on 1905 map.

Condition: Unknown Management: Management Category: Not evaluated Visited:

21513 Graig-ddu structure PRN Structure Post medieval

Small structure marked on 1905 OS map. Too small to be a house so probably a stock pen or trough.

Condition: Unknown Management: Management Category: Not evaluated Visited:

PRN 21841 Tyle Ffardding Wood Managed woodland Unknown

Former managed woodland. Planted with conifers by 1905, but probably ancient or semi-ancient woodland before that.

Condition: Unknown Management: Landscape requires field evaluation. Management Category: A Visited:

30/07/96 - Report 191, CPAT Sites and Monuments Record 7a Church Street, Welshpool, Powys, SY21 7DL Tel: 01938 553670 Fax 01938 552179

Compartment: 411/1/7302 NGR SO2915926578

Compartment: 411/1/7302 NGR SO2906626881

Compartment: 411/1/7303 NGR SO2877925545

PRN 21842 Tyle Ffardding building II House Post medieval

House not shown on 1905 map. Reported by FE.

Condition: Walls and fireplace still standing Management: Management Category: C Visited:

PRN 21848 Tyle Ffardding building I House Post medieval

Small building shown as roofed on 1905 OS map

Condition: Unknown Management: Management Category: Not evaluated Visited:

PRN 21514 Mynydd Du compartment 7303 Compartment Multiperiod Compartment: 411/1/7303 NGR SO2882425587

Conifer woodland known as Tyle-ffardding wood (PRN 21841). Appears to be replanted deciduous woodland. Parish boundary runs along stream which forms FE legal boundary to north.

Comecled Post 16/9/96

Condition: Unknown Management: Management Category: Visited:

PRN 21845 Coed Robin Managed woodland Unknown

Former managed woodland. Planted with conifers by 1905

Condition: Unknown Management: Landscape requires field evaluation. Management Category: A Visited:

PRN 21846 Coed Ty-canol Managed woodland Unknown

Former managed woodland. Replanted with conife

Condition: Unknown Management: Landscape requires field evaluation. Management Category: A Visited: Compartment: 411/1/7303 NGR SO2871325316

Compartment: 411/1/7303 NGR SO2871825894

Compartment: 411/1/7304 NGR SO2875323655

> nt: 411/1/7304 4705

, , ,	
PRN 21842 Tyle Ffardding building I House Post medieval	Compartment: 411/1/7303 NGR SO2871825894
Small building shown as roofed on 1905 OS map	
Condition: Unknown Management: Management Category: Not evaluated Visited:	
PRN 21848 Tyle Ffardding building II House Post medieval	Compartment: 411/1/7303 NGR SO2871325316
House not shown on 1905 map. Reported by FE.	
Condition: Walls and fireplace still standing Management: Management Category: C Visited:	
PRN 21514 Mynydd Du compartment 7303 Compartment Multiperiod	Compartment: 411/1/7303 NGR SO2882425587
Conifer woodland known as Tyle-ffardding wood (PRN 21841). Appears to be repla boundary runs along stream which forms FE legal boundary to north.	nted deciduous woodland. Parish
Condition: Unknown Management: Management Category: Visited:	
PRN 21845 Coed Robin Managed woodland Unknown	Compartment: 411/1/7304 NGR SO2875323655
Former managed woodland. Planted with conifers by 1905	
Condition: Unknown Management: Landscape requires field evaluation. Management Category: A Visited:	
PRN 21846 Coed Ty-canol	Compartment: 411/1/7304
Managed woodland Unknown	NGR SO2840824705
Former managed woodland. Replanted with conifers by 1905	
Condition: Unknown	
Management:	
Landscape requires field evaluation.	
Management Category: A Visited	

Forest Enterprise Archaeological Survey 1996 Clwyd-Powys Archaeological Trust

Visited:

PRN 21515 Compartment	Mynydd Du compartment 7304 Multiperiod	Compartment: 411/1/7304 NGR SO2838024607		
Conifer woodland k	known as Coed Ty-canol (PRN 21846). Appears to be replanted de	eciduous woodland.		
Condition: Unknown Management: Management Categ Visited:	gory:			
PRN 21516 Structure	Coed Ty-canol building Post medieval	Compartment: 411/1/7304 NGR SO2843524432		
Small structure ma	rked on OS 1905 map. Could be a small abandoned house, or a s	stock pen or trough.		
Condition: Unknown Management: Management Categ Visited:	gory: Not evaluated			
PRN 21517 Compartment	Mynydd Du compartment 7305 Multiperiod	Compartment: 411/1/7305 NGR SO2875223583		
Largely coniferous woodland known as Coed Robin (PRN 21845), which appears to be replanted deciduous woodland. Improved pasture at southern end enclosed in small and irregular fields. Area of unenclosed rough grazing at northern end.				
Condition: Unknown Management: Management Cate Visited:	gory:			
PRN 21518 Structure	Rock structure Post medieval	Compartment: 411/1/7305 NGR SO2891823218		
Small structure ma	rked on OS 1905 map. Probably a small stock pen or trough.			
Condition: Unknown Management: Management Cate Visited:	gory: Not evaluated			
PRN 21844 Managed woodland	Coed Tyle d Unknown	Compartment: 411/1/7306 NGR SO2906322873		
Former managed woodland. Replanted with conifers by 1905				
Condition: Unknown Management:				

Landscape requires field evaluation.

Management Category: A

Visited:

PRN Compartm		Mynydd Du compartment 7306 Multiperiod		Compartment: SO2915922764	411/1/7306 	
Largely mixed deciduous and conifer woodland known as Coed Tyle (PRN 21844). Appears to be replanted deciduous woodland. Some rough pasture enclosed in small and irregular fields on edge of compartment.						
Condition: Unknowr Manageme Manageme Visited:	ənt:	gory:				
<i>PRN</i> House	21520	Pen-yr-hoel house Post medieval	NGR	Compartment: SO292152286	411/1/7306 5	
House site	marked	as roofed in 1905.				
Condition: Unknowr Manageme Manageme Visited:	ent:	gory: Not evaluated				
PRN Compartm		Mynydd Du compartment 7307 Multiperiod	NGR	Compartment: SO298022237		
Partly mixed coniferous and deciduous woodland. To the east it forms part of Coed Cwmyoy (PRN 21843) while to the west it is partly in Coed Tyle. To the south was a mixture of wooded rough pasture and improved pasture enclosed in small irregular fields.						
Condition: Unknowr Manageme Manageme Visited:	ənt:	gory:				
PRN Farmstead		Pen-y-ffordd Post medieval	NGR	Compartment: SO295532236	411/1/7307 6	
Farmstead	marked	on 1905 OS map.				
Condition: Unknown Manageme Manageme Visited:	ent:	<i>gory:</i> Not evaluated				
PRN Structure	21523	Pen-y-ffordd structure I Post medieval	NGR	Compartment: SO297712231	411/1/7307 4	
Complex s	tructure	marked on OS 1905 map. Could be an abandoned farmstead or s	tock p	ens.		
Condition: Unknown Manageme Manageme	ent:	<i>gory:</i> Not evaluated				

30/07/96 - Report 191, CPAT Sites and Monuments Record 7a Church Street, Welshpool, Powys, SY21 7DL Tel: 01938 553670 Fax 01938 552179

Forest Enterprise Archaeological Survey 1996 Clwyd-Powys Archaeological Trust

L ٧

Visited:

Forest Enterprise Archaeological Survey 1996	
Clwyd-Powys Archaeological Trust	

PRN	21524	Pen-y-fordd	structure II
Structure			Post medieval

Small structure of unknown type which appears to be roofed on 1905 map.

Condition: Unknown Management: Management Category: Not evaluated Visited:

PRN 21525 Pen-y-ffordd structure III Structure Post medieval

Small structure marked on OS 1905 map. Could be a stock pen or trough.

Condition: Unknown Management: Management Category: Not evaluated Visited:

PRN 21526 Pen-y-ffordd well Well Post medieval

Well marked on 1905 OS map

Condition: Unknown Management: Management Category: Not evaluated Visited:

PRN 21527 Pen-y-ffordd structure IV Structure Post medieval

Structures marked on 1905 OS map. Could be abandoned farmstead or stock pens.

Condition: Unknown Management: Management Category: Not evaluated Visited:

PRN 21843 Coed Cwmyoy Managed woodland Unknown

Former managed woodland. Replanted with conifers by 1905

Condition: Unknown Management: Landscape requires field evaluation. Management Category: A Visited: Compartment: 411/1/7307

Compartment: 411/1/7307 NGR SO3000022181

Compartment: 411/1/7307 NGR SO2998022282

Compartment:

NGR SO2935522394

411/1/7307

Compartment: 411/1/7308 NGR SO3040322310

Mynydd Du

NGR SO2979722248

Forest Enterprise Archaeological Survey 1996 Clwyd-Powys Archaeological Trust	Mynydd Du
PRN 21528 Mynydd Du compartment 7308 Compartment Multiperiod	Compartment: 411/1/7308 NGR SO3045422297
Mixed coniferous and deciduous woodland known as Coed Cwmyoy (PRN 21843). I woodland.	Probably replanted deciduous
Condition: Unknown Management: Management Category: Visited:	
PRN 21529 Coed Cwmyoy well Well Post medieval	Compartment: 411/1/7308 NGR SO3034422244
Well marked on 1905 OS map.	
Condition: Unknown Management: Management Category: Not evaluated Visited:	
PRN 21530 Coed Cwmyoy well II Well Post medieval	Compartment: 411/1/7308 NGR SO3039022209
Well marked on 1905 OS map	
Condition: Unknown Management: Management Category: Not evaluated Visited:	
PRN 21840 Mynydd Du field systems Landscape Multiperiod	Compartment: Multiple NGR SO2563326555
Extensive field systems in the Grwyne Fawr valley divided by embanked trackways. medieval. Much of it had been abandoned by 1905 as there is a great deal of secon on the west facing slopes.	
Condition: Variable. Large areas planted with forestry. Survives in good condition where first threat from clear felling and replanting. Management: Landscape requires field evaluation.	planting has not been felled. Under

Multiple

Compartment:

NGR S02910026761

Landscape requires field evaluation. Management Category: A Visited:

PRN 21847 Coed Craig Ddu Managed Woodland Unknown

Former managed woodland. Mixed woodland in 1905, but probably replanted ancient.

Condition: Unknown Management: Landscape requires field evaluation. Management Category: A Visited: 30/07/96 - Report 191, CPAT Sites and Monuments Record 7a Church Street, Welshpool, Powys, SY21 7DL Tel: 01938 553670 Fax 01938 552179